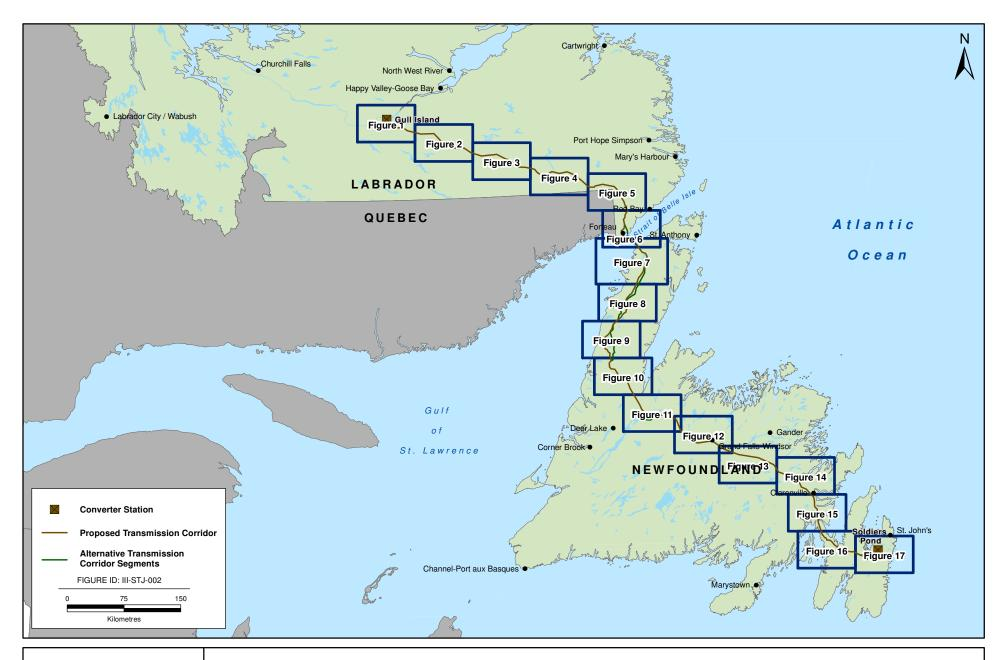
## **APPENDIX A**

Map Atlas: Labrador-Island Transmission Link Existing Access





**APPENDIX A - INDEX MAP** 

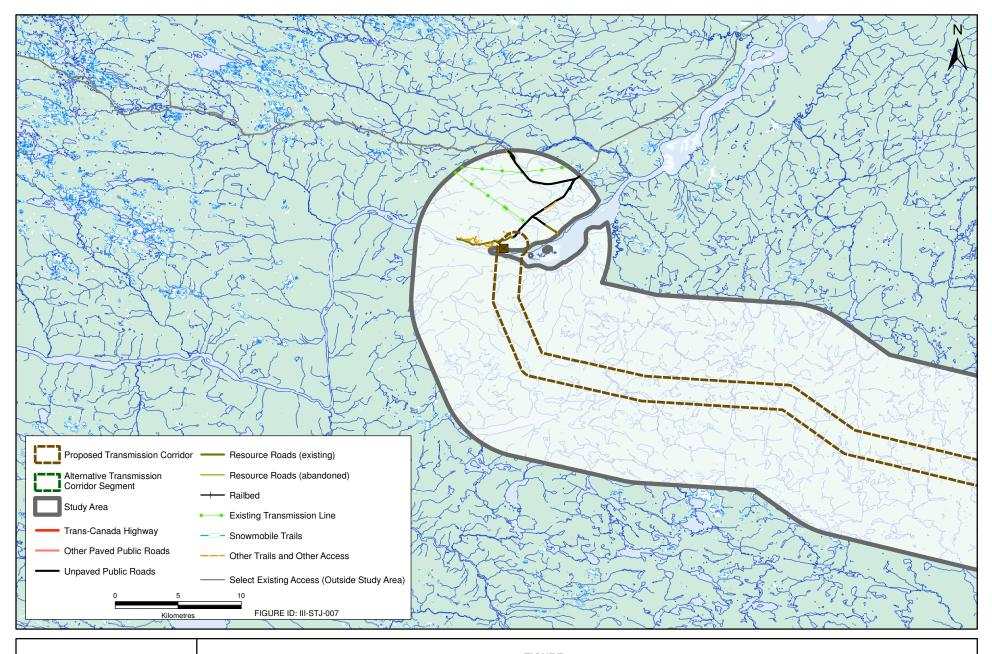




FIGURE 1 of 17

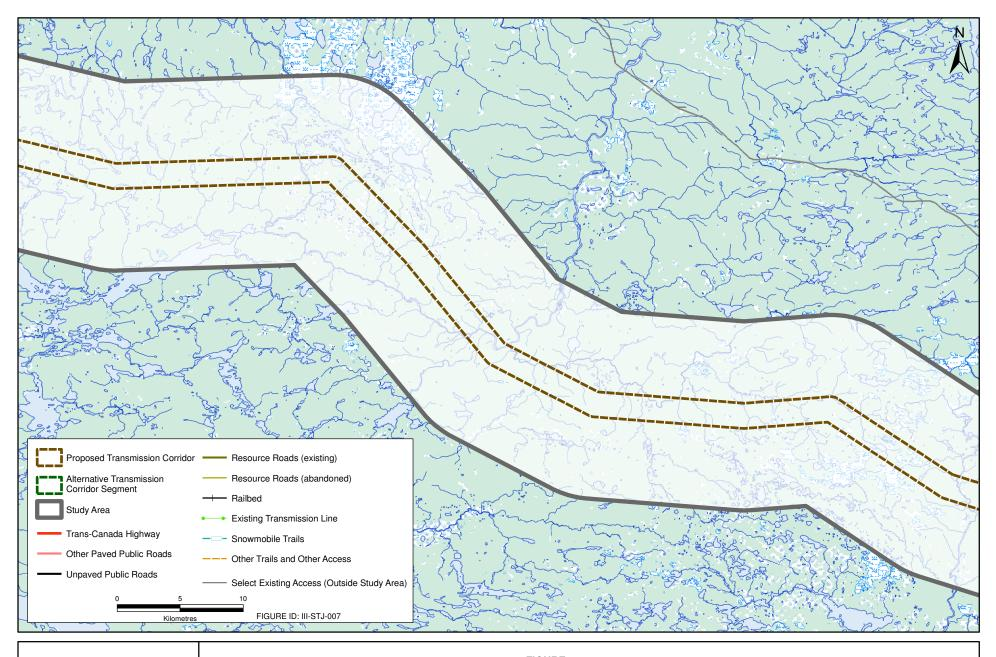




FIGURE 2 of 17

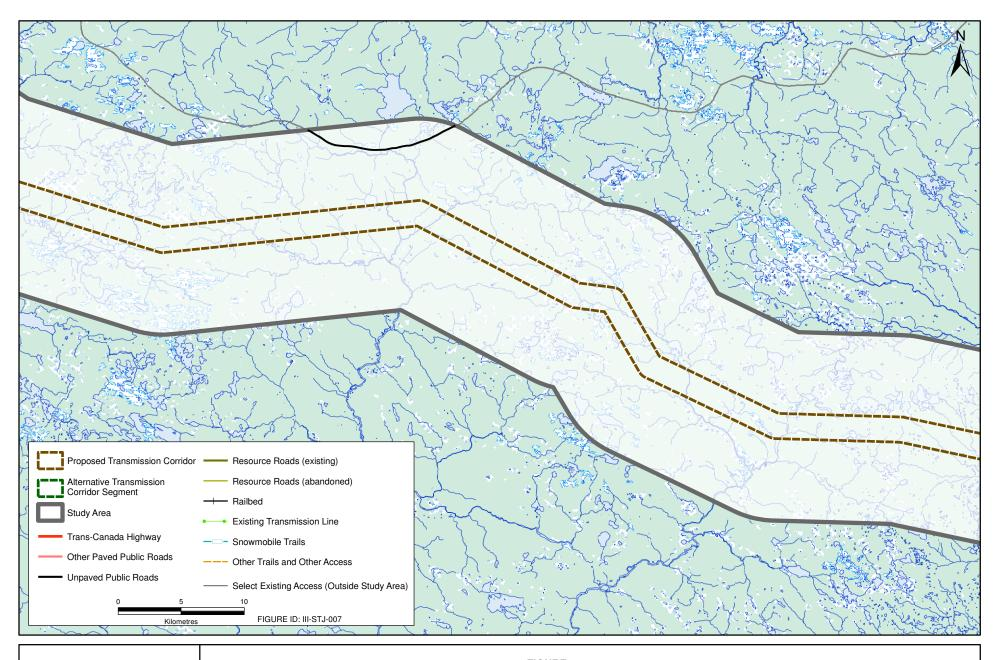




FIGURE 3 of 17

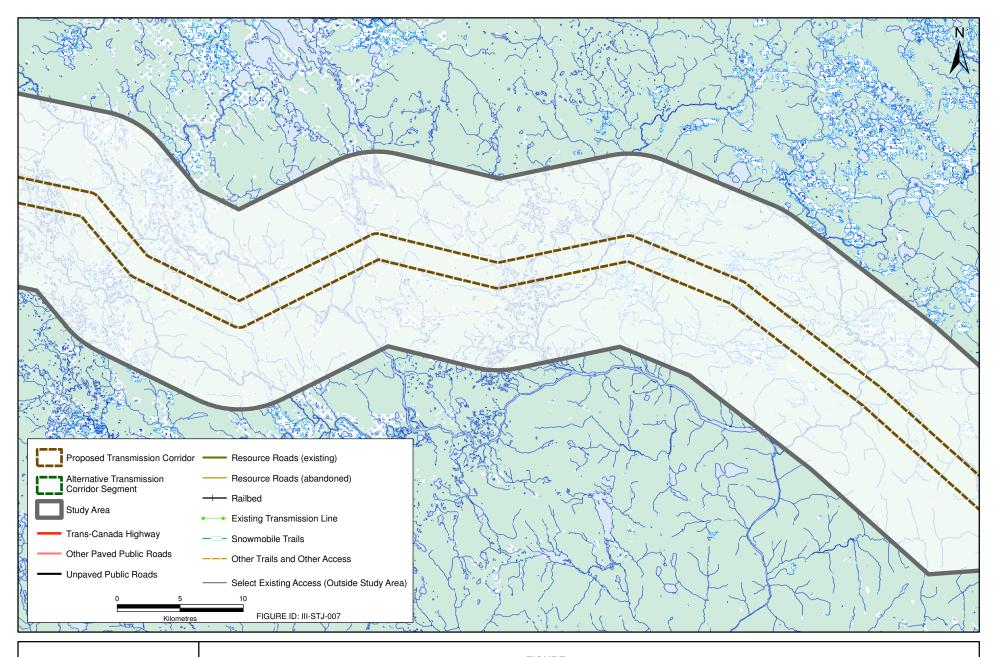




FIGURE 4 of 17

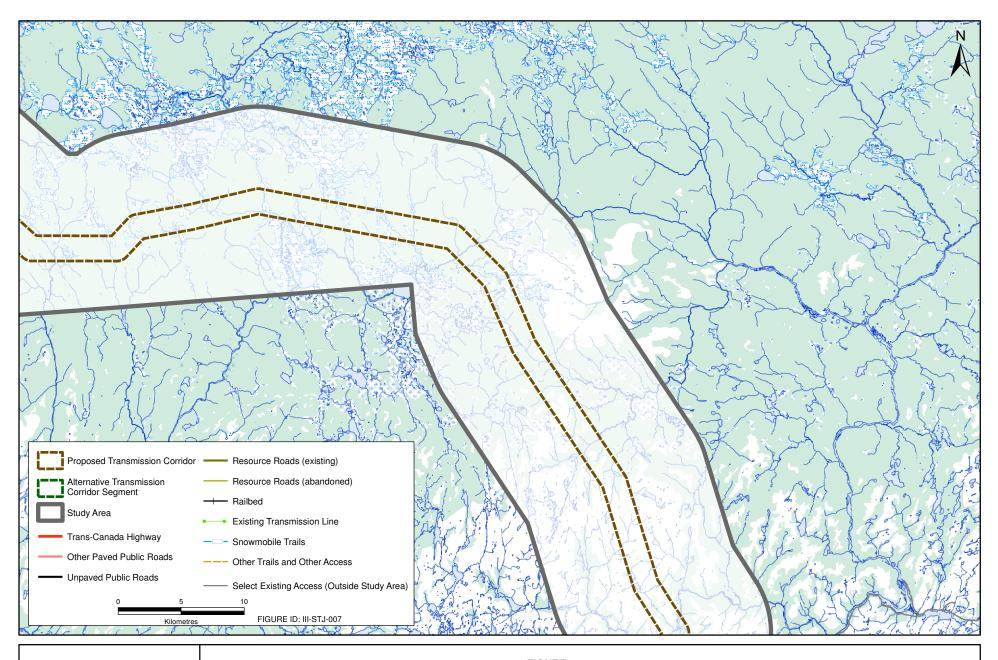




FIGURE 5 of 17

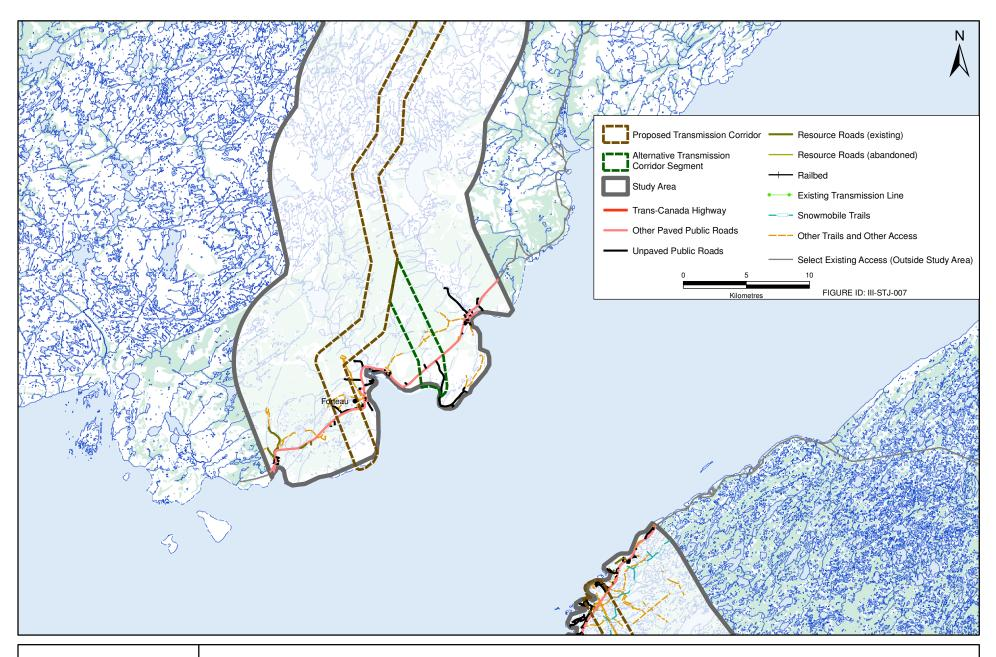




FIGURE 6 of 17

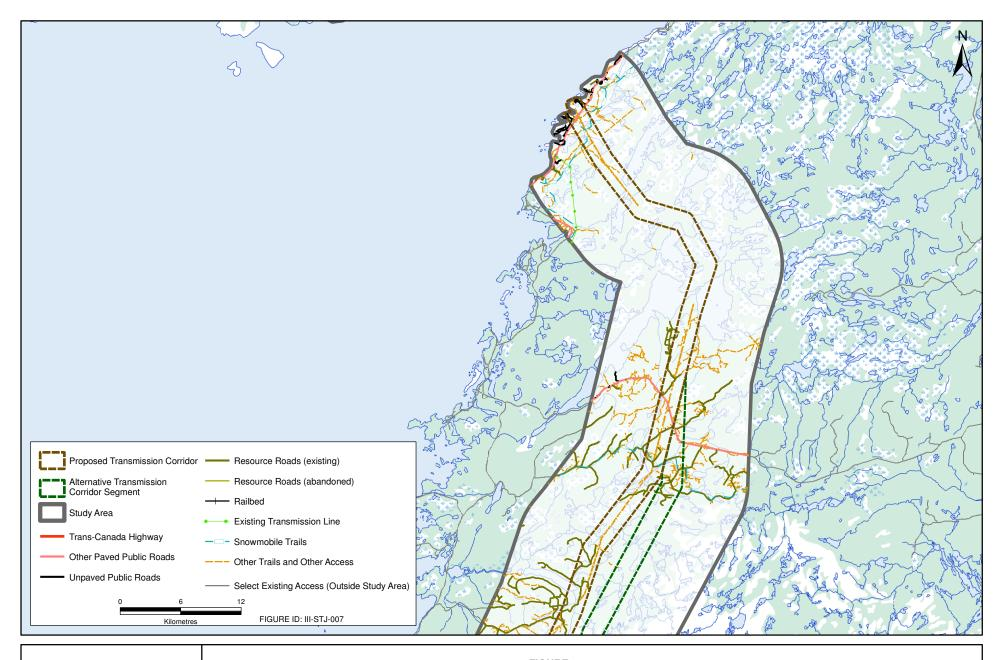
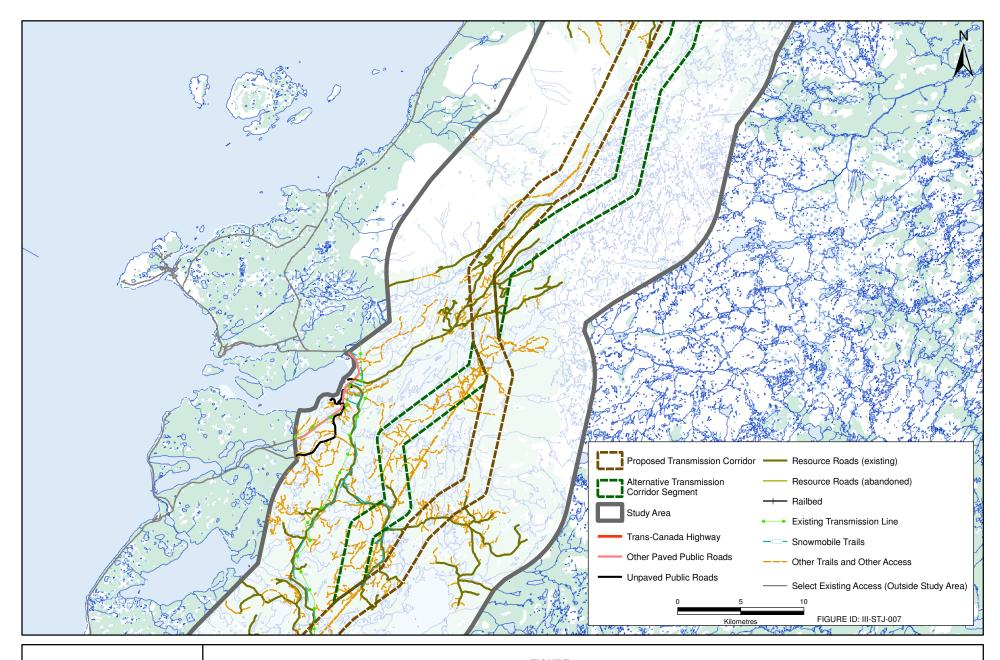




FIGURE 7 of 17





## FIGURE 8 of 17

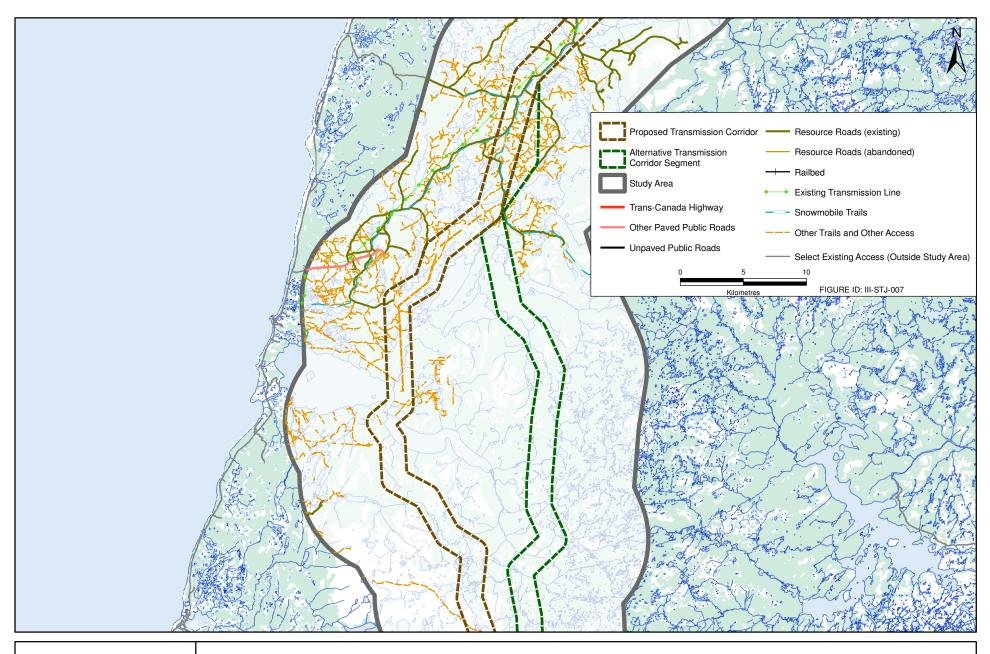




FIGURE 9 of 17

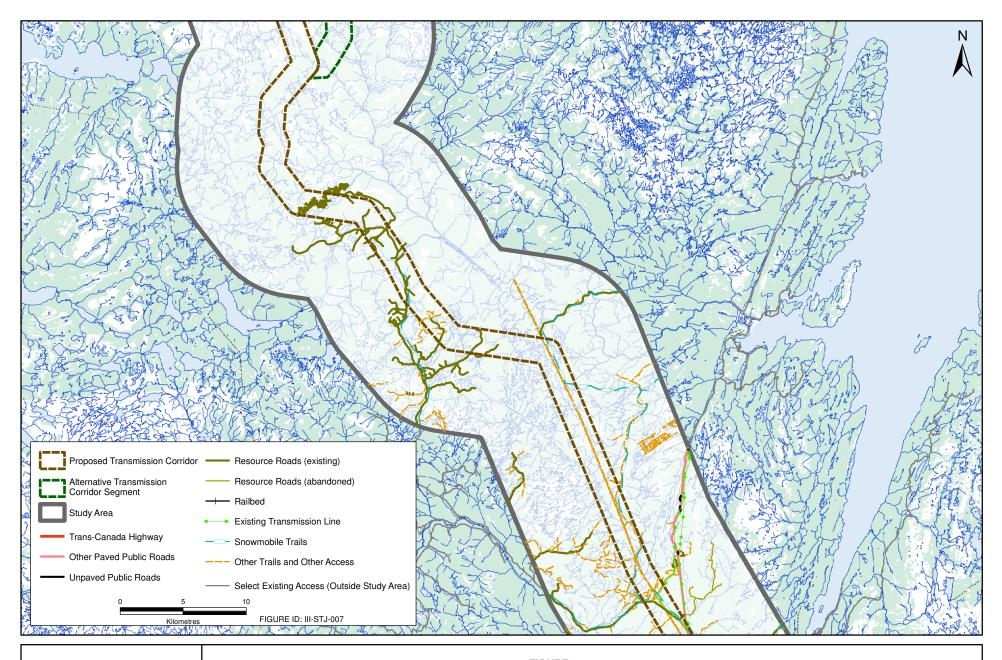




FIGURE 10 of 17

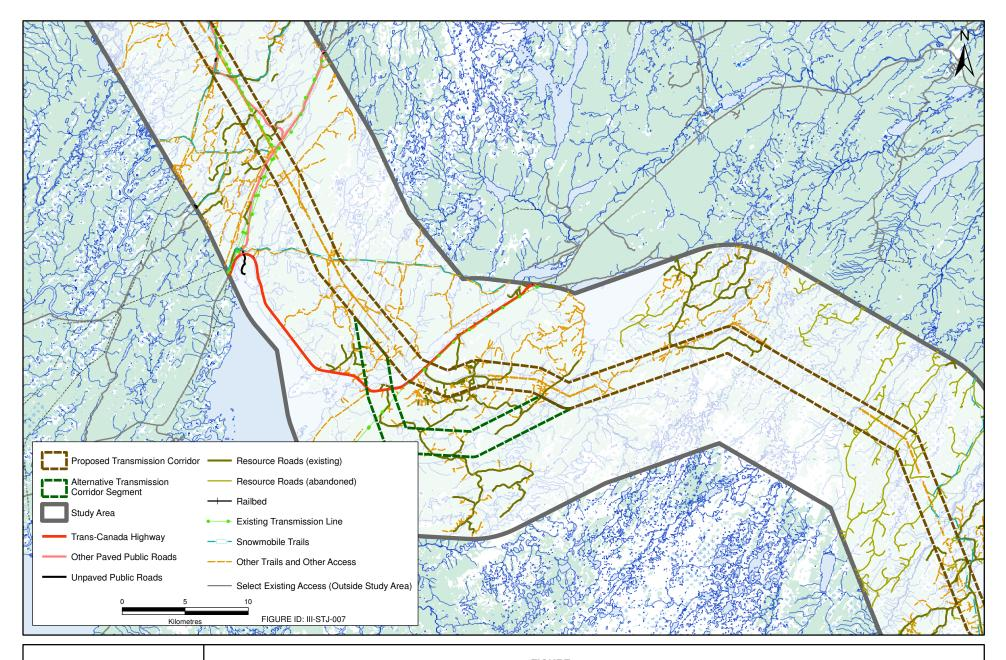




FIGURE 11 of 17

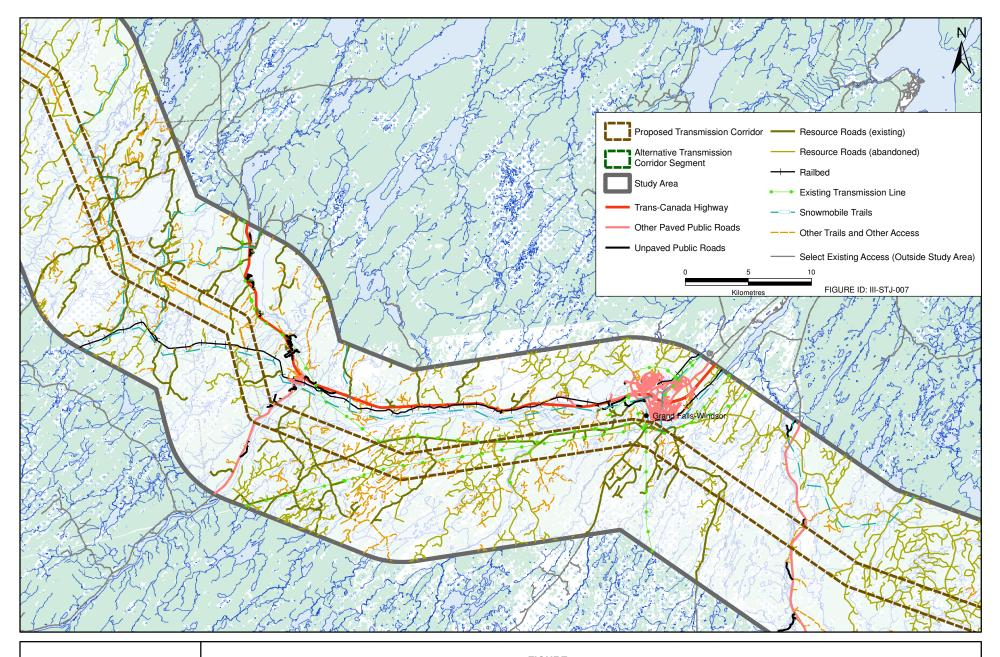




FIGURE 12 of 17

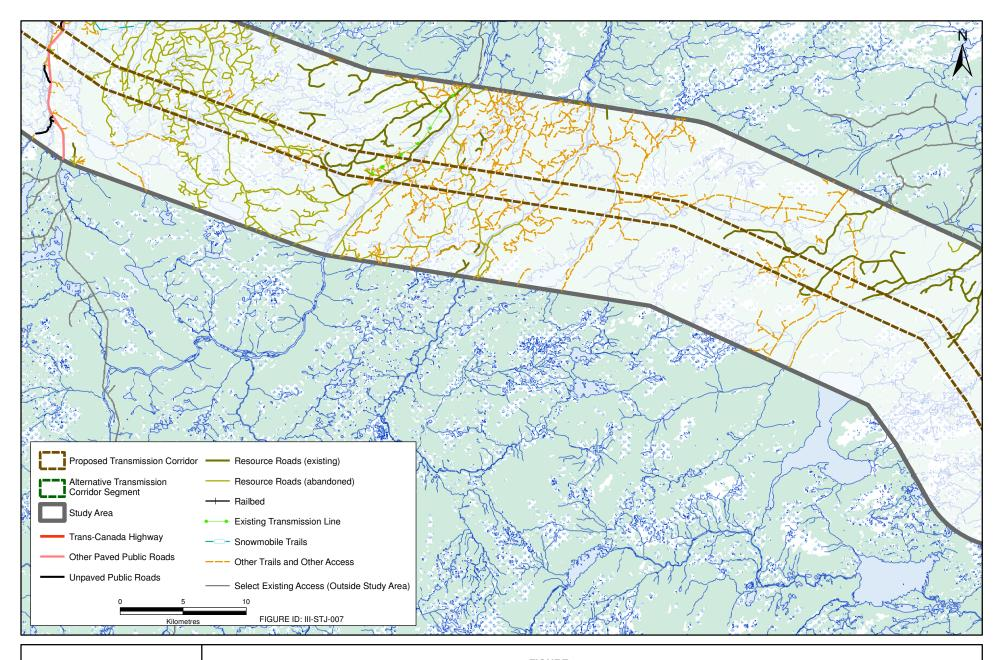




FIGURE 13 of 17

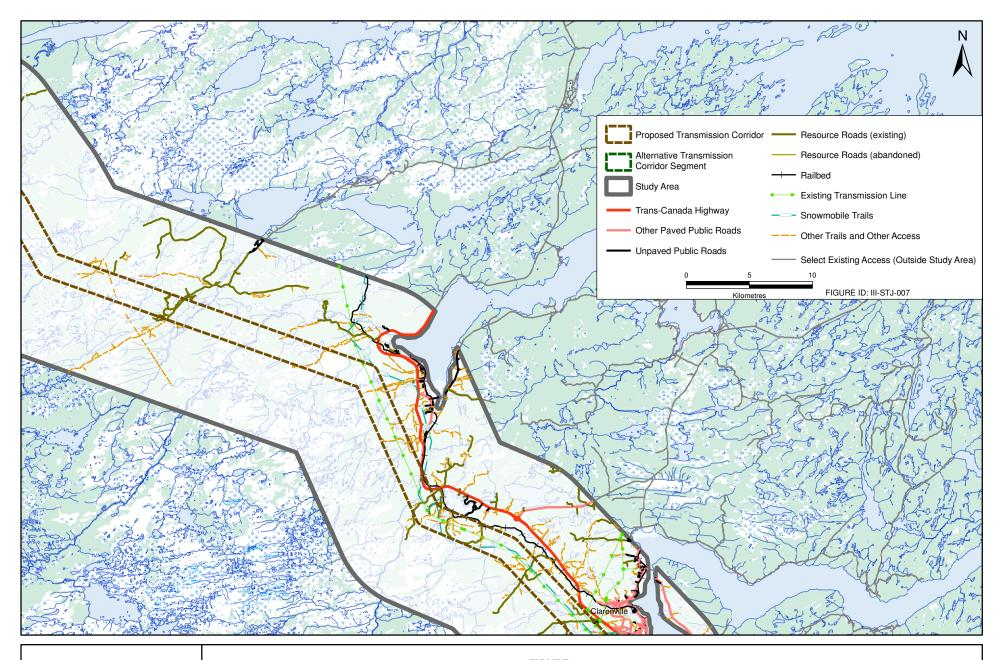




FIGURE 14 of 17

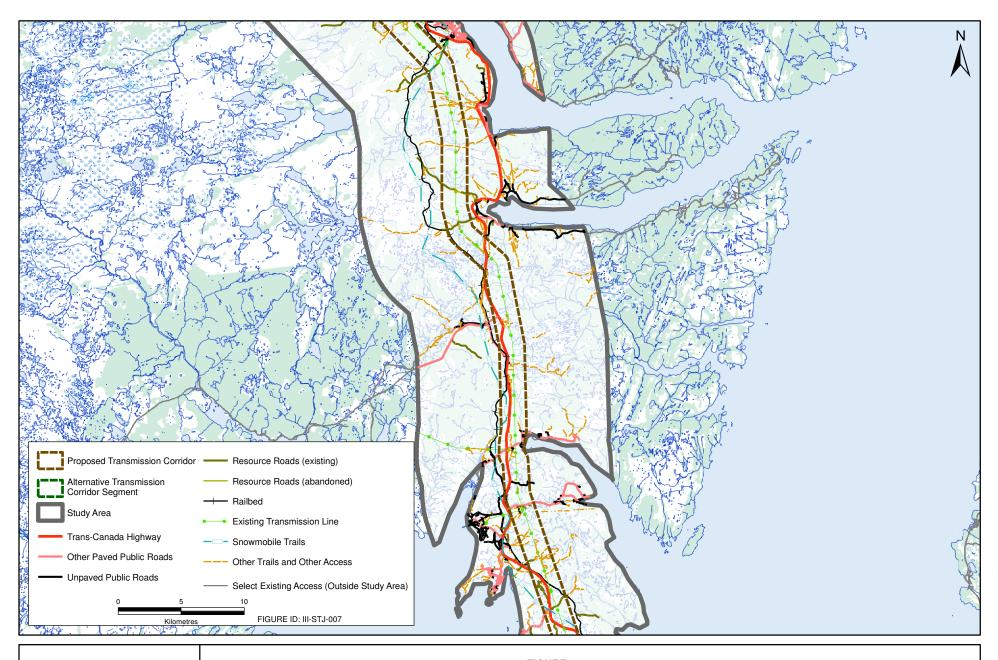




FIGURE 15 of 17

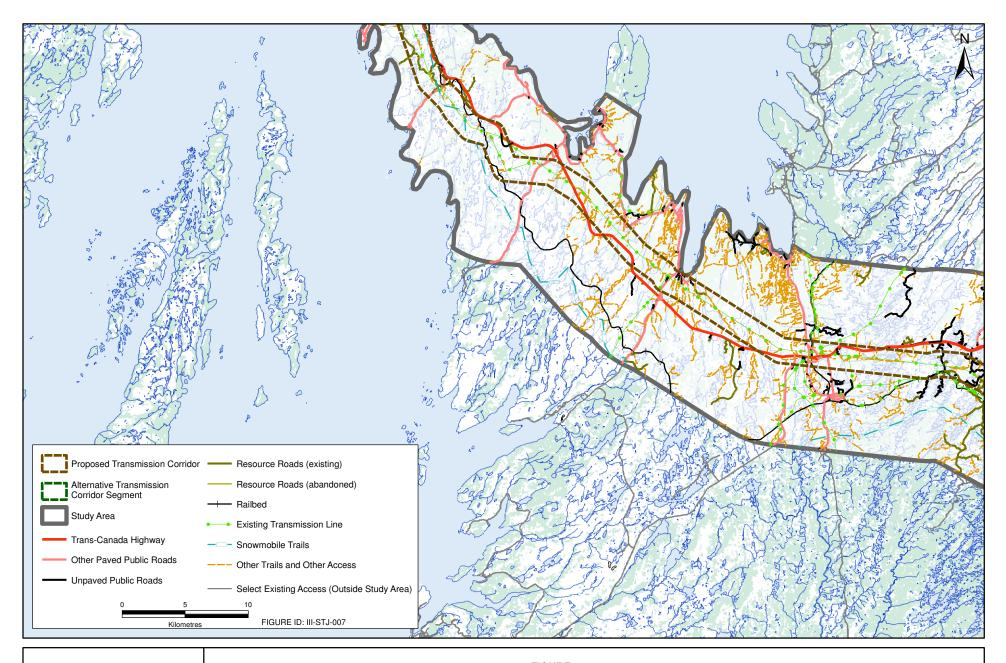




FIGURE 16 of 17

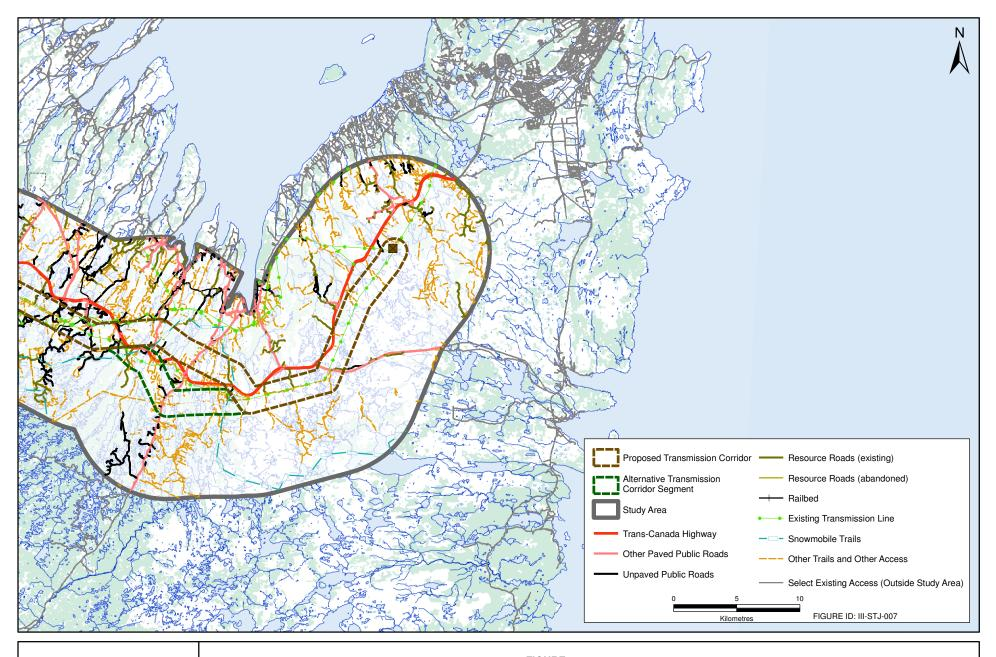




FIGURE 17 of 17