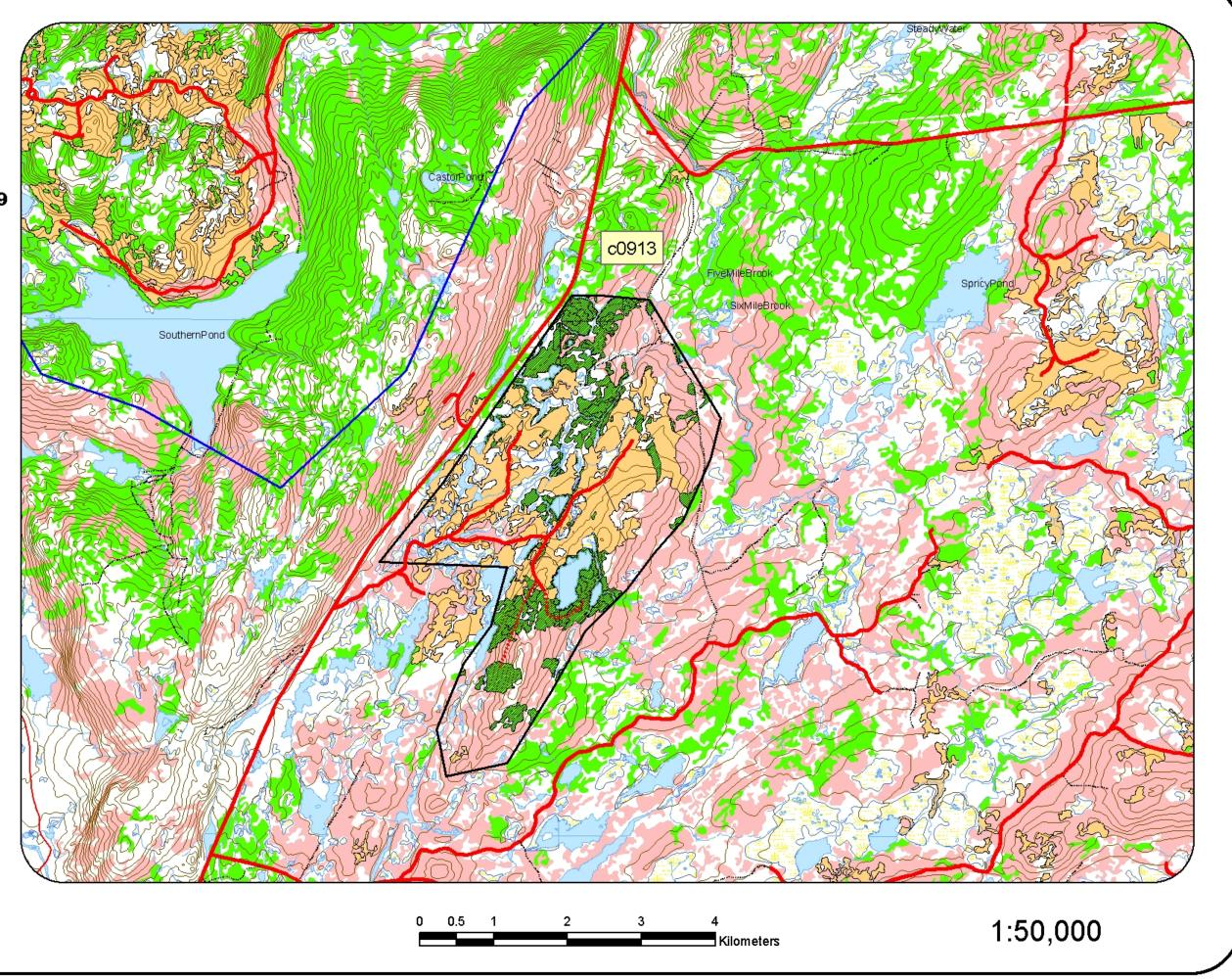


Legend Proposed Roads Proposed Harvest Area Roads Trails Contours Streams Wetlands Waterbodies Recent Cuts Commercial Mature Immature Protected Water Supply

c0913-6 Mile



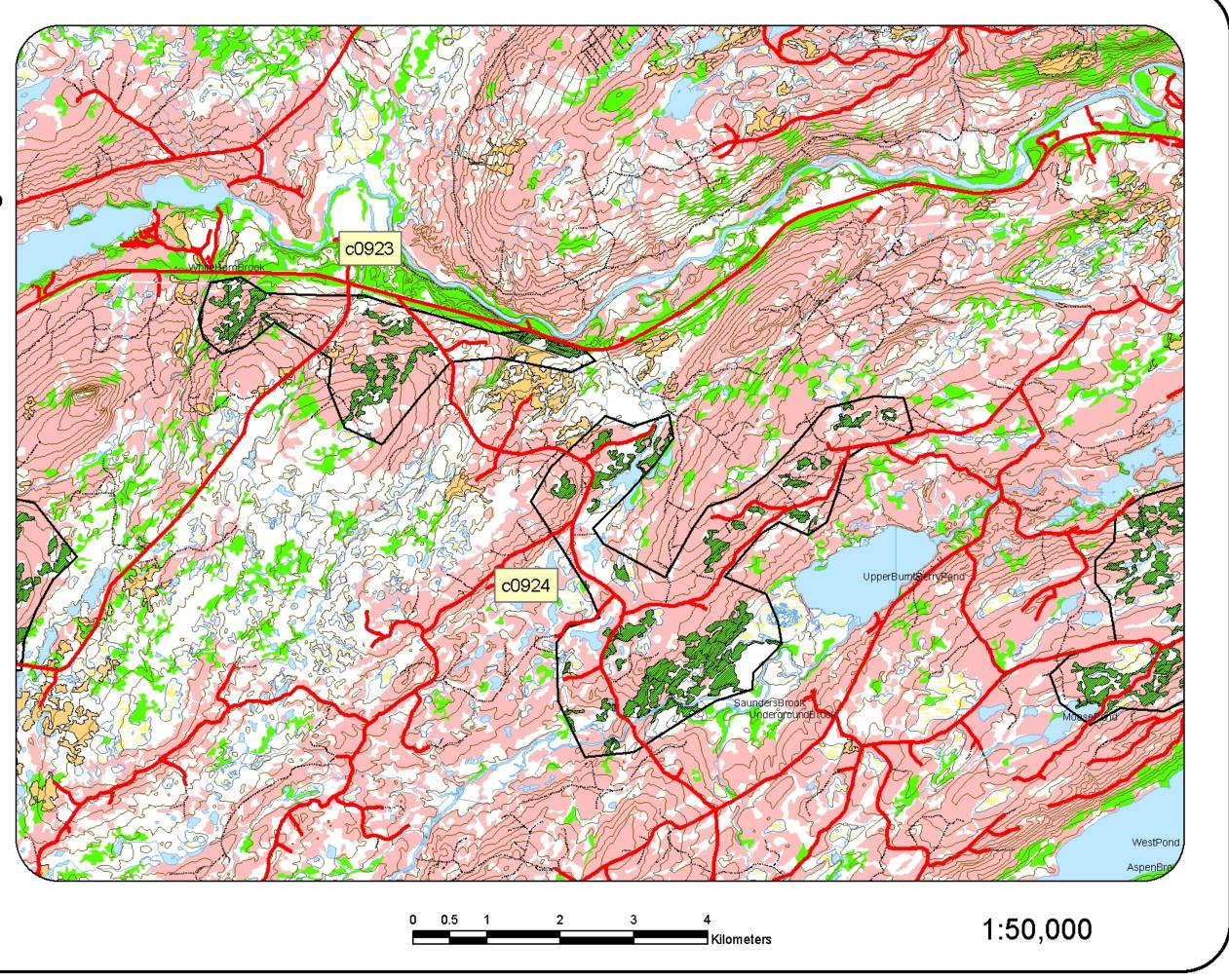






c0923-17 Mile Grade c0924-Upper Burnt Berry



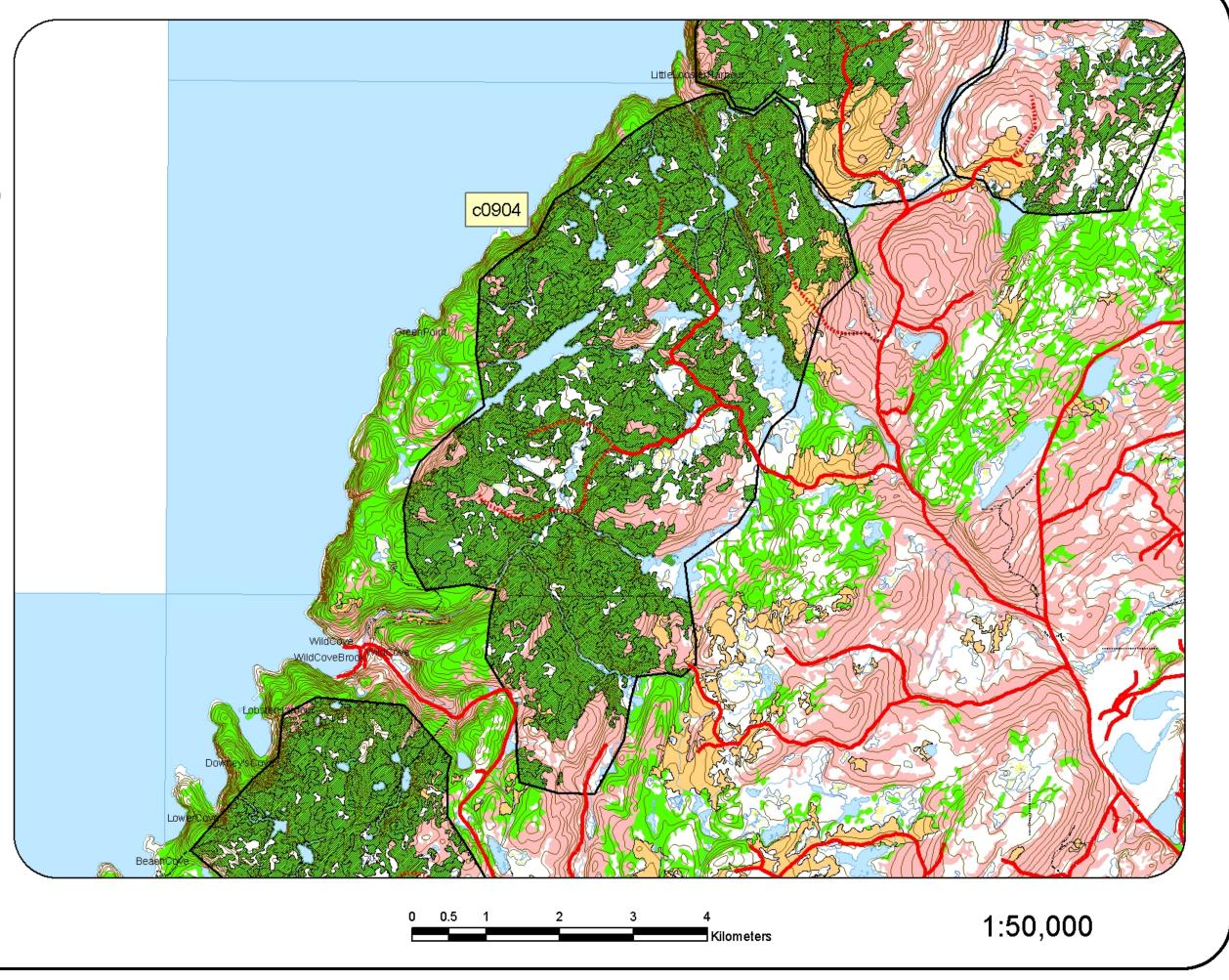






c0904-28 Ridge South



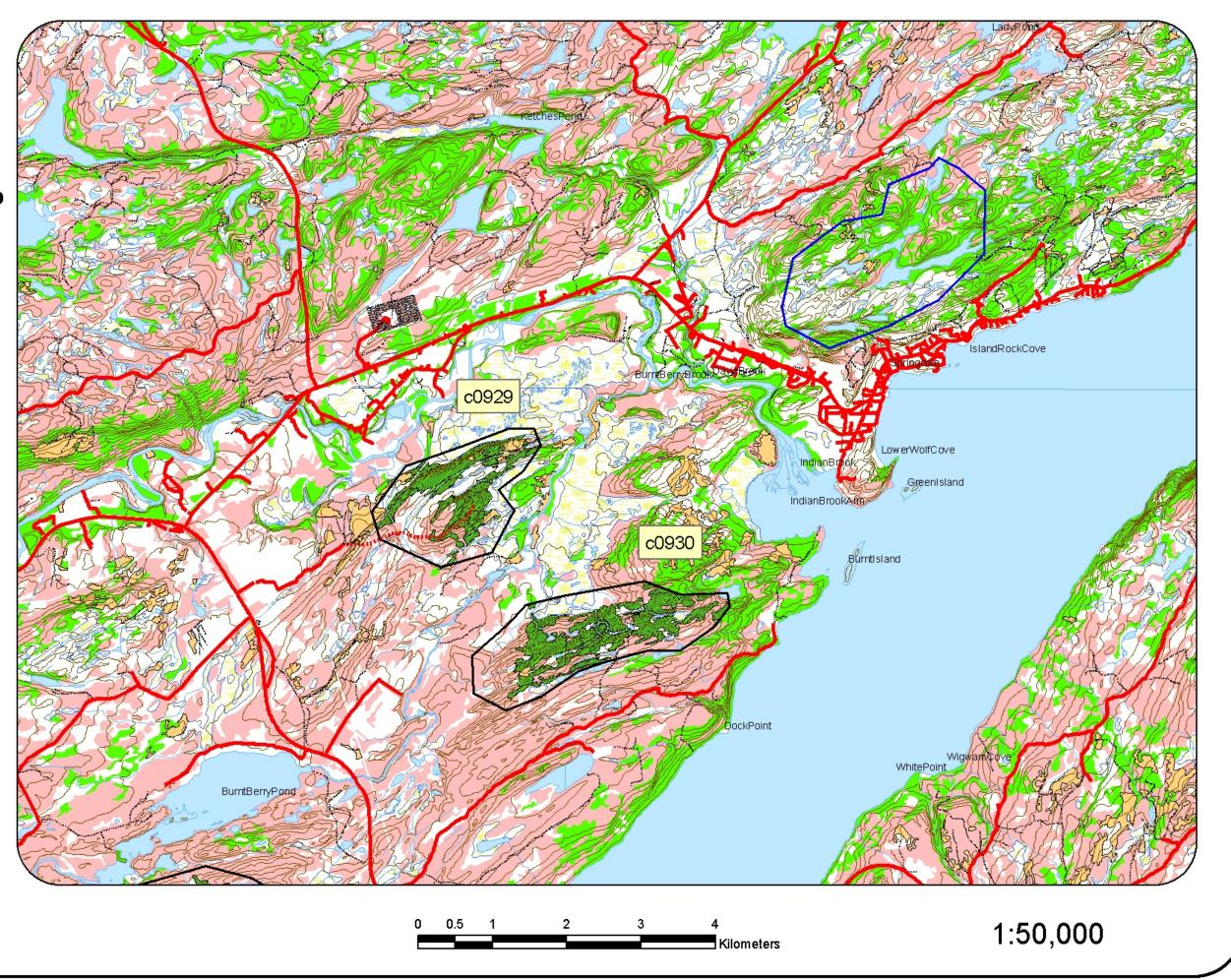




Legend Proposed Roads Proposed Harvest Area Roads Trails Contours Streams Wetlands Waterbodies Recent Cuts Commercial Mature Immature Protected Water Supply

c0929-Airstrip Block c0930-Hamilton's Pond







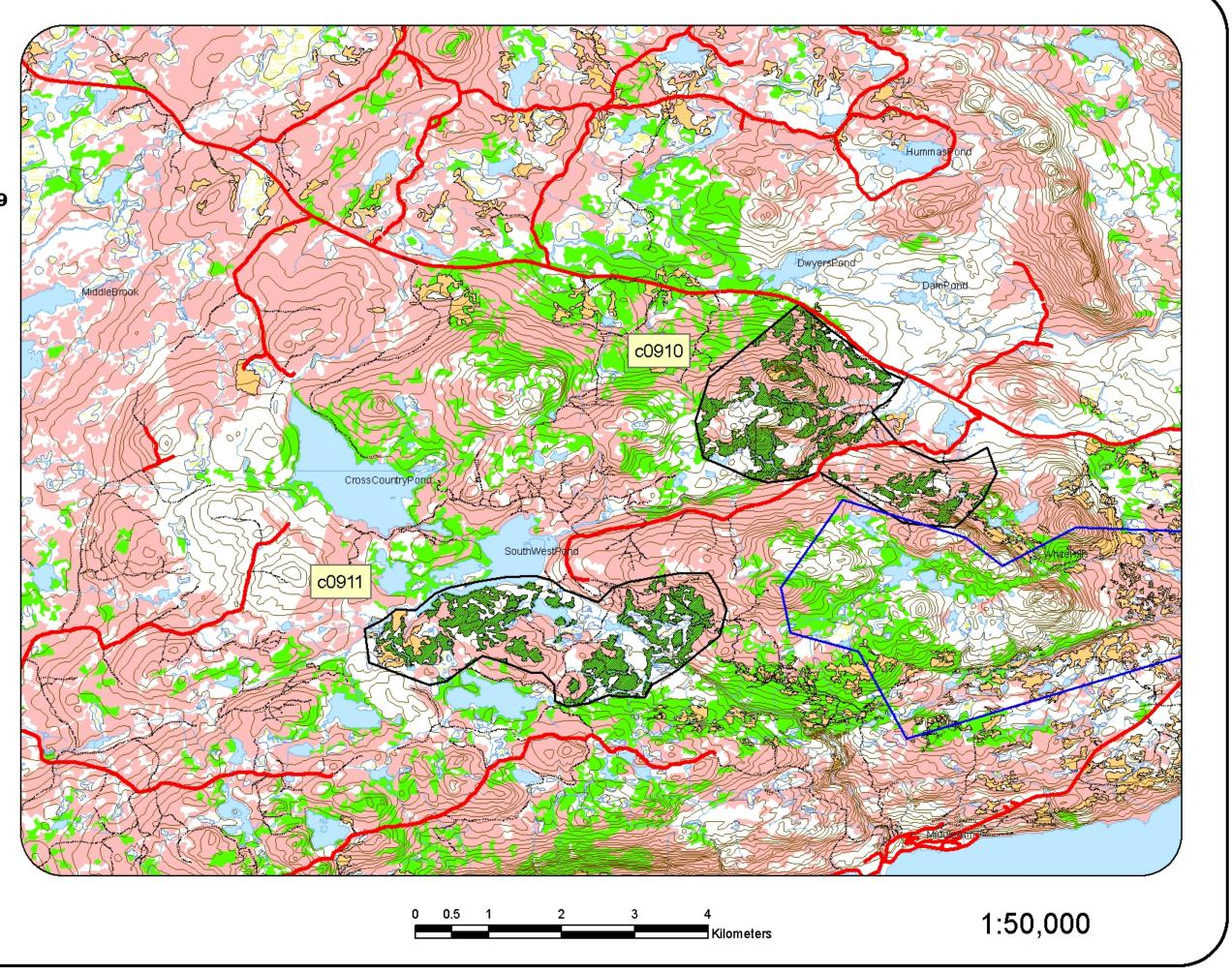
Legend Proposed Roads Proposed Harvest Area Roads Trails Contours Streams Wetlands Waterbodies Recent Cuts Commercial Mature

c0910-Bear Pond North c0911-Bear Pond South

Protected Water Supply

Immature



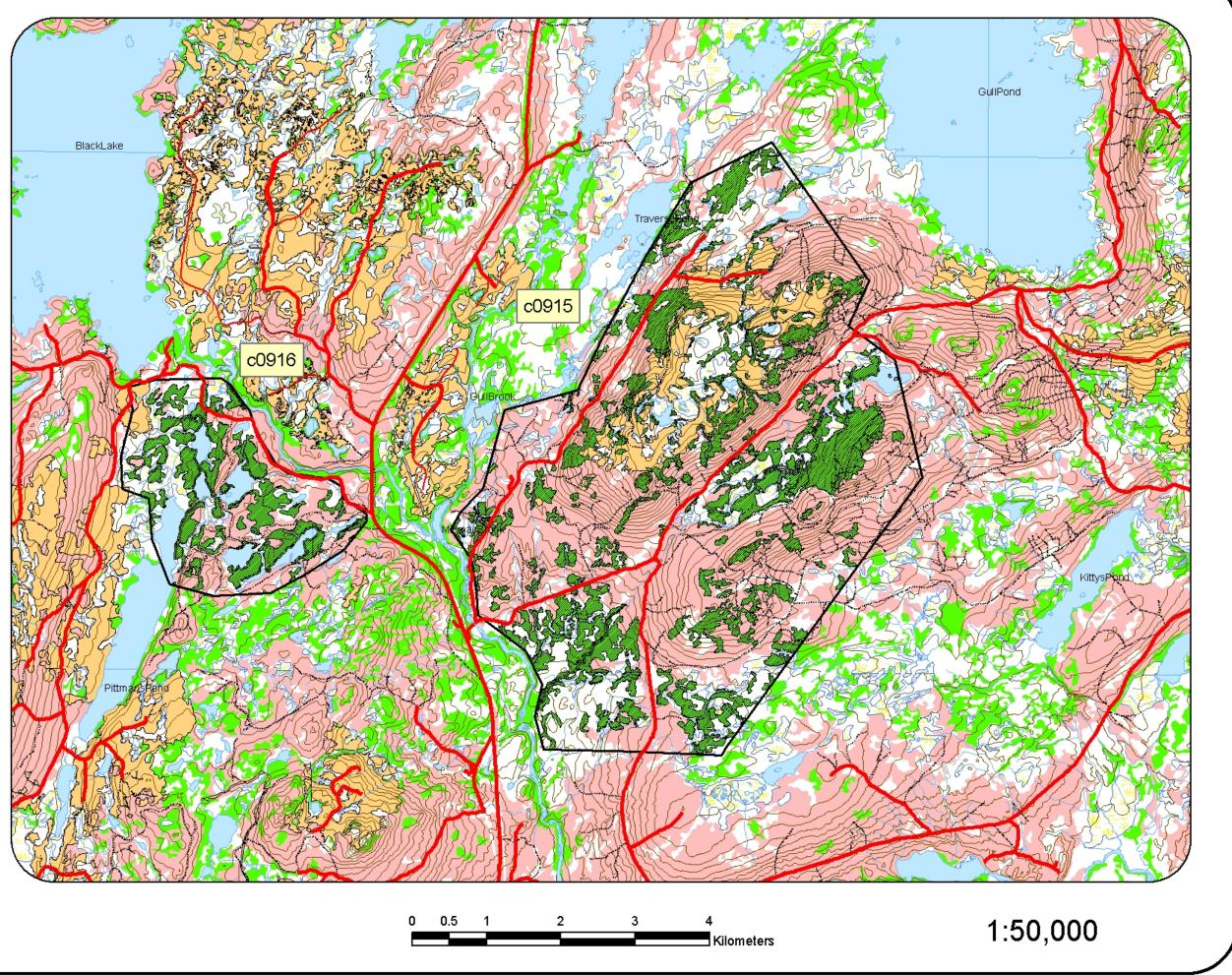






c0915-Black Brook c0916-Pittman's Pond



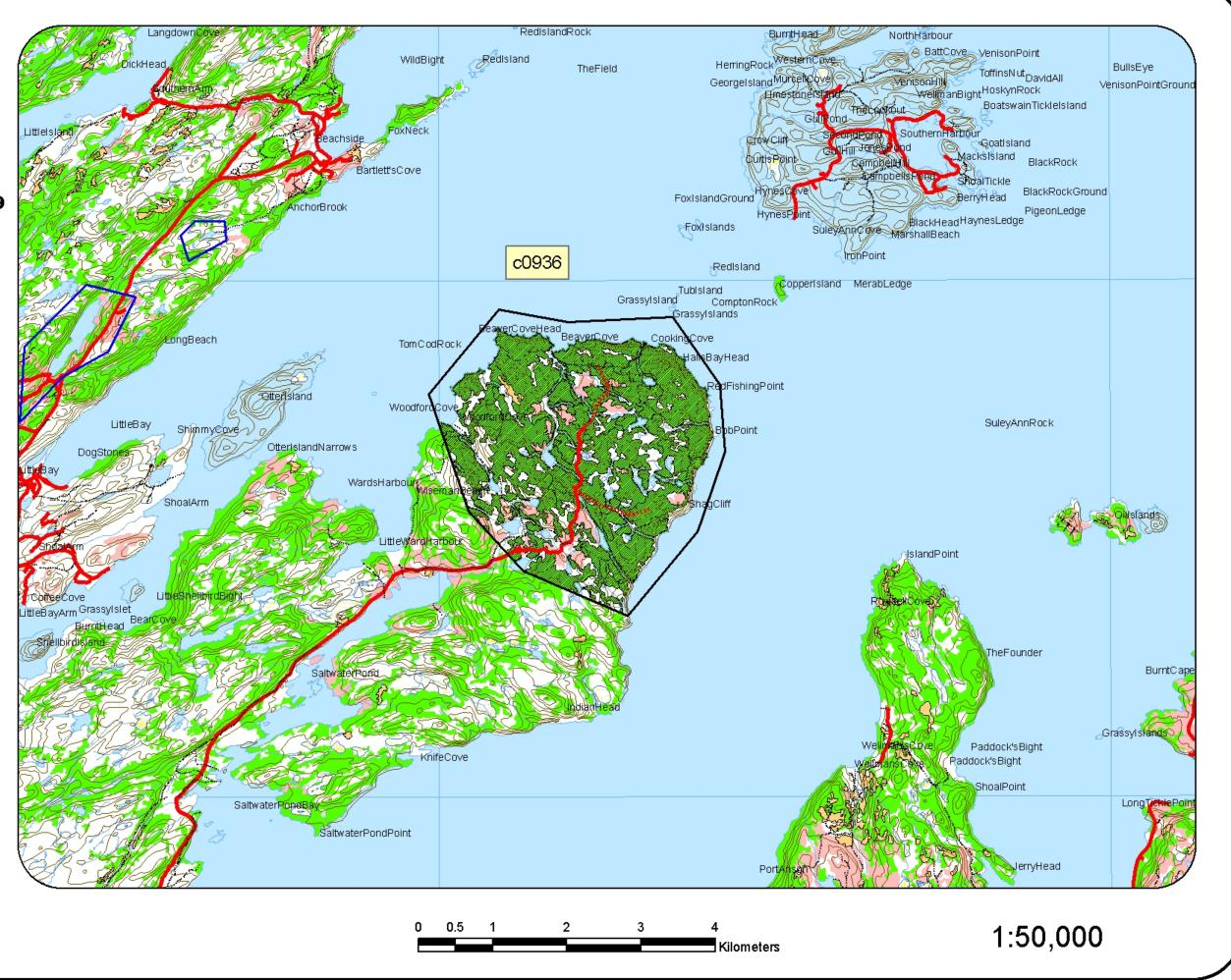






c0936-Bob's Head







Legend Proposed Roads Proposed Harvest Area Roads Trails Contours Streams Wetlands Waterbodies Recent Cuts Commercial

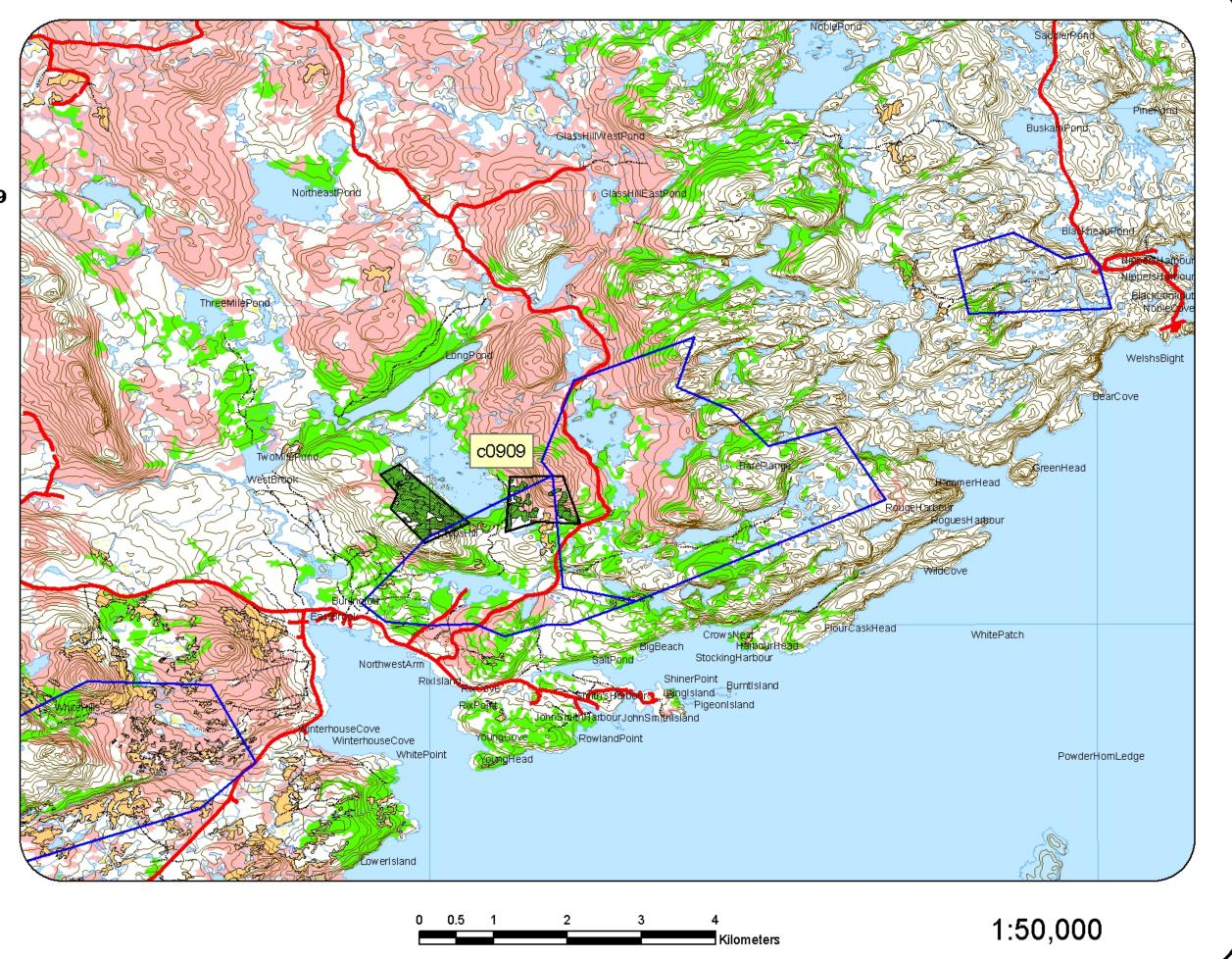
c0909-Burlington

Protected Water Supply

Mature

Immature





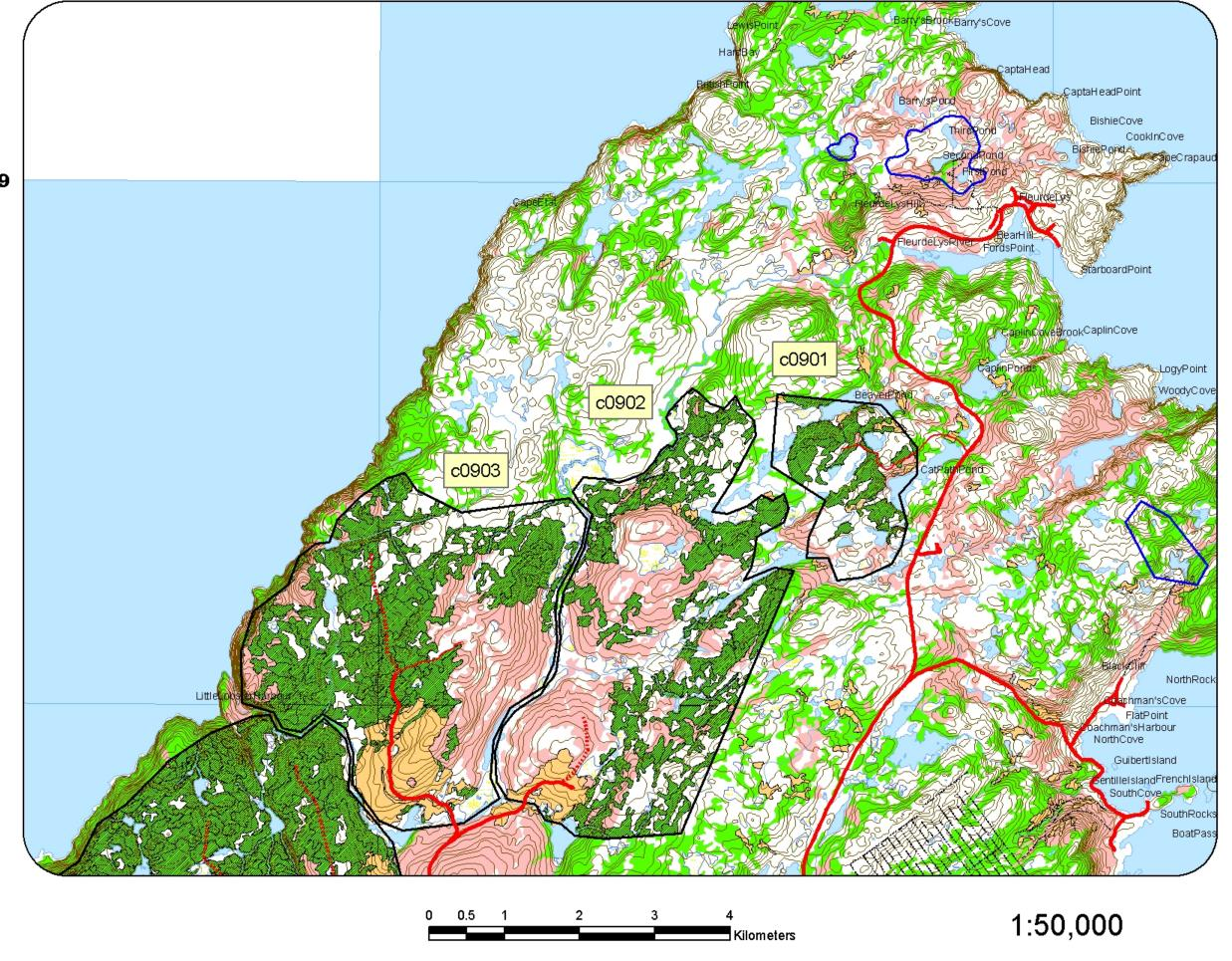


Legend Proposed Roads Proposed Harvest Area Roads Trails Contours Streams Wetlands Waterbodies Recent Cuts Commercial Mature Immature

c0901-Catpath c0902-28 Ridge East c0903-28 Ridge North

Protected Water Supply



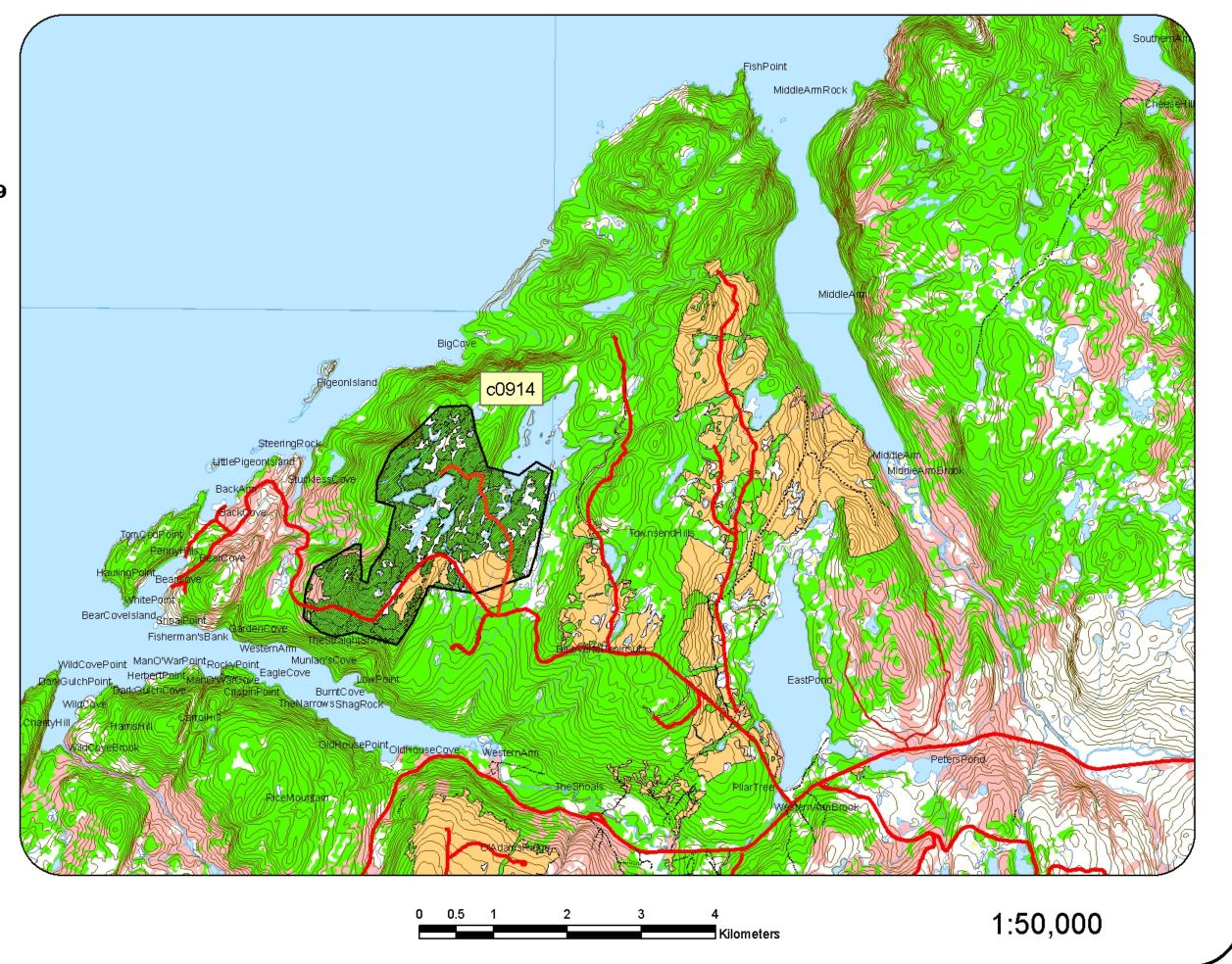




Legend Proposed Roads Proposed Harvest Area Roads Trails Contours Streams Wetlands Waterbodies Recent Cuts Commercial Mature Immature

c0914-East Pond



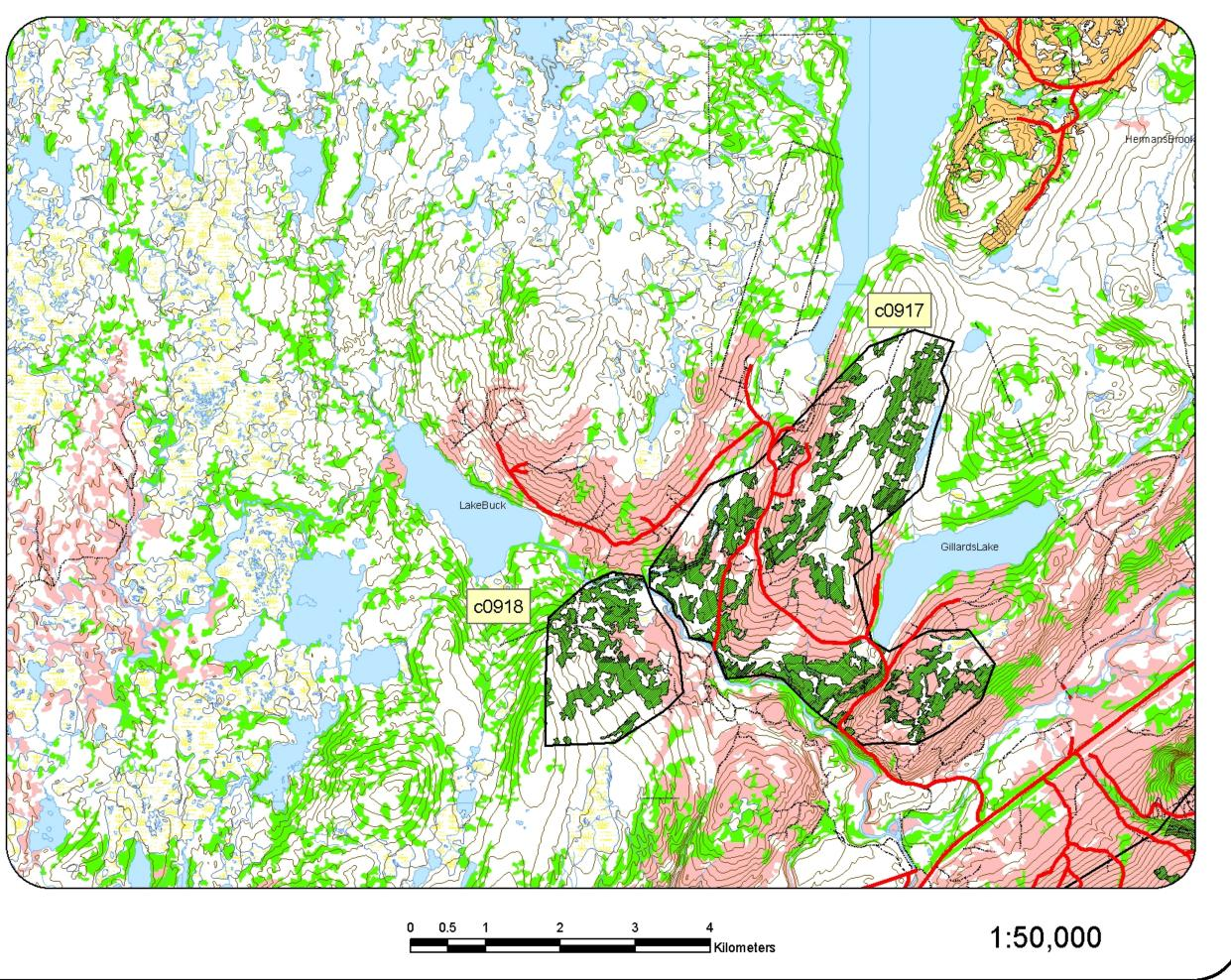






c0917-Gillard's Lake c0918-Buck Lake



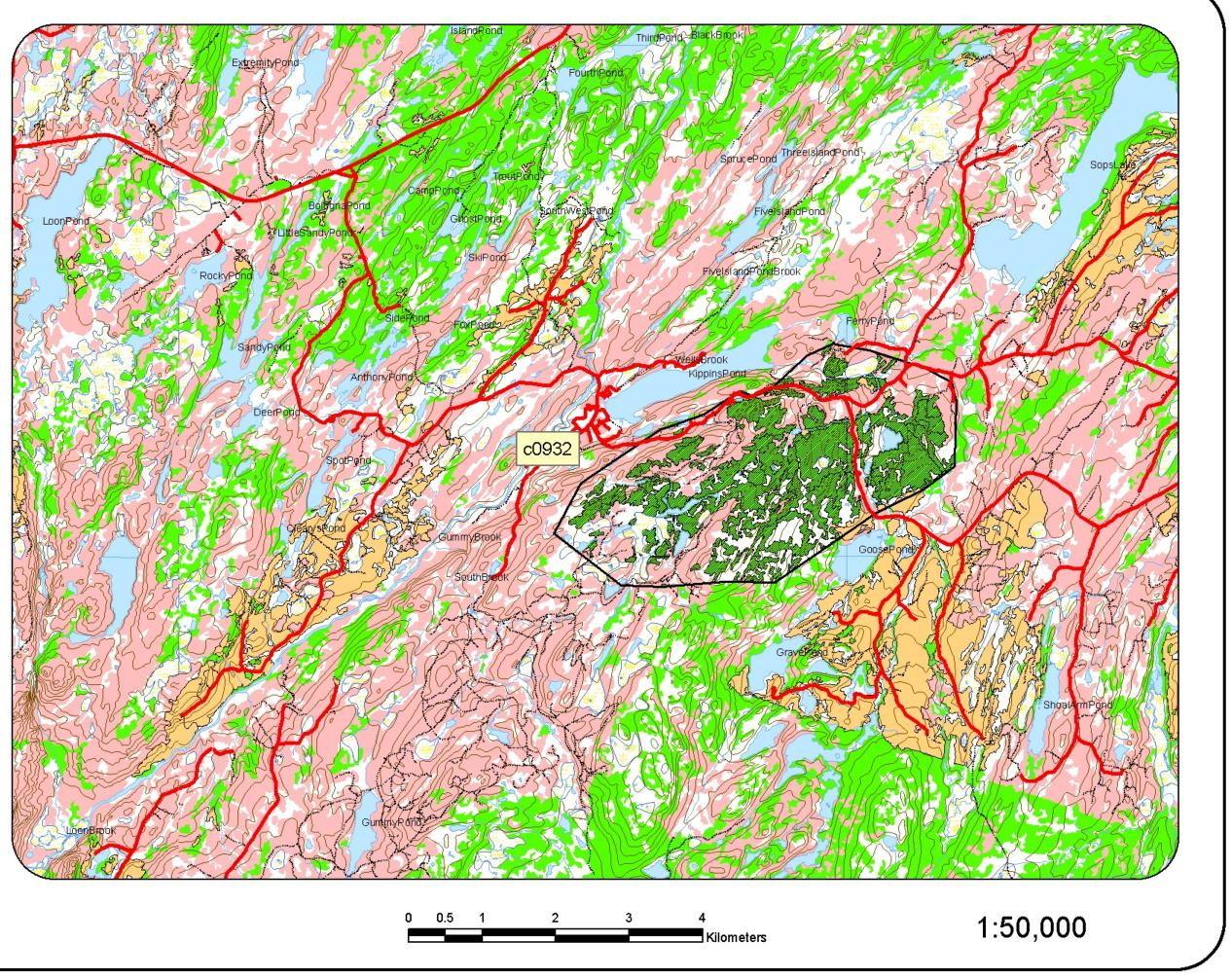






c0932-Goose Pond



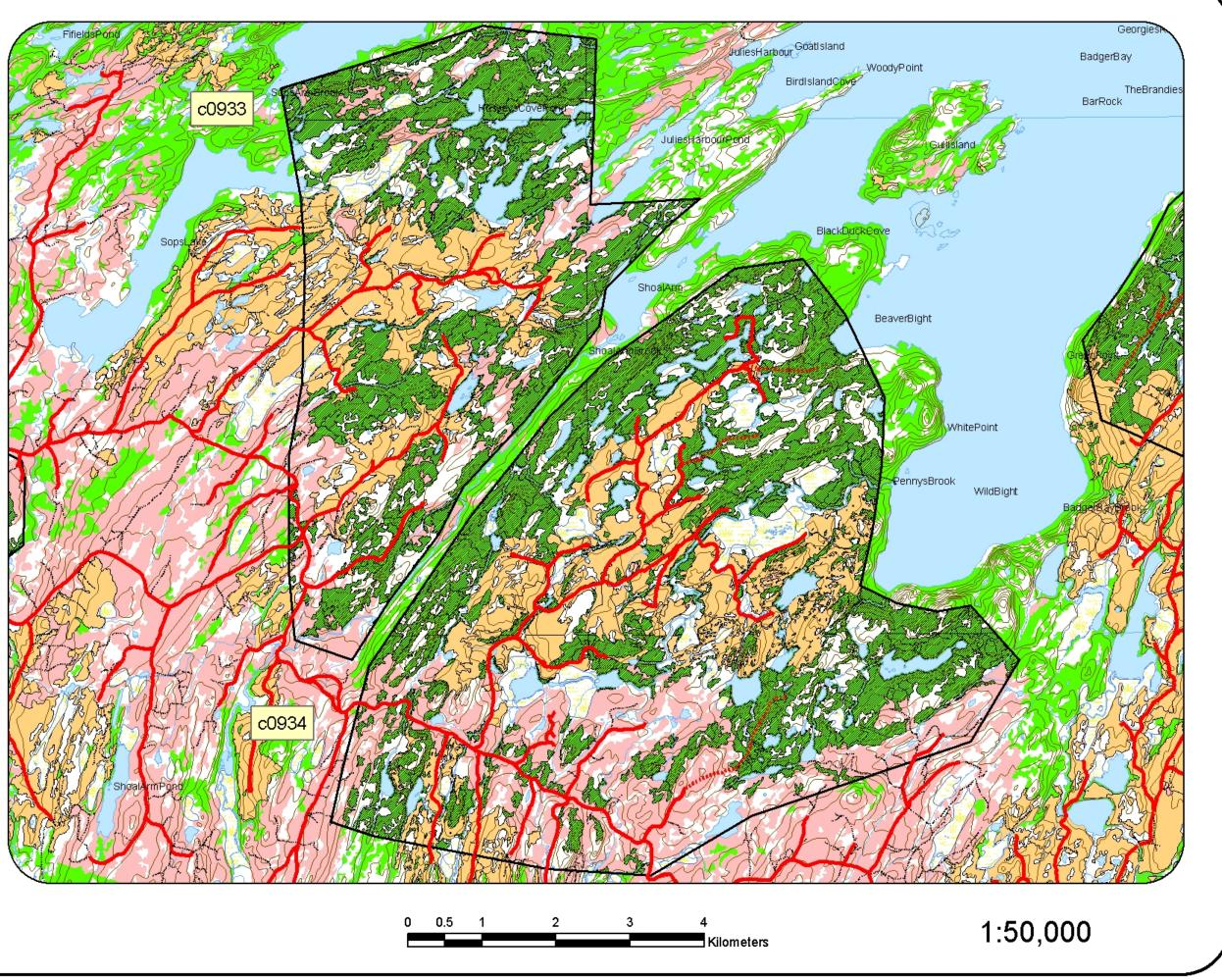






c0933-Julie's Harbour c0934-Penney's Brook



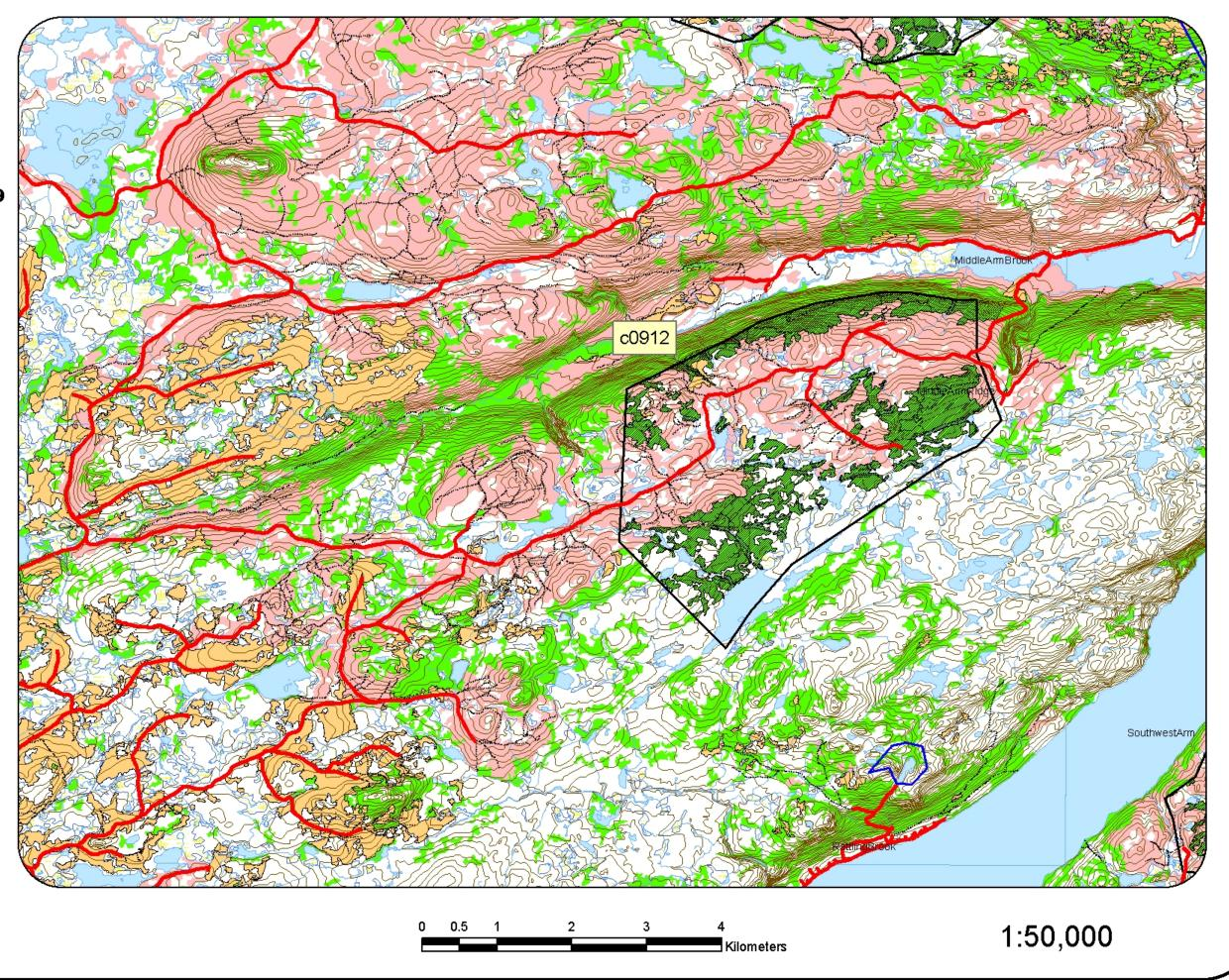




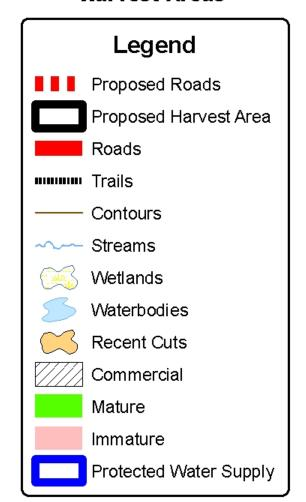
Legend Proposed Roads Proposed Harvest Area Roads Trails Contours Streams Wetlands Waterbodies Recent Cuts Commercial Mature Immature Protected Water Supply

c0912-Middle Arm



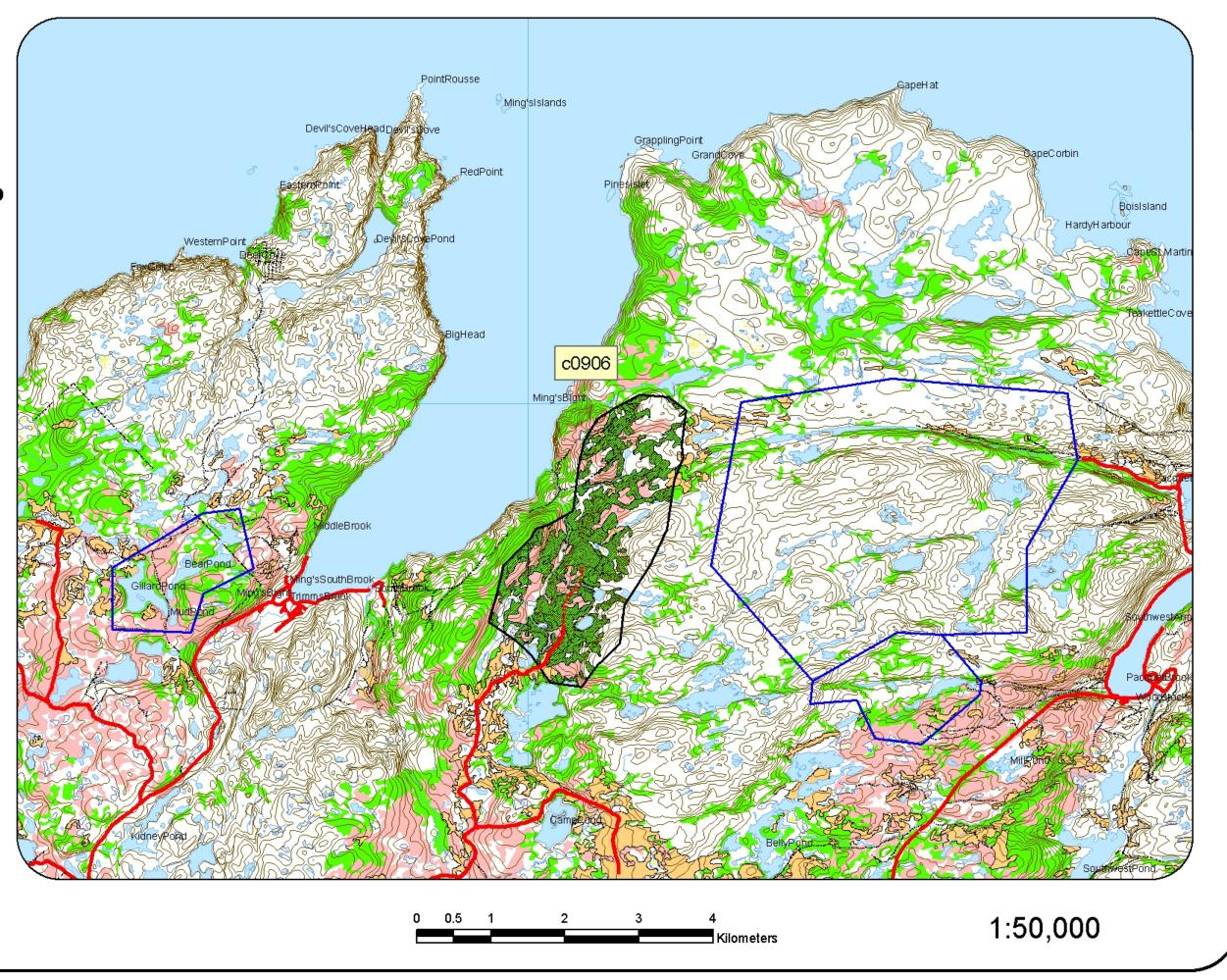






c0906-Ming's East



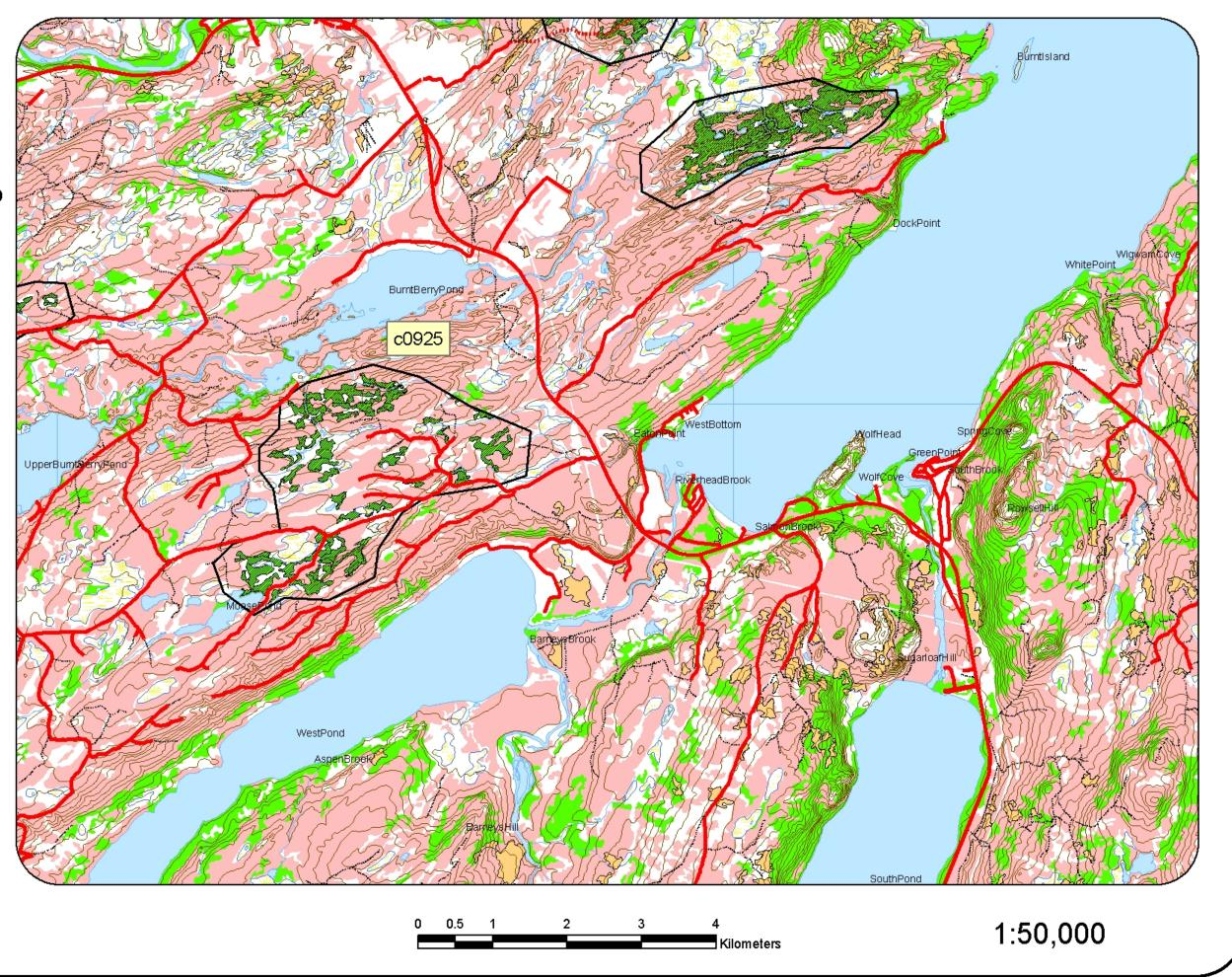






c0925-Moose Pond



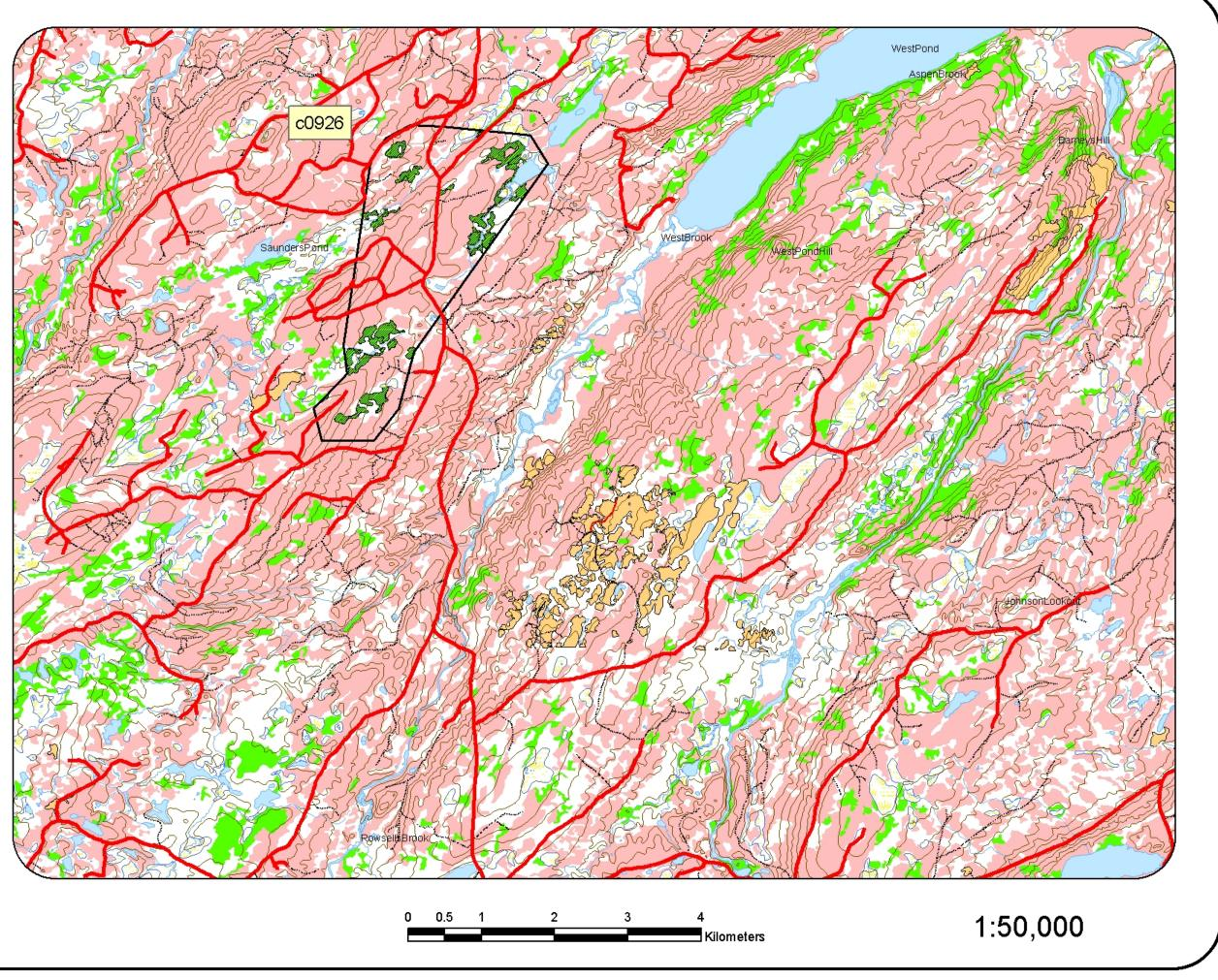






c0926-Saunder's Pond



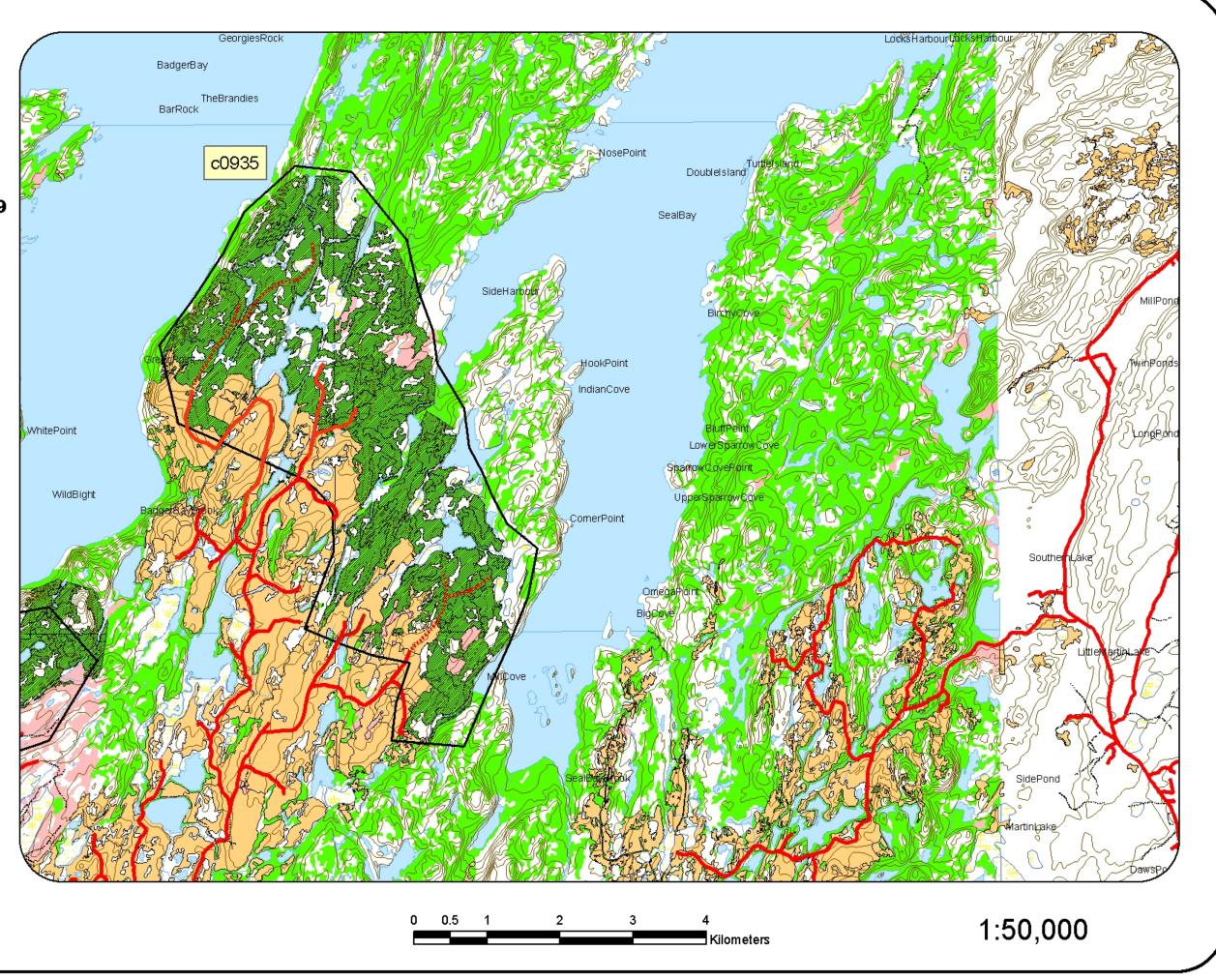




Legend Proposed Roads Proposed Harvest Area Roads Trails Contours Streams Wetlands Waterbodies Recent Cuts Commercial Mature Immature

c0935-Seal Bay



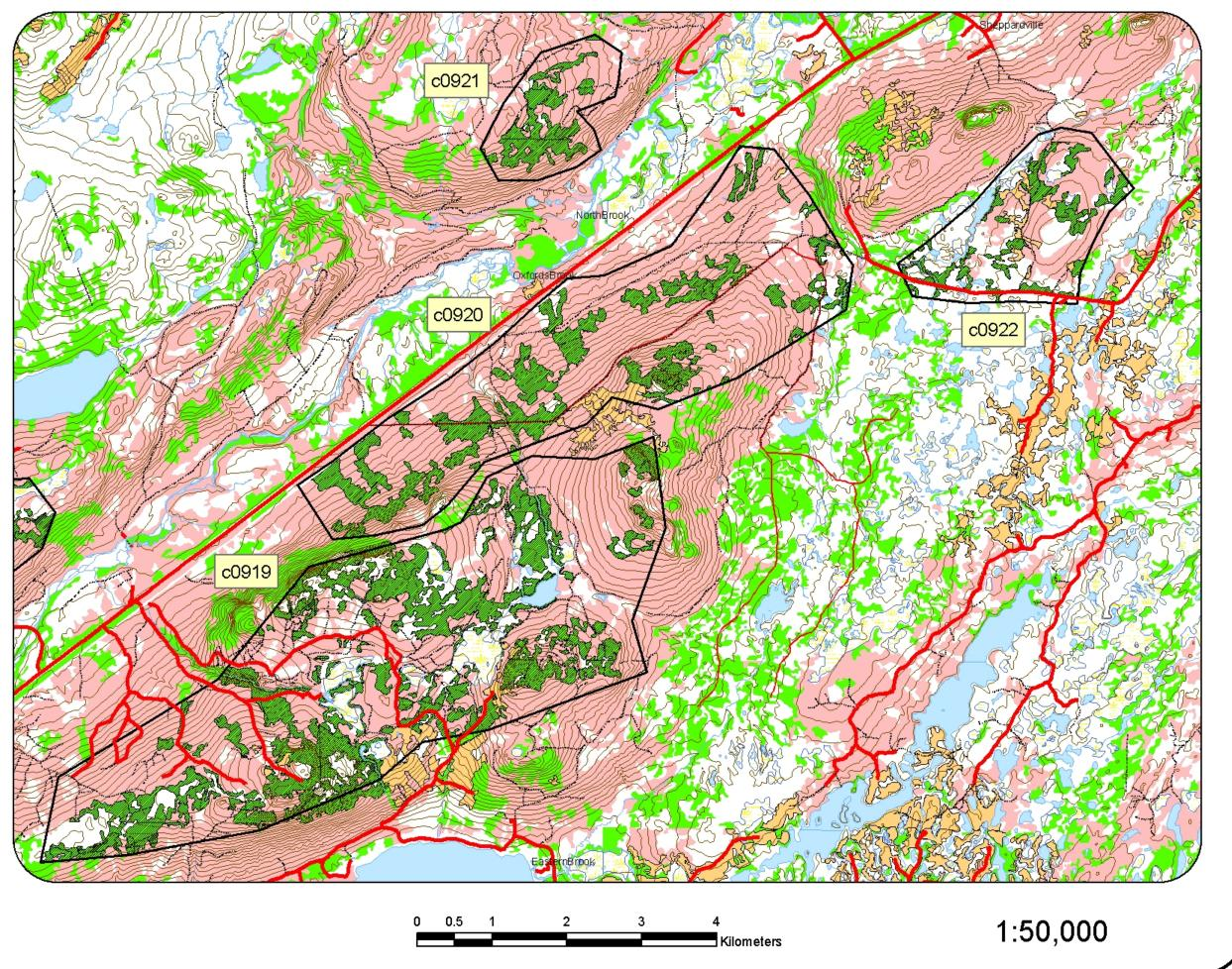






c0919-Sheffield c0920-Oxford's Grade c0921-Indian River c0922-Inside Oxford's Grade







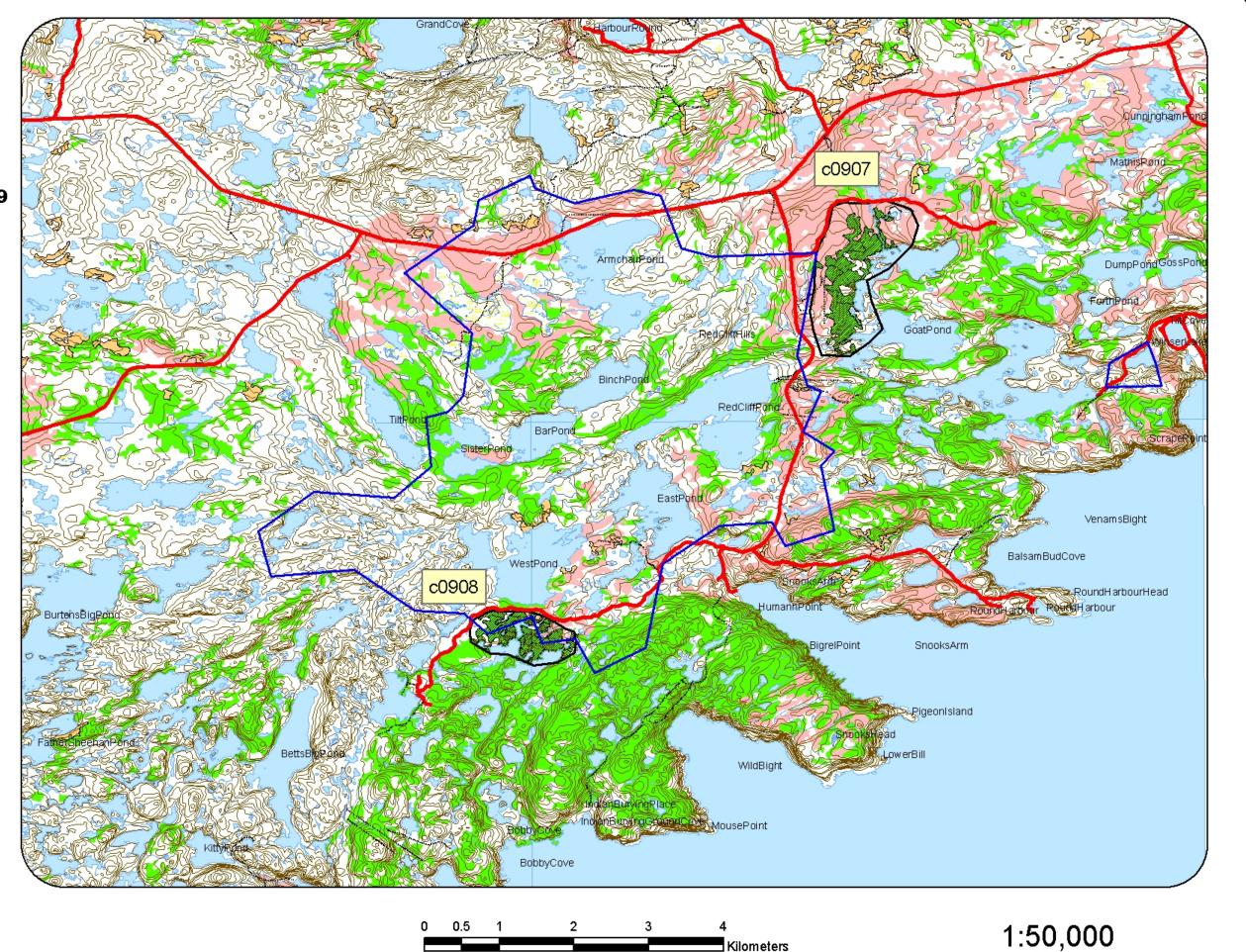
Legend Proposed Roads Proposed Harvest Area Roads Trails Contours Streams Wetlands Waterbodies Recent Cuts Commercial Mature

c0907-Snook's Arm c0908-Nugget Pond

Protected Water Supply

Immature



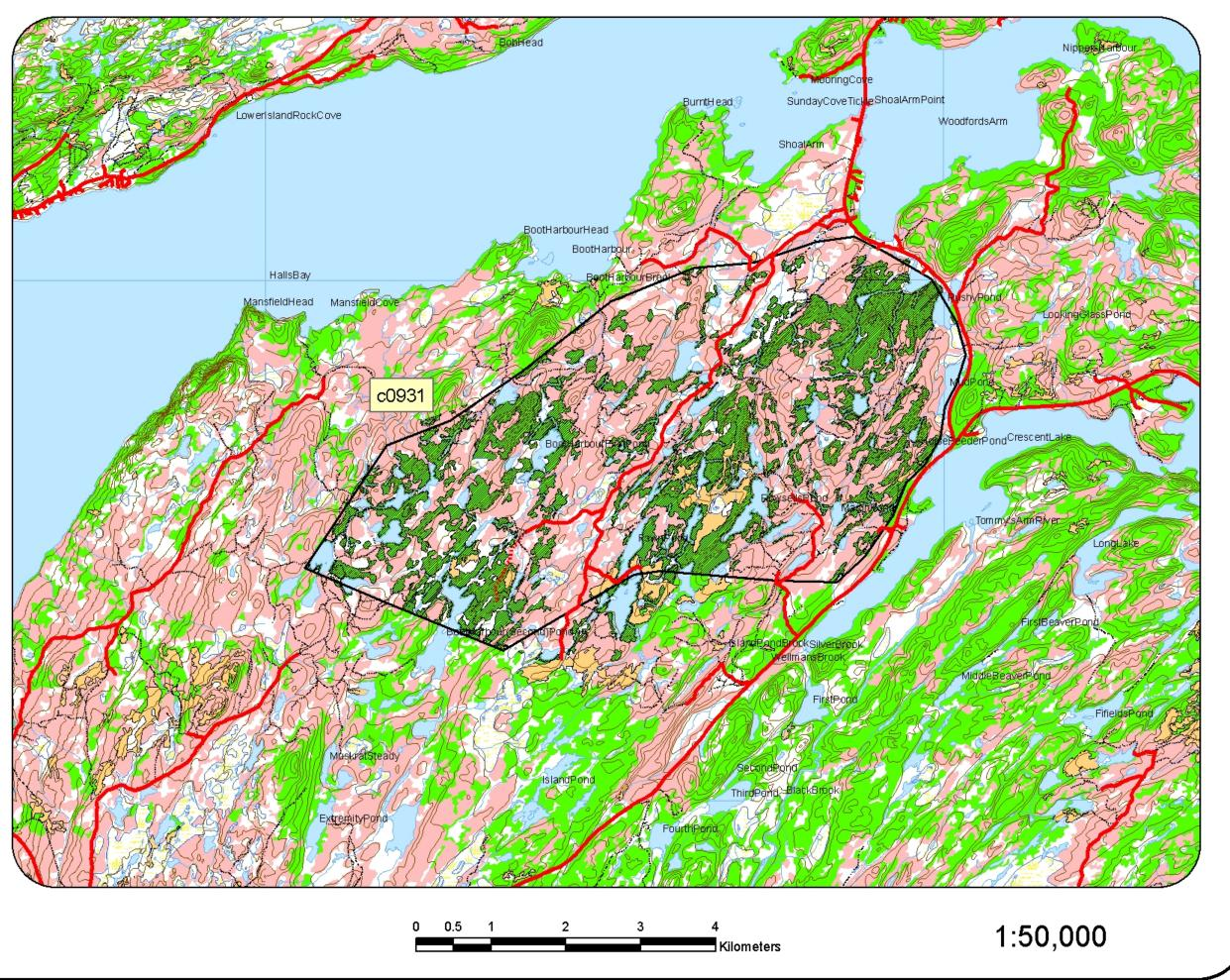






c0931-Wellman's Steady



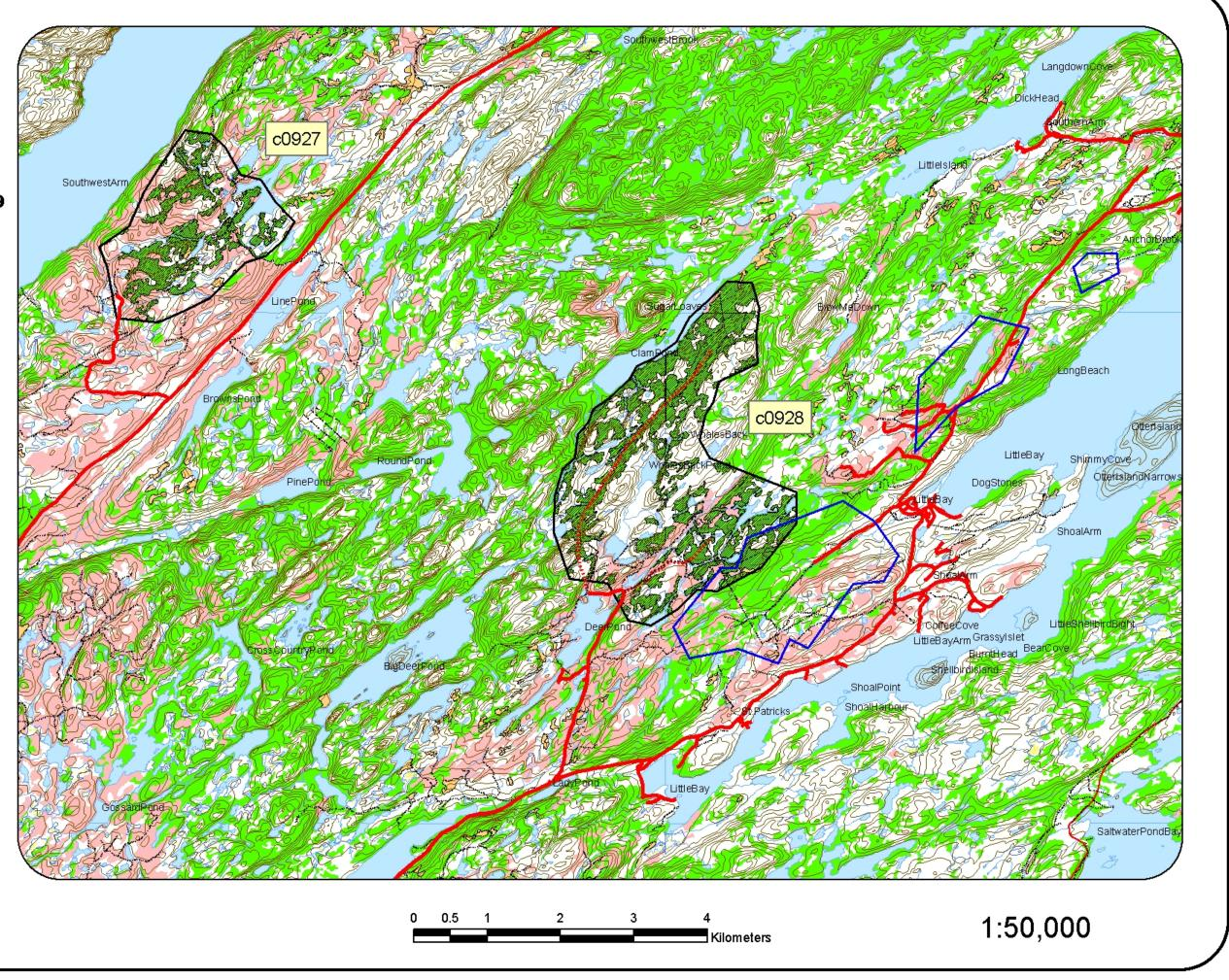




Legend Proposed Roads Proposed Harvest Area Roads Trails Contours Streams Wetlands Waterbodies Recent Cuts Commercial Mature Immature Protected Water Supply

c0927-Colchester c0928-Whale's Back







Legend Proposed Roads Proposed Harvest Area Roads Trails Contours Streams Wetlands Waterbodies Recent Cuts Commercial Mature Immature Protected Water Supply

c0905-Wild Cove



