

# **Five Year Operating Plan**

# **Forest Management District 20**



# (Sandwich Bay, Labrador) Operating Period January 01, 2015 - December 31, 2019

#### Disclaimer

Nothing in this Plan, the process leading to its creation, any provincial use of the Plan, including any designations or descriptions in the Plan, or its implementation is, or shall be construed as, in relation to any assertions, information or data respecting asserted rights or title, land use or occupancy, or descriptions of land use or occupancy put forward by the NunatuKavut Community Council Inc. or the membership thereof, an admission, acceptance, recognition, or conferral of or by the Government of Newfoundland and Labrador of any right or title asserted by the NunatuKavut Community Council Inc or its members, including rights or title under section 35 of the Constitution Act, 1982, or any asserted land use, description, or occupancy put forward by the NunatuKavut Community Council Inc. or its members.

This Plan and the process leading to its creation is without prejudice to the rights, land use and land occupancy asserted by the NunatuKavut Community Council Inc..

# **Table of Contents**

| LIST OF I | FIGURES  | . v |
|-----------|--|-----|
| LIST OF 7 | ΓABLES   | . v |
| EXECUT    | IVE SUMMARY                                    | vi  |
| 1.0 INT   | FRODUCTION                                     | .1  |
| 2.0 LAN   | NDBASE DESCRIPTION                             | .2  |
| 2.1 C     | General  | .2  |
| 2.1.1     | Location                                       | .2  |
| 2.1.2     | History  | .2  |
| 2.1.3     | Ownership                                      | .3  |
| 2.2 P     | Physical Description                           | .3  |
| 2.2.1     | Topography and Hydrology                       | .3  |
| 2.2.2     | Geology  | .4  |
| 2.2.3     | Soils  | .4  |
| 2.2.4     | Climate  | .4  |
| 2.3 E     | Cological Characteristics                      | .4  |
| 2.3.1     | Ecosystem Description                          | .4  |
| 2.3.2     | Ecosystem Condition and Productivity           | . 5 |
| 2.3.3     | Productivity                                   |     |
| 2.3.4     | Resilience                                     | .7  |
| 2.3.5     | Stability                                      | .7  |
| 2.3.6     | Disturbance Regimes and Successional Patterns  | .7  |
| 2.3.7     | Biodiversity                                   |     |
| 2.3.8     | Species Diversity                              | .9  |
| 2.3.9     | Genetic Diversity                              |     |
| 2.3.10    | Landscape Diversity                            | .9  |
| 2.4 F     | Forest Characterization                        |     |
| 2.4.1     |  |     |
| 2.4.2     | Forest Profile                                 |     |
|           | IBER SUPPLY ANALYSIS                           |     |
|           | Aethodology                                    |     |
|           | Forest Profile Dynamics                        |     |
|           | AC Adjustments                                 |     |
|           | GMV Volume Adjustments                         |     |
|           | patial Blocking Adjustments                    |     |
|           | AC Results & Outputs                           |     |
|           | Iarvest Profile                                |     |
|           | SOURCE VALUES                                  |     |
|           | Values Structure                               |     |
| 4.1.1     | Hunting and Trapping                           |     |
| 4.1.2     | Cabin Development                              |     |
| 4.1.3     | Historical Resources                           |     |
|           | Trans-Labrador Highway                         |     |
|           | Values Mitigations and Monitoring Requirements |     |
|           | NAGEMENT GOALS, OBJECTIVES AND STRATEGIES      |     |

|  | 24   |
|--|--|
| 5.2 Commercial   | 24   |
| 5.3 Domestic   | 24   |
| 5.4 Hardwoods  | 24   |
| 5.5 Silviculture   | 24   |
| 5.5.1 Forest Renewal   | 25   |
| 5.5.2 Forest Improvements  | 25   |
| 5.6 Forest Access Roads  | 25   |
| 5.7 Forest Protection  | 25   |
| 5.7.1 Insect and Disease   | 25   |
| 5.7.2 Fire   | 26   |
| 5.7.3 Windthrow  |  |
| 5.8 Information and Education  |  |
| 6.0 PROPOSED ACTIVITIES  |  |
| 6.1 Harvesting   |  |
| 6.1.1 Commercial   |  |
| 6.1.2 Selective-Commercial   |  |
| 6.1.3 Domestic   |  |
| 6.2 Silvicutlure   |  |
| 6.3 Forest Access  |  |
| 6.4 Forest Protection  |  |
| 6.4.1 Fire   |  |
| 6.4.2 Insects and Disease  |  |
| 6.4.3 Windthrow  |  |
| 6.4.4 Surveys  |  |
| 6.5 Activities in Protected Public Water Supply Areas  |  |
|  |  |
| 6.6 Information and Education  | <u> </u>   |
|  |  |
| 7.0 PAST PLANNING ACTIVITIES   | 33   |
| <ul> <li>7.0 PAST PLANNING ACTIVITIES</li> <li>7.1 Harvesting</li> </ul>   | 33<br>33   |
| <ul> <li>7.0 PAST PLANNING ACTIVITIES</li></ul>  | 33<br>33<br>33   |
| <ul> <li>7.0 PAST PLANNING ACTIVITIES</li></ul>  | 33<br>33<br>33<br>34   |
| <ul> <li>7.0 PAST PLANNING ACTIVITIES</li> <li>7.1 Harvesting</li> <li>7.1.1 Commercial Activity</li> <li>7.1.2 Domestic Activity</li> <li>7.2 Silviculture</li> </ul>   | 33<br>33<br>33<br>34<br>34   |
| <ul> <li>7.0 PAST PLANNING ACTIVITIES</li></ul>  | 33<br>33<br>33<br>34<br>34<br>35   |
| <ul> <li>7.0 PAST PLANNING ACTIVITIES</li> <li>7.1 Harvesting</li> <li>7.1.1 Commercial Activity</li> <li>7.1.2 Domestic Activity</li> <li>7.2 Silviculture</li> <li>7.3 Forest Access</li> <li>7.4 Natural Disturbances</li> </ul>  | 33<br>33<br>33<br>34<br>34<br>35<br>35   |
| <ul> <li>7.0 PAST PLANNING ACTIVITIES</li> <li>7.1 Harvesting</li></ul>  | 33<br>33<br>33<br>34<br>34<br>35<br>35<br>35   |
| <ul> <li>7.0 PAST PLANNING ACTIVITIES</li></ul>  | 33<br>33<br>34<br>34<br>35<br>35<br>35<br>35   |
| <ul> <li>7.0 PAST PLANNING ACTIVITIES</li> <li>7.1 Harvesting</li> <li>7.1.1 Commercial Activity</li> <li>7.2 Domestic Activity</li> <li>7.2 Silviculture</li> <li>7.3 Forest Access</li> <li>7.4 Natural Disturbances</li> <li>7.4.1 Fire</li> <li>7.4.2 Insects</li> <li>8.0 RESEARCH</li> </ul>   | 33<br>33<br>33<br>34<br>34<br>35<br>35<br>35<br>35<br>35   |
| <ul> <li>7.0 PAST PLANNING ACTIVITIES</li> <li>7.1 Harvesting</li></ul>  | 33<br>33<br>34<br>34<br>35<br>35<br>35<br>35<br>35   |
| <ul> <li>7.0 PAST PLANNING ACTIVITIES</li> <li>7.1 Harvesting</li> <li>7.1.1 Commercial Activity</li> <li>7.2 Domestic Activity</li> <li>7.2 Silviculture</li> <li>7.3 Forest Access</li> <li>7.4 Natural Disturbances</li> <li>7.4.1 Fire</li> <li>7.4.2 Insects</li> <li>8.0 RESEARCH</li> <li>8.1 Research Initiatives</li> <li>8.2 Environmental Management System</li> </ul>  | 33<br>33<br>33<br>34<br>34<br>35<br>35<br>35<br>35<br>35<br>35<br>36   |
| <ul> <li>7.0 PAST PLANNING ACTIVITIES</li> <li>7.1 Harvesting</li> <li>7.1.1 Commercial Activity</li> <li>7.2 Domestic Activity</li> <li>7.2 Silviculture</li> <li>7.3 Forest Access</li> <li>7.4 Natural Disturbances</li> <li>7.4.1 Fire</li> <li>7.4.2 Insects</li> <li>8.0 RESEARCH</li> <li>8.1 Research Initiatives</li> <li>8.2 Environmental Management System</li> <li>8.3 Forest Certification</li> </ul>  | 33<br>33<br>33<br>34<br>34<br>35<br>35<br>35<br>35<br>35<br>36<br>37   |
| <ul> <li>7.0 PAST PLANNING ACTIVITIES</li> <li>7.1 Harvesting</li> <li>7.1.1 Commercial Activity</li> <li>7.2 Domestic Activity</li> <li>7.2 Silviculture</li> <li>7.3 Forest Access</li> <li>7.4 Natural Disturbances</li> <li>7.4.1 Fire</li> <li>7.4.2 Insects</li> <li>8.0 RESEARCH</li> <li>8.1 Research Initiatives</li> <li>8.2 Environmental Management System</li> <li>8.3 Forest Certification</li> <li>9.0 PLAN ADMINISTRATION</li> </ul>   | 33<br>33<br>34<br>34<br>35<br>35<br>35<br>35<br>35<br>35<br>35<br>35<br>37<br>37                               |
| <ul> <li>7.0 PAST PLANNING ACTIVITIES</li> <li>7.1 Harvesting</li> <li>7.1.1 Commercial Activity</li> <li>7.2 Domestic Activity</li> <li>7.2 Silviculture</li> <li>7.3 Forest Access</li> <li>7.4 Natural Disturbances</li> <li>7.4.1 Fire</li> <li>7.4.2 Insects</li> <li>8.0 RESEARCH</li> <li>8.1 Research Initiatives</li> <li>8.2 Environmental Management System</li> <li>8.3 Forest Certification</li> <li>9.0 PLAN ADMINISTRATION</li> <li>9.1 Monitoring</li> </ul>   | 33<br>33<br>34<br>34<br>35<br>35<br>35<br>35<br>35<br>35<br>35<br>35<br>37<br>37<br>37                         |
| <ul> <li>7.0 PAST PLANNING ACTIVITIES</li> <li>7.1 Harvesting</li> <li>7.1.1 Commercial Activity</li> <li>7.2 Domestic Activity</li> <li>7.2 Silviculture</li> <li>7.3 Forest Access</li> <li>7.4 Natural Disturbances</li> <li>7.4.1 Fire</li> <li>7.4.2 Insects</li> <li>8.0 RESEARCH</li> <li>8.1 Research Initiatives</li> <li>8.2 Environmental Management System</li> <li>8.3 Forest Certification</li> <li>9.0 PLAN ADMINISTRATION</li> <li>9.1 Monitoring</li> <li>9.2 Amendments</li> </ul>   | 33<br>33<br>34<br>34<br>35<br>35<br>35<br>35<br>35<br>35<br>35<br>37<br>37<br>37<br>37                         |
| <ul> <li>7.0 PAST PLANNING ACTIVITIES</li></ul>  | 33<br>33<br>34<br>34<br>35<br>35<br>35<br>35<br>35<br>35<br>35<br>37<br>37<br>37<br>37<br>37                   |
| <ul> <li>7.0 PAST PLANNING ACTIVITIES</li> <li>7.1 Harvesting</li> <li>7.1.1 Commercial Activity</li> <li>7.2 Domestic Activity</li> <li>7.2 Silviculture</li> <li>7.3 Forest Access</li> <li>7.4 Natural Disturbances</li> <li>7.4.1 Fire</li> <li>7.4.2 Insects</li> <li>8.0 RESEARCH</li> <li>8.1 Research Initiatives</li> <li>8.2 Environmental Management System</li> <li>8.3 Forest Certification</li> <li>9.0 PLAN ADMINISTRATION</li> <li>9.1 Monitoring</li> <li>9.2 Amendments</li> <li>LITERATURE CITED</li> <li>APPENDIX I</li> </ul> | 33<br>33<br>34<br>34<br>35<br>35<br>35<br>35<br>35<br>35<br>35<br>35<br>37<br>37<br>37<br>37<br>39<br>40       |
| <ul> <li>7.0 PAST PLANNING ACTIVITIES</li></ul>  | 33<br>33<br>34<br>34<br>35<br>35<br>35<br>35<br>35<br>35<br>35<br>37<br>37<br>37<br>37<br>37<br>37<br>39<br>40 |

| APPENDIX IV – Proposed Maps |  |
|-----------------------------|--|
|                             |  |
| APPENDIX VI                 |  |

# **LIST OF FIGURES**

| Figure 2.1 | Forest Management District 20 boundary and communities.        | 2  |
|------------|--|----|
| Figure 2.2 | Managed land classes in District 20.                           | 3  |
| Figure 2.3 | Ecoregions of District 20.                                     | 13 |
| Figure 2.4 | Species composition based on Working Group of D20              | 15 |
| Figure 2.5 | Summary of productive forest area (ha) by age class in FMD 20  | 15 |
| Figure 2.6 | Summary of productive forest area (ha) by site class in FMD 20 | 16 |
| Figure 2.7 | South side management are of District 20.                      | 17 |

# LIST OF TABLES

| Table 2.1 | Canadian Ecological Land Classification System                                 |
|-----------|--|
| Table 2.2 | Land base classifications in District 20 12                                    |
| Table 2.3 | Ecoregions and their area and percentage within Labrador and the District 14   |
| Table 3.1 | Results of timber supply analysis for District 20 18                           |
| Table 4.1 | Issues and proposed mitigations raised during 2014 planning process            |
| Table 4.2 | Issues and proposed mitigations raised during previous planning processes that |
|           | are still valid  |
| Table 6.1 | Proposed commercial harvest activity 2015-2019                                 |
| Table 6.2 | Proposed domestic harvest activity 2015-2019                                   |
| Table 6.3 | Proposed primary access road construction and water crossings 2015-2019 30     |
| Table 7.1 | Commercial harvest summary 2010-2014   |
| Table 7.2 | Domestic harvest summary 2010-2014 34  |

# **EXECUTIVE SUMMARY**

Forest management planning sessions were initiated by the Department in 2014. These sessions in addition to previous sessions provided local residents and stakeholders a voice on the preparation and implementation of the Forest Management Plan in District 20. Over time many stakeholders including local residents have contributed both scientific and local knowledge, which was used to develop this plan. Every attempt was made to include all stakeholders including representatives from Innu Nation and NunatuKavut Community Council Inc.

Results of the public consultation process over many cycles yielded this five year operating plan (2015-2019). This plan outlines the various management activities that will take place in the district during the specified planning period. A detailed description of timber harvesting, road construction, silviculture, resource protection, monitoring, and public consultation is provided. Further refinements of operational activities are made in the annual work schedule.

District 20 is 2.2 million hectares of boreal forest, situated on the south coast of Labrador. It is comprised of approximately 95% mature to over mature age classes of mainly dominant black spruce forest. Generally it is bound to the north by Lake Melville, to the west by Etagaulet and Paradise Rivers, to the south by the Main and Hawke Rivers and to the east by the Labrador Coast.

Historically commercial activity in District 20 has been inconsistent and currently commercial operations are minimal. Domestic activities remain relatively consistent as residents of Cartwright, Paradise River and Black Tickle/Domino harvest fuelwood and sawlogs for domestic use.

The current inventory covers the majority of the non-isolated commercial forest in the district. The current annual allowable cut (AAC) for the district has been calculated to be  $30,085 \text{ m}^3$  for a total harvest of  $150,425 \text{ m}^3$  over the five year planning period. This AAC is unchanged from the previous five year plan and is only based on the commercial forest of the Southside operating area.

Extensive areas have been identified to preserve ecological, traditional and local values. Approximately 91% of the total district land base was excluded from the determination of available wood supply. Consequently, this has resulted in vast areas in the District that are not considered for commercial or domestic harvest. These areas, which are identified at three scales; landscape, watershed and stand, provide habitat for various native flora and fauna and act as scientific benchmarks.

Fifteen commercial operating blocks are proposed for harvest over the next five years. These blocks contain sufficient volumes to support commercial allocations of approximately 25,000  $m^3$ /year. Additionally an area between Cartwright and Paradise River remains a selective commercial harvest area. Domestic harvests, estimated to be approximately 4,285  $m^3$ /year, will take place in several defined blocks located near the communities. In all cases, permit conditions and the Environmental Protection Guidelines will govern all operations.

The majority of commercial timber available for harvest is accessible by current road networks. If current levels of commercial activity significantly increase an additional 14.2 kilometers of forest access roads will need construction. Due to the lack of disturbed area, silviculture efforts will focus on monitoring and research activities. Protection will focus on maintaining forest health by monitoring and protecting people, property, and resources from forest fires.

Information and research including, surveys will be used to monitor past actions and provide hard data for future management decisions and cumulative effects. Numerous surveys including pre-harvest surveys, regeneration surveys, utilization surveys, and site disturbance surveys will be conducted during this time period. District Conservation Officers will routinely monitor all activities to ensure compliance with various conditions, legislation and guidelines.

# **1.0 INTRODUCTION**

This Five Year Operating Plan reflects the legislated planning requirements of the Newfoundland Forest Service. In the past, there were five major planning documents; Provincial Sustainable Forest Management Strategy, District Strategy Document, Five Year Operating Plan, Annual Operating Plan, and Past Annual Report. The most recent planning framework has eliminated the District Strategy Document. Its former contents are now split between the Provincial Sustainable Forest Management Strategy and the Five Year Operating Plan. Sections that are Provincial in scope such as carbon, global warming and criteria and indicators are now included in the Provincial Sustainable Forest Management Strategy while sections that are more descriptive or depict local conditions such as values, forest characterization and ecosystem description are located in the Five Year Operating Plan. Linkages between strategies from the Provincial Sustainable Forest Management Strategy and on the ground activities in the Five Year Operating Plan will be provided where applicable.

The Forest Ecosystem Management planning process is based on the input of various stakeholders who participate in public meetings over several planning periods and continue to provide input on activities throughout the life of the living document. The result is a process that provides flexibility over the planning period to adapt to changes in forest ecosystem processes, disturbance regimes, environmental and industrial changes, as well as public values. In addition to public consultation sessions, the Provincial Government has signed a Forest Management Consultation Agreement with NunatuKavut Community Council to facilitate their participation in the process. This agreement which is effective until March 31, 2015 and subject to annual appropriations outlines the consultation process on five year operating plans.

Participants are acknowledged for the time and effort put into the current and previous processes in the District. A summary of the topics discussed during all meetings can be seen in Appendix I.

The five year operating plan provides details of various management activities that are scheduled to occur between January 01, 2015 and December 31, 2019. These activities, including harvesting, silviculture, road construction, ecosystem protection, and surveys and monitoring, are intended to maintain ecosystem health, ensure the sustainable management of resources, and minimize the environmental impact. Further refinements of the individual planning activities are set out in an Annual Operating Plan on a yearly basis and are subject to review.

This document will attempt to build on previous documents and on efforts of previous planning teams. Information will be updated or added as required if any new information is available. Sections from previous documents will be included if they are still relevant, even if they were not discussed by the current planning team.

In accordance with the Forestry Act, this document will be submitted by the Department to the Minister of the Department of Environment and Conservation to be registered for assessment under the Environment Protection Act and is subject to further public review.

# 2.0 LANDBASE DESCRIPTION

## 2.1 General

The planning zone consists of only one District and is a large area (approximately 2.2 million ha) of boreal forest situated on the South Coast of Labrador. Physical features vary a great deal over such a large landscape. The following descriptions apply generally to District 20.

#### 2.1.1 Location

Forest Management District 20 (FMD20) is situated on the south coast of Labrador (Figure 2.1). It is generally bound to the North by Lake Melville, to the West by the Etagaulet and Paradise Rivers, to the South by the Main and Hawke rivers and to the East by the Labrador Coast.

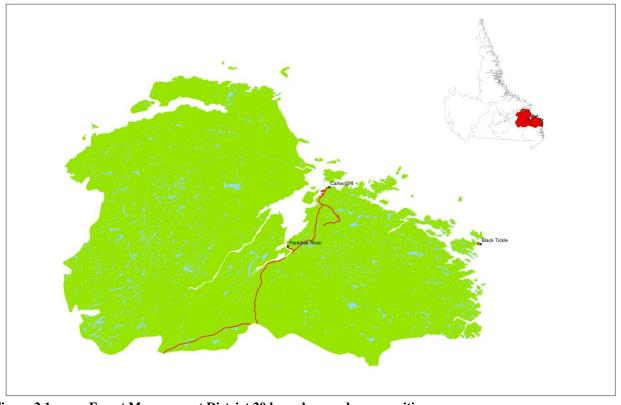


Figure 2.1 Forest Management District 20 boundary and communities.

## 2.1.2 History

Early accounts of commercial harvesting and sawmill operations in the Sandwich Bay area are vague. Several attempts were made to establish operations in the district. Traditionally timber was harvested for use in the local commercial salmon industry and for general building needs

around Sandwich Bay. Several operations were attempted in the area but were unsuccessful. Early attempts of establishing harvesting operations were susceptible to numerous problems; forest managers continue to struggle with similar issues today. Including: lack of infrastructure; transportation issues; lack of experienced labor; high logging costs and financial problems.

#### 2.1.3 Ownership

Although the majority of the land base in District 20 is Crown managed land, there is federal land around a north warning site, there is a proposed National Park (Mealy Mountain National Park), proposed Provincial Waterway Park (Eagle River Waterway Provincial Park), settled Aboriginal land claims agreements and Aboriginal land claims in progress (Figure 2.2).

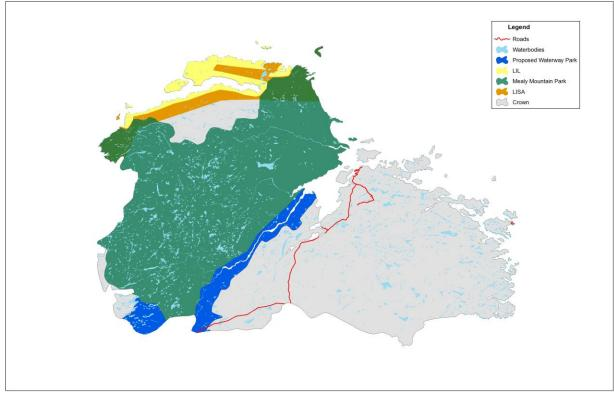


Figure 2.2 Managed land classes in District 20.

# 2.2 Physical Description

## 2.2.1 Topography and Hydrology

District 20 contains a diversity of terrain types. The area has generally rolling topography with the exception of the more rugged Mealy Mountain Range. Rolling hills are commonly between 100 and 200 meters, and rarely extend above 300 meters. The Mealy Mountain range reaches heights of more than 1,000 m (3,281 ft), with the highest peak being more than 1,180 m (3,871 ft). The District has an extensive coastline dominated by bedrock with scattered pocket beaches. Inland, the district is dominated by numerous lakes, rivers, and wetland areas.

#### 2.2.2 Geology

Labrador occupies the eastern most section of the Canadian Shield which can be divided into five major geologic provinces. In general the underlying bedrock, which is mostly acidic with metamorphic gneiss, is characterized as the Grenville Province. It is comprised of mostly tough ancient Precambrian igneous and metamorphic rocks. Sedimentary rocks form local outcrops. Anorthosite, gabbro and quatrzofeldspathic gneiss are present with sedimentary and igneous rocks present in trough areas (Meades 1990).

#### 2.2.3 Soils

Detailed information on soils in the area is sparse. The District was heavily glaciated in the past which has resulted in the majority of the bedrock being covered with a veneer (less than 1.5m) of glacial till or marine sediments. Till consists of a mixture of grain sizes from clay to boulders. There is a section in the northwestern area of the District where the depth of till approaches 1.5m along with some sand and gravel deposits.

#### 2.2.4 Climate

The climate of Labrador is more Arctic than Atlantic. Because it is on the eastern side of the continent, it experiences strong seasonal contrasts in the characteristics and movement of air masses. The Labrador Sea is infested with floating pack ice and icebergs for eight months of the year. The masses of ice keep sea temperatures below 4°C. An east wind off the Labrador Current is a cool wind in summer, often with light rain or drizzle. In winter, when the Atlantic air is relatively mild, the accompanying weather includes cloud and frequent snow flurries. Whenever easterly winds bring very moist air from the Atlantic, widespread fog occurs. Winters are very cold, with typical daytime temperatures for January between -10 and -15C, colder than Newfoundland and more like the frigidity of the southern Prairies. An occasional incursion of Atlantic air will result in brief periods of warming during the winter months. The summer season is brief and cool along the coast because of the cold Labrador Current. July average temperatures are from 8 to 10C along the coast but are 3 to 5C warmer in the interior. The pleasantness of the summer day along the coast is often determined by the wind direction, westerly winds bring clear, mild continental air, whereas easterlies, blowing off the Labrador Current, bring cold, cloudy, and moist weather. Southern Labrador is not unlike the moist northern shores of Newfoundland, with 1000 mm, as a typical yearly fall of precipitation. About 45% of this occurs as snow. Cartwright averages 440 cm of snow fall annually.

## 2.3 Ecological Characteristics

#### 2.3.1 Ecosystem Description

An ecosystem is a community of interacting and interdependent plants, animals and microorganisms, together with the physical environment within which they exist. It is important to remember that within an ecosystem the interactions between the biotic and abiotic components are at least as important as the component themselves. Another critical characteristic of ecosystems is their overlapping boundaries. While each is definable in time

and space, and distinguishable from adjacent ecosystems, each is intimately integrated with other local ecosystems. Additionally, each local ecosystem is nested within increasingly larger ecosystems. The scale at which an ecosystem is viewed is contingent on the species or abiotic characteristic under consideration. While planet Earth represents the ultimate global ecosystem, complex ecosystems also exist under fallen logs and rocks.

A forest ecosystem, as the term implies, is an ecosystem dominated by tree cover. At the coarsest level, the forest of District 20, form part of the boreal forest ecosystem. The boreal forest is a green belt which spans much of the northern hemisphere. It stretches from the Atlantic shores of Scandinavia through Russia, across Alaska, through the mid latitudes of Canada until it reaches the Atlantic Ocean again in Newfoundland and Labrador.

One of the distinguishing characteristics of the boreal forest is the phenomena of periodic, catastrophic stand replacement. Natural disturbances such as fire and insect outbreaks typically give rise to uniform, even aged forests dominated by a few tree species. The tree species which characterize the Canadian boreal forest include black spruce, white spruce, balsam fir, eastern larch, trembling aspen, white birch and jack pine. By far the dominant species in District 20 are black spruce and balsam fir.

Aquatic ecosystems of the boreal forest are heavily dependent on forest cover for temperature regulation, nutrient cycling and stream flow regulation. Consequently, forest harvesting activities adjacent to riparian areas are critical to sustainability of fish habitat and maintenance of fish migration routes. Suitability of various streams and ponds as waterfowl breeding, feeding and resting areas are also dependent on adjacent forest cover. Biological production in streams is based on a combination of internal and external nutrient and energy pathways. Stream side vegetation has a strong influence on both since they are so closely linked to surrounding terrestrial events. Small streams in forested areas receive much of their materials from the surrounding terrestrial ecosystem. For these reasons, maintenance of suitable riparian zones for protection of aquatic ecosystems, as well as providing wildlife travel corridors is a primary consideration of any forest management strategy.

#### 2.3.2 Ecosystem Condition and Productivity

The need to maintain forests in a healthy and productive state enabling them to support the diversity of life that occurs within them is a reflection of ecosystem condition and productivity. The relationship of an interwoven complex of biological processes operating at both temporal and spatial scales determines how a forest will function. Measures of these processes indicate whether levels of energy transfer, nutrient cycling, recovery potential and species productivity are sufficient to ensure sustainability. The boreal forest is adapted to incidents of disturbance and stress for its rejuvenation. Mainly in District 20 natural succession and small disturbances from forest fire provide the opportunity for new stands to become established; however a proper balance of all processes is important to ensure maintenance of forest ecosystem condition and productivity.

#### 2.3.3 Productivity

Productivity can simply be defined as the accrual of matter and energy in biomass. The boreal forests in Labrador are characterized, for the most part, by an even age structure being dominated by an over mature age class. The tree canopy is poorly developed in many parts of the district (<25% crown cover). Among the factors that limit stand density and thus crown cover are severe climatic conditions, soils with restricted or excessive drainage, and proximity to the coast. Disturbance, either natural or human, has had little impact on forest stands, except in the southern part of the district, where extensive fires occurred in 1958.

Closed canopy forests occur only on rich, moist, mid to lower slopes. They contain a mixture of spruce, fir and hardwood tree species and a well-developed ground layer of feather mosses (primarily *Pleurozium schreberi*). On coarse-textured soils (typical of river terraces and eskers), the dominant vegetation is lichen woodland, which is characterized by an open canopy of black spruce and a well-developed lichen layer. Most animal species found in forested areas of the district are typical of boreal forest regions across northern Canada.

The general characteristics of forest stands in District 20 (site class, age class, height class, crown closure, and working group) are described later in the forest profile section (2.4.2). These characters define the limits within which the commercial forest development must function. Stands greater than 160+ years, primarily even- aged, form the dominant age class structure in this forest, although an extensive fire disturbed area has yet to be classified. Most forest sites are classed as poor to medium. Silviculture intervention may enhance future productivity on some sites, but how such treatments will affect the long rotation period (120 years) of forest stands in southeastern Labrador is not fully understood at this time.

Extant biomass is an integrating measure of forest ecosystem condition. Biomass represents the mass of living organisms inherent in an ecosystem and the ecosystem serves as a repository for animal, plant and microbial biomass. Accordingly, biomass is a measure of forest ecosystem condition and productivity. It refers to the condition of the forest in terms of organic matter production of all species and types.

# Indicators to measure forest ecosystem extant biomass during the planning period include:

- mean annual increment  $(m^3/ha/yr)$  by forest type and age class
- frequency and occurrence within selected indicator species

Aquatic ecosystems within forest ecosystems integrate the overall watershed condition and thus provide an important measure of forest ecosystem condition and productivity. Elevated nutrient levels and flow rates in forest streams sustained over a long period clearly indicate a major forest ecosystem malfunction. In these situations, water and nutrients that should be utilized in forest growth are moving rapidly into drainage systems. This threatens the sustainability of the forest as well as the aquatic systems through eutrophication and flooding of downstream areas.

Indicators to measure changes in water quality and quantity during the planning period include:

- water quality as measured by water chemistry, turbidity, and other parameters for selected waterways
- trends and timing of events in stream flows from forest catchments for selected waterways

Information collected on all indicators will be used to assess forest ecosystem condition and productivity change (if any) during the planning period based on the management actions of the plan as well as natural disturbances that will occur.

## 2.3.4 Resilience

Resilience is the capacity of a forest ecosystem to respond to a disturbance by resisting damage and recovering quickly. Healthy forest ecosystems maintain their resilience and adapt to periodic disturbances with little change. Properties of the forest ecosystem such as climate, soils, topography and flora often control the resilience of a forest.

## 2.3.5 Stability

Maintenance of natural genetic and ecosystem diversity across the landscape is an integral component to ensure species maintain viability through their capacity to evolve and adapt to change. Maintenance of the natural range of ecosystems and the ability of their components to react to external forces and processes provides the equilibrium required for maintenance of species diversity (CCFM 2000). The fundamental requirement for the conservation of biological diversity is the in-situ conservation of ecosystems and the natural habitats and the maintenance and recovery of viable populations of species in their natural surroundings. The Sandwich Bay District's geographic location, topography and shallow soils make its forest ecosystems vulnerable to temperate extremes. These ecosystems are susceptible to development and comprehensive land use planning is required to ensure that biodiversity is maintained at the present level.

#### 2.3.6 Disturbance Regimes and Successional Patterns

The primary natural disturbance factors attributed to boreal forests are fire and insects. Forest fires are frequent and extensive in Labrador and result in specific successional trends depending on the site type. More often than not, the spruce component is increased following fire, whereas other disturbance types such as insects and cutting often result in an increase in the fir component.

Human uses of the forest resources around Sandwich Bay have had little influence on the overall forest structure. Fuel wood cutting has been a common practice however is mostly localized around the communities. Small scale commercial harvesting has also occurred close to the community of Cartwright. Indicators can be used as measurable variables to report on

disturbances, resilience and extant biomass for evaluation of maintenance and enhancement of forest ecosystem condition and productivity. Using the CCFM approach, (CCFM 2000) criteria and indicators will be selected to initiate measuring of these variables. Data for these indicators are considered attainable during the planning period.

Incidence of disturbance and stress refers to the frequency/severity of major biotic stresses. Depending on the particulars of the disturbance, stress negatively or positively affect forest condition over time.

Indicators for assessment of disturbance and stress on forest condition and productivity include:

- area and severity of fire damage
- area and severity of blow down
- area harvested

#### 2.3.7 Biodiversity

Biodiversity is a term used to describe the variety of life on earth. A basic definition of biodiversity includes the variety of animals, plants and microorganisms that exist on our planet, the genetic variety within these species and the variety of ecosystems they inhabit. Some scientists estimate the total number of species on earth between two and 100 million, however, the best estimate is considered to be within the range of 10-30 million. This is remarkable considering only 1.4 million species have actually been given names. The largest concentration of biodiversity on the planet is found in the tropical areas of developing countries. Small areas of rainforest often contain species that are found nowhere else on earth. Mishandling even small tracts of land could lead to extinction of several species, one of which may hold the key for the prevention or cure of some disease. While the boreal forest does not have the extent of biodiversity that some of the equatorial regions possess, Canada does have just over 70,000 species of plants, animals, and microorganisms in its boreal and other forest regions. An equivalent number remain un-described or unreported by science. While the boreal forest has less diversity of large plants than many other forest regions, it has greater biological diversity in some microorganisms. For example, the boreal forest has fewer tree species than the tropical rainforest but 500 times as many mycorrhizal fungi. Despite the large number of organisms contained within the boreal forest, only five percent are actually plants and vertebrates. The other 95 percent remain largely unrecorded and unstudied. As a result, we need to conduct more surveys and studies and manage with caution so that species are not inadvertently wiped out. Biodiversity provides such essential services as climate control, oxygen production, and purification of freshwater supplies, carbon dioxide removal from the atmosphere, soil generation, and nutrient cycling for humans. Without the species that provide these processes, humanity would be unable to survive. There have been several international initiatives during the 1900's directed at developing strategies to protect Earth's biodiversity. Canada signed the United Nations Convention on Biological Diversity in 1992 at the Rio de Janeiro earth summit. All governments at both the federal and provincial level have agreed to

meet these objectives through implementation of the 1995 Canadian Biodiversity Strategy: Canada's Response to the Convention on Biodiversity. The three components of biodiversity are species diversity, genetic diversity, and ecosystem diversity.

#### 2.3.8 Species Diversity

Species diversity describes the overall range of species in a given area or ecosystem. Species are groups of animals, plants, and microorganisms capable of producing fertile offspring. An example would be all breeds of domesticated dogs are of the same species, while dogs and cats are members of different species. Species extinction is the most dramatic and recognizable form of reduced biodiversity; habitat loss the most drastic in terms of far reaching effect. The prevention of species extinction is a key factor in the conservation of biodiversity. Changes in species population levels indicate the potential for serious changes in ecosystem integrity.

#### 2.3.9 Genetic Diversity

Genetic diversity describes the range of possible genetic characteristics found within and among different species. Hair and eye colour, weight and height, are examples of genetic diversity found in humans. Genetic diversity within species is the foundation of all biodiversity. Assessing genetic diversity does not mean tracking every gene in the zone's forest. Responsible planning should design and implement measures which maintain or enhance viable populations of all forest vegetation species and which use the genetic diversity of commercially important species to a maximum benefit. The genetic diversity of commercially important species can also be managed to increase economic benefit from some portions of the landscape while allowing other portions to provide greater social and ecological values. Genetic diversity is the basis by which populations (flora and fauna) can adapt to changing environmental conditions.

#### 2.3.10 Landscape Diversity

Ecosystem diversity describes the range of natural systems found throughout a region, a country, a continent or the planet. Wetlands and grasslands are examples of ecosystems in Canada. A complex and intricate mix of plants, animals, microorganisms and the soil, water, and air they occupy create virtually limitless ecosystems around the world. A forest interspersed with barrens, marshes, lakes and ponds provides for diversity across the landscape. To ensure biodiversity is maintained at all scales this plan ensures extensive areas have protection of ecological values.

## 2.4 Forest Characterization

## 2.4.1 Land Classification

A hierarchical framework of ecological land classifications has been recognized for some time in most jurisdictions as a means of stratifying the earth into progressively smaller areas of increasingly uniform ecological units. In Canada, the Canadian Ecological Land Classification System (Wiken, 1986) provides for seven levels of examination or organization based on ecological principles. This system of classification is better suited than a classical forest inventory for use in an ecological approach to forest management. The seven categories are listed and described in table 2.1.

| Level       | Description  | Common Map Scale              |
|-------------|--|-------------------------------|
| ECOZONE     | Areas of large land masses representing very<br>generalized ecological units, based on the<br>consideration that the earth's surface is<br>interactive and continuously adjusting to the<br>mix of biotic and abiotic factors that may be<br>present at any given time (e.g. Boreal Shield). | 1: 50 000 000                 |
| ECOPROVINCE | Areas of the earths' surface characterized by<br>major structural or surface forms, faunal<br>realms, vegetation, hydrology, soil, and<br>climatic zones (e.g. Labrador)   | 1: 10 000 000<br>1: 5 000 000 |
| ECOREGION   | A part of the ecoprovince characterized by<br>distinctive ecological responses to climate as<br>expressed by vegetation, soil, water, and<br>fauna (e.g. Mid Boreal Forest – Paradise<br>River)  | 1: 3 000 000<br>1: 1 000 000  |
| ECODISTRICT | A part of ecoregion characterized by a<br>distinctive pattern of relief, geology,<br>geomorphology, vegetation, water, and fauna.  | 1: 500 000<br>1: 125 000      |
| ECOSECTION  | A part of the ecodistrict throughout which<br>there is a recurring pattern of terrain, soil,<br>vegetation, waterbodies, and fauna.  | 1: 250 000<br>1: 50 000       |
| ECOSITE     | A part of the ecosection having a relatively<br>uniform parent material, soil, hydrology, and<br>chronosequence of vegetation.   | 1: 250 000<br>1: 50 000       |
| ECOELEMENT  | A part of ecosite displaying uniform soil,<br>topographical, vegetative, and hydrological<br>characteristics.  | 1: 10 000<br>1: 2 500         |

 Table 2.1
 Canadian Ecological Land Classification System.

Not all of the land in District 20 is classed as Crown lands in fact although in much smaller portions there are many land base classifications which are described further in Table 2.2.

|   |                               |                       | District 20              |                       |                           |  |  |
|---|-------------------------------|-----------------------|--------------------------|-----------------------|---------------------------|--|--|
|   | Land Base Classification      | Forested Area<br>(ha) | Non-<br>Forested<br>(ha) | Total<br>Area<br>(ha) | % of<br>Total<br>District |  |  |
| 1 | <b>Regulatory Alienations</b> |                       |                          |                       |                           |  |  |

Forest Management District 20

|              |  |                                   |                       | District                 | 20                    |                           |
|--------------|--|-----------------------------------|-----------------------|--------------------------|-----------------------|---------------------------|
|              |  | Land Base Classification          | Forested Area<br>(ha) | Non-<br>Forested<br>(ha) | Total<br>Area<br>(ha) | % of<br>Total<br>District |
| <b>1.a</b>   |  | Parks                             |                       |                          |                       |                           |
| <b>1.a.1</b> |  | Federal (MMNP)                    | 599,689               | 268,029                  | 867,718               | 41.9                      |
| 1.a.2        |  | Provincial (Proposed)             | 73,476                | 23,482                   | 96,958                | 4.7                       |
| 1.a.3        |  | Private                           |                       |                          |                       |                           |
| 1.a.4        |  | Aboriginal Land Claims<br>(Inuit) | 39,922                | 26,952                   | 66,874                | 3.0                       |
| 1.b          |  | Reserves                          |                       |                          |                       |                           |
| 1.b.1        |  | Ecological (Ganet Isl.)           |                       |                          | 200                   | 0.01                      |
| 1.b.2        |  | Wilderness                        |                       |                          |                       |                           |
| 1.b.3        |  | Others                            |                       |                          |                       |                           |
| <b>1.c</b>   |  | Agricultural Areas                |                       |                          |                       |                           |
| 1.d.1        |  | Cottage Development Areas         |                       |                          |                       |                           |
| <b>1.d.2</b> |  | Crown Lands Other                 |                       |                          |                       |                           |
| 1.d.3        |  | Private Lands                     |                       |                          |                       |                           |
| 1.e.1        |  | Wildlife Exclusions               |                       |                          |                       |                           |
| 1.f.1        |  | Permanent Sample Plots (PSP's)    | 24                    |                          | 24                    | 0.001                     |
| 1.f.2        |  | Regulation Buffers Water<br>(30m) |                       |                          | 39,138                | 1.9                       |
|              |  | Section Sub-Total                 |                       |                          |                       |                           |
| 2            | N                                      | on-Harvestable Inventory          |                       |                          |                       |                           |
|              |  | ypes                              |                       |                          |                       |                           |
| 2.a          |  | Coniferous Scrub                  | 285,182               |                          | 285,182               | 49.2                      |
| <b>2.b</b>   |  | Deciduous Scrub                   |                       |                          |                       |                           |
| 2.c          |  | Vegetated Non-Forested            |                       |                          |                       |                           |
| 2.d          |  | Non-Vegetated                     |                       |                          |                       |                           |
| 2.e          |  | Cleared Land                      |                       |                          |                       |                           |
| <b>2.f</b>   |  | Residential Land                  |                       |                          |                       |                           |
|              |  | Section Sub-Total                 |                       |                          |                       |                           |
| 3            | V                                      | Vater Features                    |                       |                          |                       |                           |
| <b>3.</b> a  |  | Water Bodies                      |                       |                          |                       |                           |
| 3.a.1        |  | Lakes/Ponds                       |                       |                          | 129,571               | 6.2                       |
| 3.a.2        |  | Double Sided Rivers               |                       |                          |                       |                           |
| 3.a.3        |  | Salt Water                        |                       |                          |                       |                           |
|              |  | Section Sub-Total                 |                       |                          |                       |                           |
| 4            | C                                      | Pperational Alienations           |                       |                          |                       |                           |
| <b>4.</b> a  |  | Roads                             |                       |                          |                       |                           |
| <b>4.a.1</b> |  | Right-of-way (Roads)              |                       |                          |                       |                           |
| <b>4.a.2</b> |  | Resource Roads (6m buffer)        |                       |                          |                       |                           |
|              | `````````````````````````````````````` |                                   |                       |                          | 1                     |                           |
| 4.a.3        |  | Protected Road Buffers            |                       |                          |                       |                           |

|              | District 20              |                       |                       |                          |                       |                           |
|--------------|--------------------------|-----------------------|-----------------------|--------------------------|-----------------------|---------------------------|
|              | Land Base Classification |                       | Forested Area<br>(ha) | Non-<br>Forested<br>(ha) | Total<br>Area<br>(ha) | % of<br>Total<br>District |
| <b>4.</b> b  |                          | Stand Level           |                       |                          |                       |                           |
| <b>4.b.1</b> |                          | Stand Remnants        |                       |                          |                       |                           |
| <b>4.b.2</b> |                          | Islands               |                       |                          |                       |                           |
| <b>4.b.3</b> |                          | Steep Slopes          |                       |                          |                       |                           |
| <b>4.b.4</b> |                          | Isolated Stands       |                       |                          |                       |                           |
| <b>4.b.5</b> |                          | Other Stand-Level     |                       |                          |                       |                           |
|              |                          | Constraints           |                       |                          |                       |                           |
| <b>4.b.6</b> |                          | Area Not Interpreted  |                       |                          |                       |                           |
|              |                          | Section Sub-Total     |                       |                          |                       |                           |
| 5            | H                        | Iarvestable Land Base |                       |                          |                       |                           |
| 5.a          |                          | Crown                 |                       |                          |                       |                           |
| 5.a.1        |                          | Coniferous            | 260,828               |                          |                       | 11.9                      |
| 5.a.2        |                          | Coniferous/Deciduous  | 319,250               |                          |                       | 14.5                      |
| 5.a.3        |                          | Deciduous/Coniferous  |                       |                          |                       |                           |
| 5.a.4        |                          | Deciduous             |                       |                          |                       |                           |
| 5.a.5        |                          | Unclassified          | 1,619,922             |                          |                       | 73.6                      |
|              |                          | Section Sub-Total     |                       |                          |                       |                           |

Table 2.2Land base classifications in District 20.

#### 2.4.1.1 Ecoregions and Subregions

With the evolution of an ecosystem approach to forest resource management, it would be advantageous to have a standard framework to classify combinations like general climate and regional physiography, as well as the other components of an ecosystem, into distinguishable regions. Damman defined ecoregions as areas where a comparable vegetation and soil can be found on sites occupying similar topographic positions on the same parent material, provided that these sites have experienced a similar history of disturbance. Thus, an ecoregion cannot be defined in isolation from the physical landscape, but vegetation toposequence, vegetation structure, floristic composition and floristic distributions can provide the primary criteria (Damman, 1979).

According to Damman, Labrador has ten ecoregions. These ecoregions and subregions contain many of the same ecosystem variables. It is the dominance and variance of these variables (e.g., vegetation and climate) that determine their classification. District 20 contains five distinct ecoregions. They are: the mid boreal forest – Paradise River Ecoregion, Coastal Barrens-Okak/Battle Harbour Ecoregion, and string bog – Eagle River plateau Ecoregion (Figure 2.3). Of these, the mid boreal forest contains the largest portion in the district (Table 2.2).

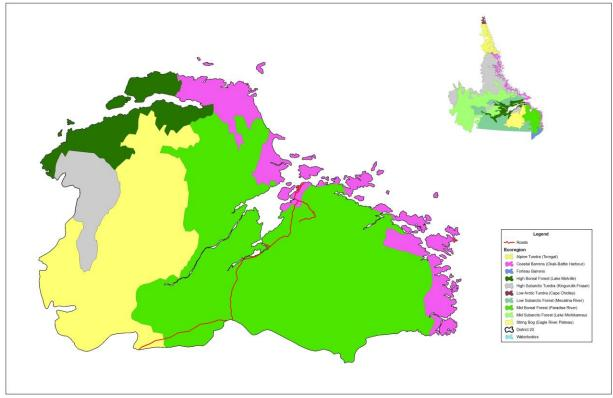


Figure 2.3 Ecoregions of District 20.

#### Mid Boreal Forest - Paradise River

This undulating, bedrock controlled landscape of southeastern Labrador has many rock outcrops and supports fairly productive, closed-crown forests. The climate is considered boreal and is moister and cooler than the Lake Melville area. Summers are cool to warm and winters are short and cold. The growing season is 120 to 140 days. Black spruce and balsam fir are the most common tree species, but hardwoods are commonly encountered. Raised bogs are characteristic of valleys in the area (DNR, 2014).

#### Coastal Barrens - Okak/Battle Harbour

This ecoregion extends from Napaktok Bay south to the Strait of Belle Isle. Much of the coast is characterized by long, sheltered inlets. The summers are cool to warm and the growing season is 100 to 120 days. The winters are cold. Empetrum barren is the dominate vegetation type, with forest occurring in sheltered valleys. Most mid and lower slopes support a continuous spruce forest with a moss understory. Repeated fires have changed many forested areas to dwarf shrub barrens. Plateau bogs with frozen peat (palsas) and salt marshes on marine terraces are characteristic of the valleys in this ecoregion (DNR, 2014).

#### String Bog - Eagle River Plateau

The Eagle River Plateau comprises most of this ecoregion. This upland plateau is composed of extensive string bogs with numerous open pools surrounded by fen vegetation. Bog hummocks

are dominated by scrub spruce, Labrador tea, and feathermoss. The peatland expanses are occasionally interrupted by only a few conspicuous eskers, which support open, lichen woodland. Alder thickets are common along river banks (DNR 2014).

#### High Boreal Forest – Lake Melville

This ecoregion encompasses the Churchill River Valley and the coastal plain surrounding Lake Melville. River terraces are composed of coarse-textured, alluvial soils, and uplands have shallow, well-drained soils. This region has the most favourable climate in Labrador. Summers are cool and winters cold. The growing season is 120 to 140 days. The forests are closed-canopied and highly productive. Richer slopes are dominated by balsam fir, white birch, and trembling aspen. Black spruce is present in most stands, but only dominates in upland areas and lichen woodlands, which occupy river terraces. Ribbed fens occur in upland depressions; plateau bogs occur on coastal plains (DNR 2014).

#### *High Subarctic Tundra – Kingurutil/Fraser*

The George River Plateau makes up the main (northern) portion of this ecoregion. Various mountainous outliers, including the Benedict Mountains, Wine River Mountains, Mealy Mountains, and the McPhadyen Plateau also belong to this region. Summers are short and cool, with a growing season of 80 to 120 days; winters are long, severe, and very cold. The upland vegetation is similar to the Low Arctic Tundra - Torngat ecoregion; however, the valleys support tree growth. Closed black spruce forests (with some larch) occur on lower valley slopes. River terraces support open spruce forests with a lichen dominated understory. Shallow fens with frozen peat occupy small depressions in plateau surfaces (DNR 2014).

|   | EcoRegions  |                |                |  |  |  |  |
|---|-------------|----------------|----------------|--|--|--|--|
|   | Area        | %              |                |  |  |  |  |
|   | in Labrador | in District 20 | in District 20 |  |  |  |  |
| Mid-Boreal Forest - Paradise River        | 2032737     | 1076121        | 51.9%          |  |  |  |  |
| Coastal Barrens - Okak/Battle Harbour     | 1360628     | 217177         | 10.5%          |  |  |  |  |
| High Boreal - Lake Melville               | 1728143     | 146158         | 25.4%          |  |  |  |  |
| High Subarctic Tundra - Kingurutil/Fraser | 6529479     | 106188         | 7.1%           |  |  |  |  |
| String Bog - Eagle River Plateau          | 1822682     | 527422         | 5.1%           |  |  |  |  |
| Grand Total                               | 13473669    | 2073066        | 100.0%         |  |  |  |  |

Table 2.3Ecoregions and their area and percentage within Labrador and the District.

#### 2.4.2 Forest Profile

#### 2.4.2.1 Species Composition

Black spruce (*Picea mariana*) is the most common tree species in the management district, based on volume (63%) and working group (approximately 41%). Balsam fir (*Abies balsamea*) constitutes 30% of the volume, while other softwoods and hardwoods make up the balance.

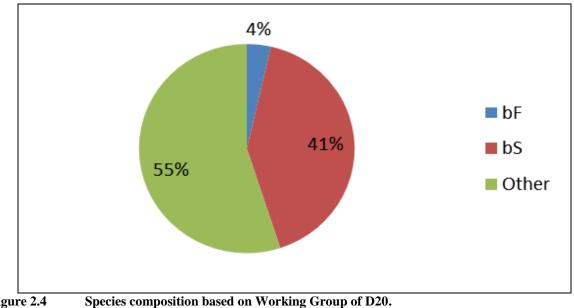


Figure 2.4

#### 2.4.2.2 Age Class

Individual tree ages in a stand can all be the same after disturbance such as fire or harvesting; however in most cases the ages vary. Forest managers describe stand ages in terms of age classes which generally encompass 20 years. The forests in District 20 have not been subjected to any large scale disturbance in recent years. Fires have been relatively small and isolated and harvesting activity has been limited. This has resulted in a relatively old forest. As illustrated in Figure 2.5, approximately 95% of the forest is greater than 100 years of age. Forests in the 0-20 year age class account for less than 1% of the total.

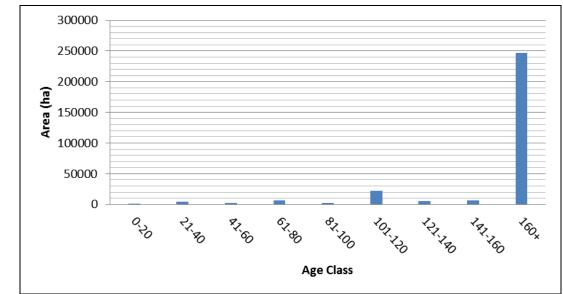


Figure 2.5 Summary of productive forest area (ha) by age class in FMD 20.

#### 2.4.2.3 Site Class

Many factors determine site class of productive forest including soil moisture, fertility, slope and geographic orientation. In District 20 medium and poor sites are most dominant accounting for approximately 47% each on productive sites. The distribution of each site class is illustrated in Figure 2.6. Based upon its northern location it is estimated that the mean annual increment of a good site is 2.4 m<sup>3</sup>/ha/yr, medium site 1.4 m<sup>3</sup>/ha/yr and poor site 0.8 m<sup>3</sup>/ha/yr. Site class often determines the limits of growth and along with the limits of existing harvesting and processing technologies this will define the limits within which commercial forest development can function in the District.

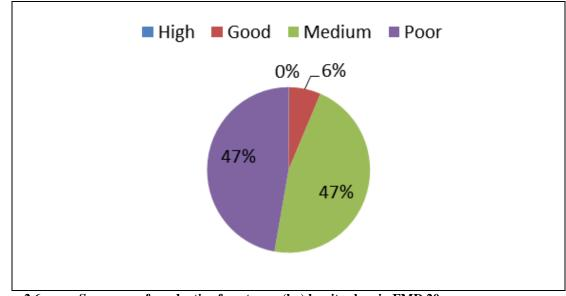


Figure 2.6 Summary of productive forest area (ha) by site class in FMD 20.

# **3.0 TIMBER SUPPLY ANALYSIS**

## 3.1 Methodology

The annual allowable cut (AAC) is the maximum volume that can be harvested on an annual basis while maintaining a sustainable supply of timber and providing a landscape, which supports non-timber values for future generations. Since the necessary growth and yield data required to run linear wood supply models (such as Woodstock) are absent for the District, the AAC is calculated using a basic area/volume formula (Appendix II). The total AAC for the south side management area in District 20 is 30,085m<sup>3</sup>/yr (Figure 2.7). This volume includes reductions (20%) to account for retention, waste and natural disturbances (Appendix II). Recently the overseas wood/fuel pellet market has been potentially identified as a growing opportunity for our forest industry and Labrador has the potential for a pellet plant operation to access these markets. Pellet plants are able to utilize timber which is typically non-merchantable for a pulp and paper operation. The result is the ability to recoup losses as a result of poor utilization and cull. In the event of such an industry it's possible the waste and cull reductions applied to the AAC (13%) could be considered for removal which would

increase the AAC to  $35,128 \text{ m}^3/\text{yr}$ .

The 1992 forest inventory used in the determination of the AAC did not survey the entire District; however it did survey the majority of the non-isolated commercial forest in District 20. Efforts will be made to inventory these areas prior to the next wood supply analysis. The 1992 inventory was incorporated into a Geographical Information System which was used in the development of this plan.

During this five year period, only a portion of the South side of Sandwich Bay is considered for harvesting (Figure 2.7). Consequently, the AAC calculation is based solely on this area. The South side operating area, in which all commercial harvesting is scheduled to take place, does not intersect Nunatsiavut Land areas nor the proposed Mealy Mountains park study area. In future operating periods, alternate sources of commercial timber may be explored. Current inventory data indicates that the North side of Sandwich Bay has the potential for commercial harvesting. The current operable land base excludes the Mealy Mountain National Park study area as well as the area between the Paradise and Eagle Rivers. Both areas are excluded provisionally, until the final boundaries of the National Park are established by Parks Canada, and further work can be completed with stakeholders to determine the significance of any other land uses in the area.

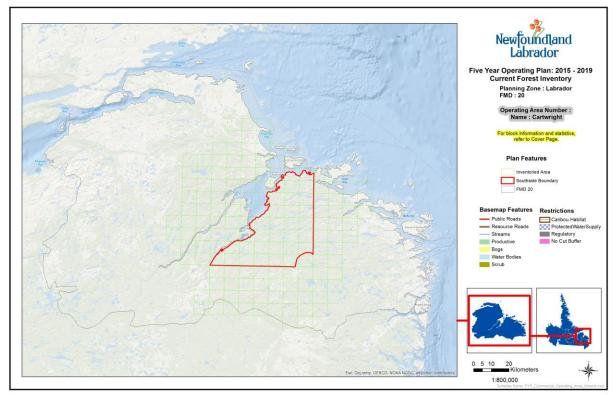


Figure 2.7 South side management are of District 20.

## 3.2 Forest Profile Dynamics

Due to the methodology used to calculate the annual allowable cut for District 20, changes or outputs of forest profile dynamics are not predicted.

#### 3.3 AAC Adjustments

Due to the methodology used to calculate the annual allowable cut for District 20, annual allowable cut adjustments are not used.

#### 3.4 GMV Volume Adjustments

During calculation of the net AAC the GMV (Gross Merchantable Volume) is further refined to account for retention, waste and natural disturbances. This number, referred to as the **Net Commercial Volume**, is then used in the AAC calculation. The expected net downs for District 20 were applied to account for the following losses:

| 6 |
|---|
|   |

#### 3.5 Spatial Blocking Adjustments

Due to the methodology used to calculate the annual allowable cut for District 20, spatial scheduling software is not used therefore spatial blocking adjustments are not required. Harvest blocks are identified in areas with stand volume meets minimum commercial volumes and road access is available or potentially available.

#### 3.6 AAC Results & Outputs

The annual allowable cut (AAC) is the maximum volume that can be harvested on an annual basis while maintaining a sustainable supply of timber and providing a landscape, which supports non-timber values for future generations. Since the necessary growth and yield data required to run linear wood supply models (such as Woodstock) are absent for the district, the AAC was calculated using a basic area/volume formula (Appendix I). Based on the method used one output was derived as seen in table 3.1 below.

| Land Tenure |     | Zono | one District # | Softwood Volume<br>(m3/yr) |        | Volume        | Hardwood Volume (m3/yr) |             |               |
|-------------|-----|------|----------------|----------------------------|--------|---------------|-------------------------|-------------|---------------|
|             |     | Zone |                | Core                       | Const. | Sub-<br>Total | Core                    | Constrained | Sub-<br>Total |
| Crown       | LAB |      | 20             | 30,085                     | 0      | 30,085        | 0                       | 0           | 0             |

Table 3.1Results of timber supply analysis for District 20.

#### 3.7 Harvest Profile

Due to the methodology used to calculate the annual allowable cut for District 20, harvest profiling is not determined. When identifying commercial harvest areas, areas that that fit the stand, age, and height profile of the surrounding area were identified if possible.

# 4.0 **RESOURCE VALUES**

## 4.1 Values Structure

## 4.1.1 Hunting and Trapping

During the planning process stakeholders expressed concerns that increased road access would have negative impacts on the furbearer population in the interior when the Trans-Labrador Highway (TLH) was complete. Already residents have seen increased trapping pressure from individuals from other regions. The Department of Environment and conservation will monitor furbearer populations and resource pressure.

During this operational period domestic hunting and trapping opportunities will continue to exist. Domestic harvesting of wild meat (small game including ptarmigan, rabbit and grouse), fish, berries and mushrooms for subsistence and furs for sale are common. Current areas will allow these activities to continue within normal levels. Seasons and bag limits along with research requirements and regulations are prepared by the Department of Environment and Conservation with public input on a yearly basis.

#### 4.1.2 Cabin Development

During the planning process stakeholders expressed concerns that increased road access may facilitate increased cabin development. They requested that the construction of cabins near sensitive wildlife areas be discouraged. Currently Crown Lands have a no cabin development within 1 km of the TLH. Current environmental guidelines require a minimum of 50m treed buffer between operations and approved cabin development areas. As sensitive wildlife areas are identified, this concern can be addressed through the Crown Lands Referral process.

#### 4.1.3 Historical Resources

Officials of the Historical Resources Division indicated that Muddy Bay Pond (Dykes River) is considered to have archeological potential. Activity in this area will be limited to domestic harvesting during winter months; therefore, it is anticipated that standard no cut buffers on these larger water bodies will provide adequate protection of potential archeological sites.

Schwartz (1997) classified the areas proposed for commercial harvesting as having "unknown archeological potential". The proposed harvesting areas are located on upland sites, which are considered to have lower risk of encountering historical artifacts. In the event that an archeological site or artifact is found, all operations will cease and the

Historical Resources Division will be notified.

#### 4.1.4 Trans-Labrador Highway

Currently the Trans-Labrador Highway (TLH) connects the communities of Cartwright and Paradise River to several other communities along the south coast and west to Happy Valley Goose Bay. A minimum of 100m no cutting buffer will be implemented for all domestic and commercial harvesting along the highway.

Harvesting activity may be visible from the route but in an effort to minimize the visual impact of these operations, the proposed harvesting areas have been modified. Skyline reserves will be maintained and roads will be located on the lower slope and buffered so as not to be seen from the highway.

In an effort to ensure the conservation and long term sustainability of all resources in this relatively new accessible landbase, enforcement and compliance will be a large part of our mandate over the next planning period along the TLH.

#### 4.2 Values Mitigations and Monitoring Requirements

During the 2014 planning process, a number of mitigations were developed that are designed to protect other ecosystem values, which are specific to the responsibility of DNR. The table below outlines these issues and proposed mitigations.

| STAKEHOLDER                    | ISSUES RAISED DURING<br>PLANNING PROCESS  | PROPOSED MITIGATIONS   |
|--------------------------------|---|--|
| DNR – Agrifoods<br>Agency      | <ul> <li>No immediate concerns or<br/>conflicts with existing or<br/>proposed agriculture<br/>developments</li> <li>Could be existing roadside<br/>gardens or hobby operations<br/>that are not aware of.</li> </ul>  | Identification roadside gardens or hobby<br>operations in an area of commercial<br>operation should not impact operations.   |
| DNR – Mines<br>Branch          | <ul> <li>No mineral, quarry material or<br/>other geological concerns in<br/>Reeds Pond, Paradise River,<br/>Dove Brook or Southfeeder<br/>domestic cutting areas.</li> <li>Mineral exploration for<br/>chromite along white hills<br/>access road west of Dykes<br/>River could be conflict with<br/>access</li> </ul> | Shared access to site would be suitable  |
| DEC –<br>Environment<br>Branch | • Concerned with potential harvesting in protected water supplies.  | There will be no domestic or<br>commercial harvesting scheduled within<br>protected water supplies within the<br>district. Protected water supplies will<br>be identified as no cutting areas on<br>domestic maps. |

| STAKEHOLDER   | ISSUES RAISED DURING<br>PLANNING PROCESS   | PROPOSED MITIGATIONS  |  |  |  |
|---|--|---|--|--|--|
| DEC - Sustainable<br>Development and<br>Strategic Science | No comments received   |   |  |  |  |
| DEC – Lands<br>Branch                                     | <ul> <li>Titles issued on east side of<br/>Paradise River near the road as<br/>well as one title on the western<br/>bank.</li> <li>Black Tickle has a remote<br/>cottage on the east end of<br/>Reeds Pond and one at<br/>Porcupine Harbor.</li> <li>Crown land application is<br/>being processed for an existing<br/>snowmobile trail that goes<br/>through both Black Tickle and<br/>Paradise blocks.</li> <li>Domestic harvesting can take<br/>place as long as adequate<br/>buffers are maintained for the<br/>snowmobile trail and licensed<br/>cottages.</li> <li>Potential exists for structures<br/>that have no title and it is<br/>recommended the Labrador<br/>Regional Lands Office be<br/>consulted to determine<br/>ownership.</li> </ul> | <ul> <li>Minimum buffers of 30 m on<br/>snowmobile trails and 50m on<br/>approved cottages will be<br/>applied.</li> <li>These buffers will be enforced<br/>by local Conservation Officers.</li> <li>Any questionable structures<br/>that are assumed to have no<br/>titles will be reported to the<br/>Labrador Regional Lands<br/>Office.</li> </ul>  |  |  |  |
| DEC - Parks &<br>Natural Areas                            | <ul> <li>Domestic harvest area for<br/>Black Tickle intersects with<br/>Mealy Mountain Caribou herd<br/>winter range.</li> <li>Requested information on<br/>average # of domestic permits<br/>issued in that area</li> <li>Request 50m buffer along<br/>shoreline of Cartwright<br/>domestic block which is<br/>adjacent to Table Bay Coastal<br/>Stewardship Zone.</li> <li>Domestic blocks located in the<br/>proposed Marky Mountain</li> </ul>   | This is the only and closest possible<br>domestic block for the residents of<br>Black Tickle. This block is already a<br>40km round trip per load of wood.<br>Relocation of the block would cause<br>undue hardship on the residents to get<br>their winter wood. DNR can provide<br>the # of domestic permits in the area.<br>Identification of 50m nu cut buffer<br>along Table Bay Coastal Stewardship<br>Zone should not be a problem as most<br>merchantable forest exist well beyond<br>this.<br>DNR identified these blocks as<br>domestic harvest blocks during the |  |  |  |
| Natural Areas   | proposed Mealy Mountain<br>National Park.  | domestic harvest blocks during the<br>feasibility study of the MMNP study<br>area. These blocks are used by residents<br>in the area and have been so for many<br>years.  |  |  |  |
| DTRC – Tourism<br>Branch                                  | • Plan incorporates earlier input and comments.  |   |  |  |  |
| DTRC – Culture<br>and Recreation<br>Branch                | <ul> <li>Known archeological sites<br/>within operating area<br/>boundaries and other sites have<br/>potential.</li> <li>Suggest known sites and</li> </ul>  | Known sites are within domestic harvest<br>blocks. 50m buffer will be placed on<br>these sites and identified on domestic<br>maps as no cutting. Form letter<br>advising what to do if archeological  |  |  |  |

| STAKEHOLDER   | ISSUES RAISED DURING  | PROPOSED MITIGATIONS   |
|---|---|--|
|   | <ul> <li>PLANNING PROCESS         <ul> <li>sensitive areas be protected by 50 m no ground disturbing activity buffer zones.</li> <li>In anticipation of potential for other archeological sites along coast line, rivers and ponds suggested a minimum 20m buffer.</li> </ul> </li> </ul>   | features or artifacts are accidentally<br>discovered will be attached to all<br>domestic and commercial cutting<br>permits issued. Provisions within the<br>EPG's will be followed.  |
| DMA – Municipal<br>Support and Policy<br>Branch       | No comments received  |  |
| DMA – Municipal<br>Engineering and<br>Planning Branch | <ul> <li>Any development within the<br/>Cartwright Municipal Planning<br/>Area must conform to the<br/>provisions of the Cartwright<br/>Municipal Plans and<br/>Development Regulations.</li> <li>A domestic cutting area is<br/>proposed in an area that the<br/>Town has zoned as Rural<br/>(RUR) and Environmental<br/>Protection (EP). The<br/>Cartwright Development<br/>regulations lists forestry as a<br/>permitted in the RUR zone and<br/>as a discretionary uses<br/>require public notification and<br/>consultation by the Council<br/>prior to issuing a permit.</li> <li>A development permit is<br/>required from the Municipality<br/>for any forestry activity.</li> <li>Route 516 is a protected road<br/>and any proposed forest<br/>activity may require a permit</li> </ul> | <ul> <li>Reviewed Municipal Plan for<br/>Cartwright and area. Working<br/>with the Town Council to<br/>ensure that forestry activities<br/>are permitted in each of the<br/>zones.</li> <li>DNR has applied for a permit<br/>through Service NL, to develop<br/>land along Route 516 for<br/>domestic harvesting activity to<br/>take place within approved<br/>domestic blocks and within the<br/>protected road zone.</li> </ul> |
| Dept. Labrador<br>and Aboriginal<br>Affairs           | <ul> <li>from Service NL.</li> <li>Area identified is<br/>geographically located mostly<br/>outside of Innu Land Claim<br/>Area, but some are within the</li> </ul>   | DNR identified these blocks as<br>domestic harvest blocks during the<br>feasibility study of the MMNP study<br>area. These blocks are used by residents  |
|   | <ul> <li>Innu Land Claim area.</li> <li>Domestic cutting areas<br/>identified within the boundary<br/>of the proposed MMNP.</li> <li>District 20 is entirely within<br/>the Land Claim area of the<br/>NCC .</li> </ul>   | in the area and have been so for many<br>years. Both Innu Nation and NCC<br>representatives were invited to planning<br>meetings for District 20.  |
| Table 4.1 Iss   | Recommend that the Innu<br>Nation and NCC be consulted<br>in the 5 year plan.      sues and proposed mitigations raised duri  | ing 2014 planning process  |

Several other issues were identified during previous planning processes, but not discussed at this one. DNR still considers these issues and their mitigations valid. The table below outlines the issue and proposed mitigation.

| ISSUE                                     | PROPOSED MITIGATION  |
|---|--|
| 1) Requirement for approval from Dept.    | DNR will ensure that all rivers and waterbodies are buffered with          |
|   | minimum 30m buffers (and wider where commitment has been made).            |
|   | DNR will monitor all harvesting and road construction activities to ensure |
|   | siltation does not occur. All water crossings will be carried out under    |
| protected water supply areas.             | permit from the Dept. of Fisheries and Oceans and Water Resources          |
|   | Division, Dept. of Environment and Conservation.                           |
|   | DNR closely monitors all operations for compliance with regulations and    |
| litter control as a result of forest      | commitments made in FMP's.   |
| activities                                |  |
|   | DNR closely monitors all operations for compliance with regulations and    |
| a result of forest activities             | commitments made in FMP's.   |
|   | DNR closely monitors all operations for compliance with regulations and    |
|   | commitments made in FMP's.   |
|   | DNR closely monitors all operations for compliance with regulations and    |
| gasoline and associated products are in   | commitments made in FMP's. DNR encourages the Dept. of Environment         |
| compliance with regulations               | and Conservation (DOEC) to become involved in forest activities and are    |
|   | welcome to inspect operations on a regular basis.                          |
| 6) Ensuring activities within the         | At this point, DNR has no plans to alter the activities outside of the     |
| proposed MMNP and ERWPP are               | approved 5 year management plan.   |
| conducted in consultation with PNAD       |  |
| 7) Ensuring activities are conducted in   | DNR closely monitors all operations for compliance with regulations and    |
| compliance with Occupational Health       | commitments made in FMP's.   |
| and Safety Act and Regulations            |  |
| 8) Ensuring activities are conducted in   |  |
| compliance with regulatory                |  |
| requirements in water supply areas        |  |
|   | DNR applies conditions to all permits it issues for sawmills in the        |
| 1 2                                       | Province.  |
| water body and storing sawdust 150m       |  |
| from a water body and leveling it on a    |  |
| regular basis                             |  |
|   | DNR closely monitors all operations for compliance with regulations and    |
| compliance with Municipal Plans and       | commitments made in FMP's.   |
| Development Regulations                   |  |
| 11) Ensuring that all water crossings are |  |
| approved under the Navigable Waters       |  |
| Protection Act.                           |  |
|   | DNR closely monitors all operations for compliance with regulations and    |
| regulatory requirements of Environment    | commitments made in FMP's.   |
| Canada                                    |  |
| Table 4.2Issues and proposedualid         | l mitigations raised during previous planning processes that are still     |

valid.

# 5.0 MANAGEMENT GOALS, OBJECTIVES AND STRATEGIES

# 5.1 Harvesting

## 5.2 Commercial

Commercial operations will be confined to the fifteen identified blocks in the plan and the selective-commercial reserve area. In general mechanical harvesters and conventional harvesting methods will be used in commercial areas. Selective operations will be done manually using chainsaw and will mainly operate during the winter months. It is anticipated that, with the exception of the selective-commercial reserve area, all commercial harvesting will be through the clearcut silvicultural system with the retention of non-merchantable and wildlife trees.

## 5.3 Domestic

Domestic harvesting is expected to continue at current levels (less than 4285 m3/year) consequently; approximately 21,425  $m^3$  is estimated to be sufficient to meet district domestic requirements for the next five years. The majority of domestic cutting will occur near the one of the three communities in the district, Cartwright, Paradise River, and Black Tickle. Majority of the domestic wood harvested will be during winter months with snowmobile and chainsaw. This harvesting method will have little environmental effect and ground disturbance within the domestic areas.

# 5.4 Hardwoods

Local residents also use white birch (*Betula papyrifera*) for fuelwood and value added products such as snowshoes. For this, and other domestic uses, white birch within the defined domestic harvesting areas is available for harvest, providing all other conditions (ex. buffers) are adhered to. It is requested that straight stemmed trees with clear boles not be harvested for firewood and left standing for future value added opportunities.

# 5.5 Silviculture

Silviculture refers to the theory and practice of controlling the establishment, composition, growth and quality of forest stands to achieve the objectives of management (Smith, Larson, Kelty and Ashton 1997). Two of the most common techniques that are associated with this practice are planting and thinning.

Silviculture activities will focus on monitoring and research with the view of developing an effective silviculture strategy for this District. Possible areas for planting and thinning maybe identified and efforts will focus on the assessment of previous plantations.

Based upon past observations, it is anticipated that most areas when harvested will regenerate naturally within a five year establishment period, however recent hemlock looper infestations

may warrant planting less prone spruce species in areas where balsam fir regeneration is adequate. Harvested areas will be monitored for regeneration and detailed surveys will be conducted in areas where regeneration appears to be inadequate.

#### 5.5.1 Forest Renewal

The silviculture program in District 20 will focus on monitoring and research. However, cutovers which do not regenerate as expected or burns may be identified for planting during the operating period. Further refinements to each project will be described in the Annual Work Schedules developed each year.

#### 5.5.2 Forest Improvements

These areas may also become suitable areas for pre-commercial thinning, hardwood management, or require site preparation in the operating period covered by this plan. Further refinements to each project will be described in the Annual Work Schedules developed each year.

#### 5.6 Forest Access Roads

The construction of an effective road network is essential to ensure the success of commercial operations in the area. To ensure this success, 14.2 kilometers in total of primary access road have been proposed for construction during this planning period. Based on current costs this will require a funding commitment well in excess of one million dollars.

Operational roads (secondary and tertiary) are not identified in the five year plan. However, they may be necessary in order to ensure that the timber scheduled for harvest can be fully accessed. Royalty reductions, as per regulations, will be offered as incentive for commercial operators to construct their own access roads. These roads must adhere to established construction and environmental standards and will be subject to approval by District staff and identified in annual plans. Considering the limited access that currently exists within the District, decommissioning (barring or rehabilitating of access roads) has not been scheduled for this planning period. It will be considered when it is in the interest of protecting sensitive wildlife or fish habitat. Road construction activity will be carried out as per the Environmental Protection Guidelines, which are provided in Appendix III. Certificates of approval must be obtained from the Department of Environment and Conservation for any stream crossing.

## 5.7 Forest Protection

#### 5.7.1 Insect and Disease

Protection of the regions forests and related values continue to be a priority in Labrador. The hemlock looper insect control program has not been required since 2009 due to low insect numbers. No treatments are planned for 2014 due to expected low numbers. Monitoring for insects will continue with aerial and ground reconnaissance being conducted. The spruce

budworm has caused defoliation in the Goose Bay area but there is no evidence of damage in this district.

#### 5.7.2 Fire

Resource protection, in particular fire suppression is necessary to protect Labrador's forest resource and is considered an essential operational activity. Even though large fires are uncommon in the recent past within District 20, forest fire occurrence is unpredictable. We must be prepared to respond quickly to reduce the loss of valuable commercial, recreational and non-commercial values on the landscape.

To determine initial attack strategies the FMD 20 has been loosely sub-divided into the following priority zones: 1) life, 2) property, 3) resources, 4) other. Routine fire patrols are to be performed regularly in District 20 by fixed wing aircraft, water bomber and helicopter.

#### 5.7.3 Windthrow

Due to the old age class structure of the forests in District 20, areas of wind throw in the area is highly likely. Areas of wind throw have been observed on small scales throughout the District however with changing climate conditions with increased wind speeds and occurrences, wind throw will be more prevalent in the District over the next five years. Identified commercial blocks have targeted some of the oldest stands first to try to salvage the wood before it can blow down. Should the District experience an excess of wind throw, additional measures will be considered. Existing measures for domestic permit holders include wind throw harvest outside of a domestic block with District Manager approval.

#### 5.8 Information and Education

Public awareness and education is a continued priority for district. Staff will work with the Regional office in educating the public on best management practices. Staff will take part in several activities to ensure good communication and relations between the department and communities.

Conservation Officers plan to be involved in public relation activities including: school visits; Labrador Expo; National Forestry and Wildlife Week; and career fairs. We also anticipate school visits to the district office for tours and information sessions. Throughout the life of this plan we hope to build on the success of these activities.

# 6.0 PROPOSED ACTIVITIES

An overview of proposed forest management activities scheduled for this five-year period (2010-2014) is presented in the appended maps (Appendix IV). Activities include: i) harvesting, ii) silviculture, iii) road construction.

The operational activity for this planning period is described in the following sections. A more detailed description of operations will be outlined in annual work schedules.

#### 6.1 Harvesting

Over this planning period a total of 150,425  $m^3$  is proposed for commercial and domestic harvest.

A summary of the wood supply analysis is provided in Appendix II. A total of 129,000  $\text{m}^3$  has been allocated for commercial and selective commercial operations and 21,425  $\text{m}^3$  has been estimated for domestic use.

| Operating Area       |           |        |       | Volume Proposed |         |        |         |
|----------------------|-----------|--------|-------|-----------------|---------|--------|---------|
|                      |           |        |       | Softwood        |         |        |         |
| Number               | Name      | Tenure | Area  | Number          | Core    | Const. | Sub-    |
|                      |           |        | (ha)  | of              |         |        | Total   |
|                      |           |        |       | Permits         |         |        |         |
| 20-2015-2019-CC20001 |           | Crown  | 345   |                 | 23,018  |        | 23,018  |
| 20-2015-2019-CC20002 |           | Crown  | 124   |                 | 9,348   |        | 9,348   |
| 20-2015-2019-CC20003 |           | Crown  | 101   |                 | 14,801  |        | 14,801  |
| 20-2015-2019-CC20004 |           | Crown  | 148   |                 | 15,376  |        | 15,376  |
| 20-2015-2019-CC20005 |           | Crown  | 142   |                 | 8,003   |        | 8,003   |
| 20-2015-2019-CC20006 |           | Crown  | 89    |                 | 10,982  |        | 10,982  |
| 20-2015-2019-CC20007 |           | Crown  | 68    |                 | 7,337   |        | 7,337   |
| 20-2015-2019-CC20008 |           | Crown  | 60    |                 | 7,210   |        | 7,210   |
| 20-2015-2019-CC20010 |           | Crown  | 30    |                 | 3,499   |        | 3,499   |
| 20-2015-2019-CC20011 |           | Crown  | 123   |                 | 17,895  |        | 17,895  |
| 20-2015-2019-CC20012 |           | Crown  | 62    |                 | 8,641   |        | 8,641   |
| 20-2015-2019-CC20013 |           | Crown  | 138   |                 | 15,237  |        | 15,237  |
| 20-2015-2019-CC20014 |           | Crown  | 64    |                 | 7,963   |        | 7,963   |
| 20-2015-2019-CC20015 |           | Crown  | 151   |                 | 14,437  |        | 14,437  |
| 20-2015-2019-CC20016 |           | Crown  | 226   |                 | 18,748  |        | 18,748  |
| 20-2015-2019-CC20017 | Selective | Crown  | 5,161 |                 | 4,000   |        | 4,000   |
| Totals               |           |        | 7,031 |                 | 186,495 |        | 186,495 |

 Table 6.1
 Proposed commercial harvest activity 2015-2019

#### 6.1.1 Commercial

Commercially 125,000  $\text{m}^3$  will be available for allocation, scheduled for harvest from fifteen blocks in the commercial operating area, identified south of Muddy Bay Pond (Dykes River). Appended in the maps are the locations of these areas (Appendix IV). A summary of the commercial harvesting blocks is provided in table 6.1.

The proposed commercial areas contain an estimated  $182,495 \text{ m}^3$  Net Commercial Volume (NCV) of timber. This additional volume, 57,495 m<sup>3</sup> greater than what has been scheduled, will provide operational flexibility. This is to ensure that the interim harvesting guidelines (Appendix V) are met and that any additional land removed from the harvesting areas as a result of the pre-harvest

surveys for the annual operating plans can be accommodated. All harvesting operations are also governed by the *Environmental Protection Guidelines* (EPG) which has been developed by the Department in consultation with various government departments and industry (Appendix III).

#### 6.1.2 Selective-Commercial

For this five year period the commercial selective area will be located between the two domestic areas identified near Cartwright and Paradise River on the north side of the Trans-Labrador highway as shown in Appendix IV. Access road construction in the selective commercial area is not required. Four thousand cubic meters (4,000 m<sup>3</sup>) will be available to selective harvesters over the five year period. Selective commercial harvests will consist of either sawlog-firewood operations or firewood operations and will mainly consist of manual operations during winter months. All selective commercial operations will be closely monitored and governed by permit conditions and *Environmental Protection Guidelines* (EPG).

#### 6.1.3 Domestic

The harvest of fuelwood, sawlogs and building materials for domestic use will be carried out under a permit in identified harvesting areas throughout the District. These areas are generally located in close proximity to communities such as Cartwright and Paradise River (Appendix IV). Residents of Black Tickle fulfill their domestic requirements in the Porcupine Bay area (Appendix IV). Small volumes are also harvested at various locations throughout the District by cabin owners. Commercial permits may be assigned to harvest from any of the domestic areas up to a volume of 200m<sup>3</sup>/year/permit due to the scale of the operation. Twenty-one thousand four hundred and twenty five cubic meters (21,425 m<sup>3</sup>) will be available for domestic harvesters over the five year period. Based on previous years permit sales, this should be more than enough to satisfy domestic block do not exceed sustainable harvest levels. Requests for domestic harvesting blocks outside the approved domestic area, as indicated in the appended maps (Appendix IV), will require prior approval from District staff. They will be closely monitored and enforced as required.

Domestic harvesting will not be permitted in the commercial areas, which is located south of Muddy Bay Pond (Dykes River) while commercial operations are present. However once commercial operations cease in an area, domestics may be allowed to harvest or clean up commercial areas. Over time this will reduce the pressure on the green tree resource and increase the utilization. Through consultation, one domestic sawlog block (Appendix IV) has been identified with access through the TLH and snowmobile for domestic harvesters who wish to harvest sawlogs. Certain conditions apply to harvesting within these blocks such as, maximum 10m<sup>3</sup> total sawlogs per allocation, assigned in 5m<sup>3</sup> blocks at any one time. Once allocation is reached, Conservation Officer must inspect harvest activity and give approval for additional 5m<sup>3</sup> to be harvested. These activities will require prior approval from District staff, and will be closely monitored and subjected to review by the local planning team on an annual basis. Modifications to these practices may be recommended as required.

Harvesting is also restricted in various buffers that have been established for roads (100m) and

snowmobile trails (30m). A minimum of 125m no harvest buffer will be applied to all major waterbodies with an additional 50m of modified harvest, when required, to be determined in the field by District staff. Consensus was reached and major waterbodies were defined by local stakeholders during public consultation sessions. All other waterbodies identified on a 1:50,000 map or have a width greater than 1.0 meter will have a minimum no harvest buffer zone of 30m. In any instance, when field conditions require, additional buffer distance may be applied. Consensus was reached among local planning team members that the following exceptions should apply to domestic harvesting in buffers:

- some dead trees may be harvested
- some blow-downs can be salvaged
- special building materials (i.e. boat timbers) may be harvested provided good utilization is practiced

These activities will require prior approval from District staff, and will be closely monitored and subjected to review by the local planning team on an annual basis. Modifications to these practices may be recommended as required.

Black spruce, the common fuelwood species in FMD20, will account for 90% of the domestic fuelwood harvest. The remaining volume, balsam fir (*Abies balsamea*), will be sawn in local sawmills.

| Operating Area       |                            |        | Estimated Number of<br>Permits |            | Estimated Volume |          |          |
|----------------------|----------------------------|--------|--------------------------------|------------|------------------|----------|----------|
| Number               | Name                       | Tenure | Total<br>Area (ha)             | Commercial | Domestic         | Softwood | Hardwood |
| 20-2015-2019-CC20501 | Cartwright                 | Crown  | 26,255                         | 0          | 80               | 1,840    | 0        |
| 20-2015-2019-CC20502 | Paradise River             | Crown  | 9,750                          | 0          | 10               | 230      | 0        |
| 20-2015-2019-CC20503 | North River                | Crown  | 1,202                          | 0          | 5                | 115      | 0        |
| 20-2015-2019-CC20504 | Dove Brook                 | Crown  | 12,019                         | 0          | 5                | 115      | 0        |
| 20-2015-2019-CC20505 | Black Tickle               | Crown  | 30,150                         | 0          | 20               | 460      | 0        |
| 20-2015-2019-CC20506 | White Hills                | Crown  | 109                            | 0          | 20               | 460      | 0        |
| 20-2015-2019-CC20507 | Table Bay                  | Crown  | 15,881                         | 0          | 20               | 460      | 0        |
| 20-2015-2019-CC20508 | Bill Learning<br>Pond      | Crown  | 4,081                          | 4          | 20               | 1,260    | 0        |
|                      | Total 99,447 4 180 4,940 0 |        |                                |            |                  |          |          |

| Table 6.2 | Proposed domestic harvest activity 2015-2019 |
|-----------|--|
|-----------|--|

#### 6.2 Silvicutlure

Harvested stands (or portions of harvested stands) that are not regenerating will be scheduled for planting up to 100 ha per year (500 ha/5yr). The planted species will be determined on a site specific basis but will be highly dependent on the pre-disturbance stand structure.

Research will focus on silviculture techniques that will enhance natural regeneration. Potential projects include:

Forest Management District 20

- (1) Retention of groups of seed trees.
- (2) Modification of harvesting patterns.
- (3) Investigation of various site preparation techniques.
- (4) Species trials
- (5) Past plantation assessment

A species trial within an old burn area, with poor to medium soils is proposed for the District. The project will be approximately 5 ha. in size, and will contain 5-7 different conifer species, depending on seedling availability at the time of planting. The trial will consist of approximately 100 seedlings per species, with 150-200 pine surrounding the trail to provide a wind break. It's possible that the windrow will be planted first, and the rest in the following years, to give the pine some time to establish.

## 6.3 Forest Access

Approximately 14.2 kilometers in total of Crown and operator built primary access road has been proposed for this planning period (Table 6.3). The current forest access road system originates from the DND access road, which connects the community of Cartwright to the North Warning Radar Site located on the White Hills. Proposed road construction will be an extension of our forest access road system. This access will be required to maintain the proposed harvest schedule if large scale commercial operations are identified.

The location of the proposed primary road construction activity is illustrated on the 1:50,000 cover type and 1:50,000 topographic maps provided in the appended maps (Appendix IV). This road network will potentially provide access to approximately 182,000  $m^3$  (NCV) during the first four years of this plan. All roads constructed by the Department will be of class C-2 standard (Appendix VI).

| Operati     | Operating Area |                | Length | Water C  | rossings |
|-------------|----------------|----------------|--------|----------|----------|
| Name        | Number         | Reconstruction | (km)   | Culverts | Bridges  |
| Cartwright  | CC20007 to     | Construction   | 4.2    | 1        |          |
| Forest      | CC20010        |                |        |          |          |
| Access Road |                |                |        |          |          |
|             | CC20011 to     | Construction   | 10.0   | 3        |          |
|             | CC20016        |                |        |          |          |

Table 6.3Proposed primary access road construction and water crossings 2015-2019.

# 6.4 Forest Protection

## 6.4.1 Fire

Large fires have not been common in District 20 in recent years. Wildfire, however, is documented as a natural occurrence in the Labrador Region. Large fires have occurred in Southern Labrador (Port Hope Simpson); therefore an effective fire suppression program is necessary to ensure that losses to fire are minimized. Fires, which pose no threat to life,

property or commercial resources, will be allowed to burn. The priority fire suppression zones within Labrador are outlined in the appended maps (Appendix IV).

The District Office in Cartwright currently has staff and equipment to provide initial suppression attacks. Two seasonal fire protection staff is stationed in Cartwright from mid-May to September, complemented by three permanent District staff, all trained in forest fire suppression. The office is manned from 1200 to 1900 hours daily. After regular hours, the District Fire Duty Officer is responsible for receiving fire reports and dispatching staff and equipment. The Forest Management Centre located in North West River, assists in coordinating air support (tanker, helicopter) and can provide additional staff and equipment as required.

#### 6.4.2 Insects and Disease

In addition to fire suppression, resource protection will focus on maintaining ecosystem health from forest insect damage. Recently a Hemlock Looper (*Lambdina fiscellaria*) outbreak has caused extensive damage to balsam fir – black spruce forest throughout neighboring District 21. This is the first known outbreak of Hemlock Looper in Labrador. Small localized areas with severe damage have been identified in District 20 in the past.

Over mature stands increase the risk of insect and /or disease outbreaks. The five year harvest schedule targets oldest stands first in an attempt to reduce the potential risk for such outbreaks and also reduce the risk of major forest fires. Harvesting alone is not enough to control the population. Silviculture will focus on planting harvested sites with less susceptible species such as spruce. At the planning meetings stakeholders were made aware of the seriousness of this outbreak and our control options. No stakeholders raised concerns over treatment. Crews from the Insect and Disease branch at Headquarters in Corner Brook, with input from District staff, will monitor insect populations through aerial and ground reconnaissance. Information collected will assist managers in the development of adequate forest protection measures that can be presented to the local public for input and approval.

The Department and other organizations may be undertaking a number of studies to examine the affects and impact of a Hemlock Looper outbreak in the region. Researching the outbreak in Labrador is particularly of interest as it relates to the effects of climate change on forested ecosystems in northern areas. The current circumstances provide the opportunity to investigate and improve existing knowledge and fill information gaps to better monitor, forecast and manage Hemlock Looper outbreaks.

#### 6.4.3 Windthrow

In the event that the district experiences an excessive amount of windthrow, salvage areas will be considered and identified for both commercial and domestic harvesting. If required, amendments to the plan will be made to cover this activity.

#### 6.4.4 Surveys

Surveys are important management tools that are necessary in order to evaluate past action and provide data on which to base future management decisions. A number of surveys are scheduled for this upcoming planning period subject to adequate staffing and budgets.

Proposed harvesting areas will be surveyed for sensitive habitats such as the presence of raptor nesting sites, critical spawning areas and presence of aquatic furbearers. Detailed harvest sensitivity surveys (slope, groundwater condition, soil texture) may also be conducted to identify areas with high compaction and soil erosion hazard potential. A trial comparing the amount of coarse woody debris before and after logging may also be initiated.

Surveys will be conducted on areas that have been harvested in order to determine the quantity and quality of natural regeneration as per the Regeneration Assessment Procedures for Newfoundland and Labrador. Areas will normally be surveyed three to five years after harvesting to allow sufficient time for seedlings to establish.

Problems with improper utilization will be addressed through regular monitoring and enforcement by District Conservation Officers. Formal surveys, defined by Newfoundland & Labrador Forest Service, will also be carried out in order to obtain baseline data or to resolve disputes.

While these surveys are necessary to measure the immediate impact of activities on the ecosystem, mechanisms to monitor change over the long term are also necessary. During the summer of 2001 approximately 30 PSP (permanent sample plots) were established in District 20 by the inventory branch of DNR. These permanent sample plots will be an important component of long term monitoring. A five to ten year measurement cycle is expected in District 20. In addition to obtaining growth and yield information, data pertaining to site, coarse woody debris and the presence of small mammals and songbirds will be recorded and monitored over time. After two cycles of measurement, growth trends can be observed and preliminary data analyzed. More measurements are required to ensure that more representative results are obtained. These results will prove helpful in future planning period.

These surveys, as defined in the Ground Disturbance Survey Guidelines developed by the Newfoundland and Labrador Forest Service, will be conducted following harvesting activities to ensure compliance with the site disturbance and erosions sections of the Environmental Protection Guidelines.

# 6.5 Activities in Protected Public Water Supply Areas

There will be no commercial or domestic harvesting scheduled or permitted in either of the protected water supply areas. Furthermore, these protected areas will be identified on domestic maps supplied to harvesters and identified and enforced as no cutting areas.

# 6.6 Information and Education

Public awareness and education is a high priority for the Department in District 20. Educating the public on best management practices is necessary and has proven beneficial. Staff will

take part in several activities to ensure good communication and relations between the Department and communities, such activities include visiting the local schools for presentations, career fairs, forestry and wildlife week and to judge science fairs. Some promotional materials will be distributed during special occasions. Throughout the life of this plan we hope to build on the success of these activities.

# 7.0 PAST PLANNING ACTIVITIES

The previous five year forest management plan (2010-2014) was an overall success. Activities remained consistent over each year of the planning period. The underlying management objective was to support the sustainable development of the forest ecosystem ensuring the general well-being of all resources for present and future generations. The fundamental objective of this was to provide maximum social and economic benefits from the forest ecosystem, while maintaining its integrity at all spatial scales.

# 7.1 Harvesting

## 7.1.1 Commercial Activity

The annual allowable cut  $(100,000 \text{ m}^3)$  from the mid 1990's to early 2000 was recognized as an opportunity for commercial development. As a result the Sandwich Bay Timber Ltd. began operations in 1994 and by the fall of 1996 had shipped two barge loads of pulpwood, totaling 9795 m<sup>3</sup> (solid) to the Abitibi-Price mill located in Stephenville. Shortly after this operation ceased the Cottles Island Lumber Company began its commercial operation in Cartwright. The operation lasted for four months and approximately 7000 m<sup>3</sup> of timber was harvested. The majority of this timber was shipped the next summer and fall, via barge, to their mill located in Summerford, NL, for processing with plans to commission a sawmill in Cartwright the following year. These plans later fell through.

The forest industry in District 20 has remained relatively stable in the past five years. Commercial operations have remained minimal. Over the past five year planning period approximately 1,031 m<sup>3</sup> have been harvested from an available allocation of 125,000 m<sup>3</sup> (Table 7.1). The lack of commercial operations has decreased other forestry related activities including road construction and silviculture. Commercial harvest levels will remain consistent in the immediate future until viable markets for lower quality fiber (pulpwood, fuel wood, bioenergy materials etc.) or value added products are identified. The current global market conditions have created a difficult environment for growth but overall there is a positive outlook for the future. This is mainly due to the interest and dedication of many stakeholders and the Department.

|     | strict<br>20 | t Core |            | <b>Operational (Available)</b> |       |     | Non-<br>AAC<br>wood |      |       |  |
|-----|--------------|--------|------------|--------------------------------|-------|-----|---------------------|------|-------|--|
|     |              | AAC    | Commercial | Deviation                      | Total | AAC | Comm.               | Dev. | Total |  |
| Sof | 2014         | 25000  | N/A        | N/A                            |       |     |                     |      |       |  |
| Š   | 2013         | 25000  | 365        | 98,947                         |       |     |                     |      |       |  |

|          | strict<br>20 | Core   |            | <b>Operational (Available)</b> |       |     | Non-<br>AAC<br>wood |      |       |  |
|----------|--------------|--------|------------|--------------------------------|-------|-----|---------------------|------|-------|--|
|          |              | AAC    | Commercial | Deviation                      | Total | AAC | Comm.               | Dev. | Total |  |
|          | 2012         | 25000  | 284        | 74,312                         |       |     |                     |      |       |  |
|          | 2011         | 25000  | 205        | 49,596                         |       |     |                     |      |       |  |
|          | 2010         | 25000  | 199        | 24,801                         |       |     |                     |      |       |  |
| Sub      | -            | 125000 | 1053       | 98,947                         |       |     |                     |      |       |  |
| Tot      | al           |        |            |                                |       |     |                     |      |       |  |
| q        | 2014         | 0      | N/A        | N/A                            |       |     |                     |      |       |  |
| 00       | 2013         | 0      | N/A        | N/A                            |       |     |                     |      |       |  |
| Hardwood | 2012         | 0      | N/A        | N/A                            |       |     |                     |      |       |  |
| lar      | 2011         | 0      | N/A        | N/A                            |       |     |                     |      |       |  |
| Ħ        | 2010         | 0      | N/A        | N/A                            |       |     |                     |      |       |  |
| Sub      | -            | 0      | N/A        | N/A                            |       |     |                     |      |       |  |
| Tot      | al           |        |            |                                |       |     |                     |      |       |  |
| Т        | otal         |        | 1053       | 98,947                         |       |     |                     |      |       |  |

Table 7.1Commercial harvest summary 2010-2014.

#### 7.1.2 Domestic Activity

Domestic harvesting has remained consistent in the past five year period. The number of domestic permits issued averaged around 166 per year (@ 23 m<sup>3</sup> per permit). Fuel prices were relatively high over the past five years and as a result residents of communities in the District depended on fuelwood for home heating. Over the past five year period domestic harvesting has accounted for approximately 11,600 m<sup>3</sup> (Table 7.2).

| Opera   | Operating Area |        |                 |                   |          |          |
|---------|----------------|--------|-----------------|-------------------|----------|----------|
| Number  | Name           | Tenure | Total Area (ha) | Number of Permits | Softwood | Hardwood |
| D-20-01 | Cartwright     | Crown  | 26,255          | 399               | 9177     | 0        |
| D-20-02 | Paradise River | Crown  | 9,750           | 28                | 644      | 0        |
| D-20-03 | North River    | Crown  | 1,202           | 3                 | 69       | 0        |
| D-20-04 | Dove Brook     | Crown  | 12,019          | 1                 | 23       | 0        |
| D-20-05 | Black Tickle   | Crown  | 30,150          | 73                | 1679     | 0        |
| Total   |                |        | 79,376          | 504               | 11592    | 0        |

Table 7.2Domestic harvest summary 2010-2014

The majority of domestic harvesting occurred near the communities of Cartwright, Paradise River, and Reeds Brook (by residents of Black Tickle)(Appendix IV).

# 7.2 Silviculture

Silviculture has been limited because of a lack of large scale disturbance (harvesting or natural disturbance). As a result, there were no planting projects conducted during 2010-2014.

## 7.3 Forest Access

The majority of road that exists in the district was constructed in 1987 by the Department of National Defense (DND) to provide access to the radar site located on White Hills, 24 kilometers southeast of Cartwright. From this road system, the Department of Natural Resources (DNR) has constructed approximately 8.5 km of class C-2 primary forest access road to accommodate commercial operations. In the past five years there was no new construction of road however there was grading and alder removal from approximately 9km of the existing road network along with some light maintenance work.

# 7.4 Natural Disturbances

# 7.4.1 Fire

Several forest fires were reported during the past five years. However majority of these fires were small and required minimal suppression efforts. Majority of fires in the district was the result of lightning strikes. All fires were contained by District staff from Cartwright, as well as staff from Port Hope Simpson, Red Bay, and North West River, and required water bomber and/or helicopter support from Goose Bay.

# 7.4.2 Insects

The levels of Hemlock Looper have dropped significantly since 2009, when the last area was treated for this insect. There has been spruce budworm damage reported in the Happy Valley-Goose Bay area, but no signs of this insect are evident in this district at this time. Crews from the Insect and Disease section at headquarters in Corner Brook, and local staff, will monitor insect populations through aerial and ground reconnaissance work.

# 8.0 RESEARCH

# 8.1 Research Initiatives

All stakeholders including DNR acknowledge the information gap, which exists in Labrador. Currently, little to no research has been conducted in the immediate area making management decisions cumbersome. In consultation with stakeholders, subject to funding, DNR plans to initiate several smaller research projects over the next five year period. These projects will provide relevant site specific information, which can be used, for management decisions and processes during the next planning period. These projects will be developed with input from the regional ecologist.

Another important monitoring mechanism that is required under the current management planning process is the preparation of annual work schedules. These plans will be subject to review by the planning team and the general public. This will provide an opportunity for stakeholders to evaluate the plan progress and recommend necessary changes.

## 8.2 Environmental Management System

The Province has initiated the implementation of the ISO 14001 environmental management system within crown lands of the Province. By doing so, the Department can demonstrate control and measure the impacts of programs and activities on the environment, with a goal to continue to minimize harmful effects, and improve environmental performance.

ISO 14001 is a series of internationally recognized standards on environmental management. It provides a structured framework for the development of an environmental management system (EMS) and a supporting audit program, which can be integrated within the existing legislation and policies of an organization. There are many anticipated benefits in following the ISO 14001 EMS model. Some include:

- 1. Improved awareness of the key environmental issues.
- 2. An increase in the effectiveness of operations.
- 3. Improved forest management.
- 4. Improve relationships between Industry, Governments and Aboriginal Peoples.
- 5. Improved market advantages.
- 6. Improved ability to meet compliance with environmental regulations.
- 7. Improved public image.

The EMS will apply to all forest management activities and to all Department of Natural Resources (DNR) employees, commercial permit holders, research institutions and contractors carrying out regulated forest management activities within the Province. Activities would include; commercial timber harvesting, forest access road construction and maintenance, loading and transportation or wood and silviculture.

The application of the EMS will ensure that all activities implemented in the district are following the same set of guidelines to ensure protection of the environment. It also ensures that reporting and monitoring will be conducted by the same set of guidelines and done on a regular basis. Overall the EMS will ensure further compliance of the cultural, ecological and economic objectives identified in this plan.

The ISO 14001 EMS requires a lengthy information gathering and review period which was initiated during the last planning period. It also requires a third party external audit for assessment and registration along with internal annual audits. Audits consist of documentation review, site visits and communications with employees. The third party external auditor will make a final decision on performance. It is possible that crown forests in the Province will be under the ISO 14001 EMS during this planning period (2015-2019).

# 8.3 Forest Certification

Following the implementation of the EMS, forest certification will be explored for the district and Province. Forest certification is a voluntary standard, or tool, audited by a third-party for forest managers who wish to improve their planning and practices by implementing measures or standards that go beyond regulations by considering ecological, social and economic values (www.certificationcanada.org). Certification is the best practical tool available that allows for the monitoring of applied criteria and indicators to ensure sustainability (Kneeshaw *et al*, 2000).

In Canada, there are three major forest certification systems:

- 1. Canadian Standards Association (CAN/CSA Z809)
- 2. Sustainable Forestry Initiative Program (SFI)
- 3. Forest Stewardship Council (FSC)

While the choice of which certification scheme will be explored for the Province has not been made, the benefits and costs associated with applying for and implementing forest certification in the district are still being evaluated.

# 9.0 PLAN ADMINISTRATION

# 9.1 Monitoring

A public monitoring committee will be established in the district during the implementation phase of the five year plan. The adaptive management approach will afford the opportunity for participants to continually improve the plan and set the stage for the next planning period.

Further refinement of the sixteen proposed commercial harvest blocks outlined in this plan will be administered through the development of an annual work schedule by January 1st of each year and will be made available to the planning team. In addition, a past annual report will be completed after March 31 of each year.

Finally, District Conservation Officers will routinely monitor harvesting, road construction and silviculture operations. This will ensure that activities are being carried out in a manner consistent with various legislation, guidelines and the objectives of the five year plan. Labrador

# 9.2 Amendments

Due to the dynamic nature of forest activities, amendments are often required because of changes in the forest, operational realities, imposition of addition requirements or guidelines, or some other unforeseen circumstance. These changes to the five year operating plan must be submitted as amendments and approved before they are implemented. There are two types of

possible amendments for this plan, one that can be approved internally by the Newfoundland Forest Service and one that must be submitted to the Environmental Assessment Division for public review. Changes to this plan can be approved by the Newfoundland Forest Service if they are:

- 1. within one kilometer of an operating area described in the five year operating plan, an additional area for timber harvesting that is, in total, not more than 50 hectares in each year of the plan.
- 2. within a forest management district, additional areas for silviculture treatment of not more that 20 percent of the total operating area described in the five year operating plan over the five year term of the plan.
- 3. within an operating area described in the five year operating plan, not more than one kilometer, in total, of new primary forest access road in addition to existing and proposed primary forest access road in each year of the plan.
- 4. adjacent to an operating area described in the five year operating plan, not more than half a kilometer, in total, of new primary forest access road in each year of that plan.

Changes that are not covered by the above must be submitted for Environmental Assessment (EA) in the form of an amendment to the five year operating plan. Once approved through EA the amendment still has to be approved by the Ecosystem Management Division of the Forest Service however. Amendments requiring submission through EA will be reviewed by the planning team. Other amendments may also be reviewed by the monitoring committee if the District Manager deems that they represent a significant change to the plan.

# LITERATURE CITED

- Damman, A.W.H.1979: The role of vegetation analysis in land classification. The Forestry Chronicle 55.
- Department of Natural Resources, 2014. Ecoregions of Labrador. Website: http://www.nr.gov.nl. ca/forestry/maps/eco\_lab.stm.
- Schwartz, F.A. 1997. Historical resources overview assessment of Forest Management District 19 and 20, south central Labrador, 67 pp.
- Smith, D.M., B.C. Larson, M.K. Kelty and P.M. Ashton. 1997. The practice of silviculture: applied forest ecology. 9<sup>th</sup> ed. John Wiley & Sons Inc. Toronto.
- USDA (United States Department of Agriculture Forest Service). 1990. Silvics of North America Vol. 1 Softwoods. USDA Handbook No. 654. Washington, DC.
- Wiken, E. 1986: Terrestrial Ecozones of Canada. Ecological Land Classification Series, No. 19.

# **APPENDIX** I

#### Planning Team Members and Correspondents

The following is a list of participants who have attended sessions since the planning process began in 2009.

| Name               | Community         | Representation                          |
|--------------------|-------------------|---|
| Bird, Cecil        | Cartwright        | Public Member                           |
| Boudreau, Robert   | Cartwright        | Town Council Member                     |
| Cabot, George      | Cartwright        | Commercial Operator                     |
| Davis, Doris       | Cartwright        | Public Member                           |
| Davis, Lewis       | Cartwright        | Public Member                           |
| Dyson, Charlotte   | Cartwright        | Southern Aurora Development Association |
| Earle, Dorothy     | Port Hope Simpson | Southern Aurora Development Association |
| Elson, Kirby       | Cartwright        | Fisherman                               |
| Elson, Tony        | Cartwright        | Public Member, Junior Rangers           |
| Fequet, Mike       | Cartwright        | DNR                                     |
| Glode, Jason       | Cartwright        | DNR                                     |
| Jennings, Darren   | HV–GB             | DNR                                     |
| Lethbridge, Dwight | Cartwright        | Town Mayor (Acting)                     |
| Lethbridge, Norman | Cartwright        | Public Member, outfitter                |
| Lewis, Richard     | Cartwright        | NunatKavut representative               |
| Martin, John       | Cartwright        | Public Member                           |
| Mesher, Howard     | Cartwright        | Commercial Operator                     |
| Michelin, Steve    | HV-GB             | DNR                                     |
| Morris, Preston    | Cartwright        | DNR                                     |
| Notley, Roxanne    | Port Hope Simpson | Southern Aurora Development Association |
| Pardy, Judy        | Cartwright        | Public Member                           |
| Phillips, Frank    | HV-GB             | DNR                                     |
| Roberts, Wade      | Cartwright        | Public Member                           |
| Sinclair, Josh     | Cartwright        | DNR                                     |
| Tremblet, Shirley  | Cartwright        | Public Member                           |
| Worthman, Harry    | Cartwright        | DNR                                     |

In February of 2014 the planning process for District 20 was re-initiated in the Cartwright area. From this time until July 2014, two sessions were held with participants to discuss outstanding forestry issues relating to the District 20 five year operating plan. An initial meeting was held to discuss the draft document and receive feedback then a second meeting to discuss proposed changes. The meetings were facilitated by Craig Coady (District Ecosystem Manager (A)) and Tanya Schlossek (Regional Ecosystem Planner). Every effort was made to ensure representation by all stakeholders. Topics discussed included:

- Domestic hunting and trapping
- Cabin development
- Waterway access/ public access
- Local resource access
- Harvesting methods clear cutting
- Ecosystem health general
- Buffer widths
- Protected areas
- Endangered species
- Rotation age
- AAC calculation poor sites
- Research
- Local opportunities sawmilling and harvesting
- Mealy Mountain National Park Study Area
- Forest industry
- Community consultation
- TLH development Phase III
- Hemlock Looper Control

# **APPENDIX II**

#### Annual allowable cut results

#### AAC (m3/year) = <u>Net Commercial Forest Area (ha)</u> X <u>Rotation Age (yrs)</u> Net Merchantable Volume (m3) Hectare

#### Where:

- Net **Commercial Forest Area** is the net landbase of commercial forest.
- **Rotation Age** is the time period (in years) required to establish and grow trees to a condition of maturity following a disturbance.
- **Net Merchantable Volume** is the expected merchantable volume on a specified landbase taking into account losses for fire, waste and retention.

| The commercial rolest and Determination |           |                  |  |  |  |  |
|---|-----------|------------------|--|--|--|--|
| Landbase                                | Area (ha) | Swd. Volume (m3) |  |  |  |  |
| Total Area (1992 inventory)             | 612,337   | 23,928,973       |  |  |  |  |
| Total Area (southside management area)  | 174,640   | 9,005,661        |  |  |  |  |
| Productive Forest                       | 50,933    | 6,899,254        |  |  |  |  |
| Commercial Forest                       | 50,125    | 6,882,947        |  |  |  |  |
| Un-alienated Commercial Forest          | 38,612    | 5,330,052        |  |  |  |  |
| Net Commercial Forest                   | 32,820    | 4,530,544        |  |  |  |  |

#### **Net Commercial Forest Area Determination**

1 .1 .

Definitions and assumptions:

| Productive Forest | Stands that are capable of producing 35 m3/yr at rotation.  |
|-------------------|---|
| Commercial Forest | Stands (bF, bS, wS, sH) that contain a minimum softwood volume of 88 $m^{3}/ha$ . Height class 3 and all 3P stands are not considered commercial        |
| Commercial Forest | Stands (bF, bS, wS, sH) that contain a minimum softwood volume of 88 m <sup>3</sup> /ha. Height class 3 and all 3P stands are not considered commercial |

1 1

*Un-alienated* Isolated stands and sensitive areas were not included in the AAC calculations.

21

*Net Comm. Forest* Total commercial forest with a 15% reduction applied to account for buffers, stands located on slopes >30% and other sensitive areas requiring protection.

#### Rotation Age

Rotation age is the age at which the mean annual increment of merchantable volume reaches its peak and yields the most volume per unit area per year. Normal yield tables show that rotation age increases as site quality decreases. They also show that the corresponding merchantable volume and mean annual increment decrease greatly from good to poor sites (USDA 1990).

Averages for black spruce stands of three site classes in the boreal forest of Canada are as follows:

|                     | Good | Medium | Poor |
|---------------------|------|--------|------|
| Rotation Age (yrs)  | 95   | 113    | 132  |
| Merchantable Volume | 218  | 160    | 101  |
| $(m^3/yr)$          |      |        |      |
| Mean Annual         | 2.3  | 1.4    | 0.8  |
| Increment (m3/ha)   |      |        |      |

Approximately 78% or more of the area in District 20 are black spruce stands. The proportion of site classes of forest stands is approximately 47% poor, 47% medium and 6% good. The average gross merchantable volume is approximately 140 m3/ha. Considering these figures a best estimation of the rotation age for District 20 is **120 years**.

#### **Net Merchantable Volume Determination**

The forest cover inventory used to derive the described landbase measures softwood and hardwood volumes per hectare of forestland. Analysis of 1:12,500 scale aerial photos identified height, species, age and productivity of the landbase. Ground truthing plots were used to verify this information and furthermore the resulting inventory has specific volume/hectare values for all forest cover types.

During the landbase net-down exercise the Commercial Volume and the commercial land base area are determined. The Gross volume/hectare is found by using the following formula:

#### Gross Volume/ Hectare = <u>Net Commercial Volume</u> Net Commercial Area

This number (Gross Volume/hectare) is further refined to account for retention, waste and natural disturbances. This number, referred to as the **Net Commercial Volume**, is then used in the AAC calculation. The expected net downs for district 20 were applied to account for the following losses:

| Cull*                  | 10% |
|------------------------|-----|
| <b>Residual Stands</b> | 6%  |
| Harvesting Losses      | 3%  |
| Fire                   | 1%  |
| Total                  | 20% |

\* Due to lack of previous large scale harvesting operations, the exact percentage of cull in District 20 is unknown. Harvesting operations in the area will determine this percentage over time. Consideration will be given to recalculate the AAC if cull percentage difference is found to be greater than 5 % in the first year.

Estimations of the operable landbase and volume estimations for the Southside operating area are shown below.

|                | Gross Volume<br>(m <sup>3</sup> ) | Gross Area (ha) | Commercial<br>Volume (m <sup>3</sup> ) | Commercial<br>Landbase Area (ha) |
|----------------|-----------------------------------|-----------------|--|----------------------------------|
| Southside Area | 9,005,661                         | 174,640         | 4,530,544                              | 32,820                           |

| Gross Volume/ Hectare | = | <u>Commercial Volume</u><br>Commercial Area |
|-----------------------|---|---|
|                       | = | <u>4530544 m<sup>3</sup></u><br>32820 ha    |
|                       | = | 138.04 m <sup>3</sup> /ha                   |
| Net Volume/Hectare    | = | $138.04 m^3/ha - 20\%$                      |
|                       | = | 110 m <sup>3</sup> /ha                      |

#### **AAC Calculation**

| AAC (m3/year) | = <u>Net Commercial Forest Area (ha)</u> X <u>Ne</u><br>Rotation Age (yrs)                          | X <u>Net Commercial Volume (m<sup>3</sup>)</u><br>Hectare |  |
|---------------|---|---|--|
|               | $= \underline{32820 \text{ ha}}_{120 \text{ years}} X \underline{110 \text{ m}^3}_{\text{hectare}}$ |   |  |
|               | = 30,085 m3/year  |   |  |

**APPENDIX III** 



# **DEPARTMENT OF NATURAL RESOURCES**

# FORESTRY SERVICES BRANCH

# **2013 ENVIRONMENTAL PROTECTION GUIDELINES**

# FOR FORESTRY OPERATIONS IN NEWFOUNDLAND AND LABRADOR

## **TABLE OF CONTENTS**

| FORWORD   | 4  |
|---|----|
| 1.0 HARVESTING GUIDELINES                         | 5  |
| 1.1 Planning of Operations                        | 5  |
| 1.1.1 Permits Required                            | 5  |
| 1.1.2 Consultation Required                       | 5  |
| 1.1.3 Planning                                    | 6  |
| 1.1.4 Nutrient Poor Sites                         | 6  |
| 1.2 Conduct of Operations                         | 6  |
| 1.2.1 Minimizing Erosion and Disturbance          | 6  |
| 1.2.2 Archaeological Find                         | 8  |
| 1.2.3 Timing of Operations                        | 8  |
| 1.2.4 Leaving Buffers and Wildlife Trees          | 8  |
| 1.2.5 Petroleum Products                          | 9  |
| 1.2.6 Clean Up of Site                            | 10 |
| 2.0 FOREST ACCESS ROAD GUIDELINES                 | 10 |
| 2.1 Planning of Roads                             | 10 |
| 2.1.1 Permits Required                            | 10 |
| 2.1.2 Areas to Avoid                              | 10 |
| 2.1.3 Waterbody Crossings                         | 11 |
| 2.1.4 Burrow Pits and Quarries                    | 11 |
| 2.1.5 Wildlife Values                             | 11 |
| 2.1.6 Road Access                                 | 12 |
| 2.1.7 Decommissioning Roads                       | 12 |
| 2.2 Construction and Decommissioning Roads        | 12 |
| 2.2.1 Road Construction                           | 12 |
| 2.2.2 Pits and Quarry Activity                    | 13 |
| 2.2.3 Working near Waterbodies and In-Stream Work | 13 |
| 2.2.4 Archaeological Find                         | 15 |
| 2.2.5 Petroleum Products                          | 15 |
| 2.2.6 Winter Roads                                | 15 |
| 2.2.7 Decommissioning Roads                       | 15 |
| 3.0 SILVICULTURAL GUIDELINES                      | 16 |
| 3.1 Planning of Silviculture                      | 16 |
| 3.1.1 Permits Required                            | 16 |
| 3.2 Conduct of Silviculture Operations            | 16 |
| 3.2.1 Preventing Erosion                          | 16 |
| 3.2.2 Protection of Waterbodies                   | 16 |
| 3.2.3 Placement of Windthrows                     | 17 |
| 3.2.4 Trees Left for Wildlife and Other Values    | 17 |
| 3.2.5 Timing of Silviculture                      | 17 |
| 3.2.6 Archaeological Find                         | 17 |
| 3.2.7 Fuels and Petroleum Products                | 17 |
| 3.2.8 Scarification Method                        | 17 |
| 3.2.9 Choice of Species to Plant                  | 17 |
| 4.0 FOREST PROTECTION GUIDELINES                  | 18 |

| 4.1 Planning for the Application of Pesticides          | 18 |
|---|----|
| 4.1.1 Regulation of Pesticides                          |    |
| 4.1.2 Licenses Required                                 | 18 |
| 4.2 Conduct of Operations                               | 18 |
| 4.2.1 Pesticides to be Used                             | 18 |
| 5.0 GUIDELINES FOR FORESTRY OPERATIONS WITHIN PROTECTED | 19 |
| WATER SUPPLY AREAS                                      |    |
| 5.1 Conduct of Operations                               | 19 |
| 5.1.1 Map of the Operating Area                         | 19 |
| 5.1.2 Prevention of Erosion                             | 20 |
| 5.1.3 Buffer Zones                                      | 20 |
| 5.1.4 Petroleum Products                                | 20 |
| 5.1.5 Structures Prohibited in Water Supply Areas       | 21 |
| 5.1.6 Reporting Water Quality Problems                  | 21 |
|   |    |

## LIST OF APPENDICES

Appendix I: Relevant Links

#### FORWORD

The 2013 Environmental Protection Guidelines for Forestry Operations in Newfoundland and Labrador is an updated version of the guidelines prepared in 1998 and has been developed through a consultative process with provincial Forest Managers and Planners, as well as other resource managers and stakeholders in the province. The Guidelines are intended to be stand level, on-the-ground guidelines to be used by Forest Managers and operators to ensure sustainable use of the forest resource without degrading the environment. More specifically, the Guidelines are designed to prevent and control degradation of soil, water, and vegetation and thus maintain healthy forest ecosystems.

The Guidelines set out sound and practical measures and are rooted in the best available scientific information. To ensure the incorporation of new research findings and technologies, the Guidelines will be reviewed periodically and adjusted to reflect any new ideas.

To facilitate use, the Guidelines are structured by forestry activity and include separate sections on harvesting, road construction, silviculture, forest protection, and operations within protected water supply areas. Each of these sections is sub-divided into a Planning section and a Conduct of Operations section and each list all the guidelines relevant to carrying out this activity.

These Guidelines will accompany Corner Brook Pulp and Paper's annual Certificate of Managed Land and will also be associated with the issuance of commercial cutting permits. Compliance with these guidelines will be monitored by Departmental staff.

These Environmental Protection Guidelines will complement the Newfoundland and Labrador Forest Service Planning Guidelines. Broader, landscape level issues will be addressed in the Department's new 20 Year Sustainable Forest Management Strategy. The recent revisions to the environmental protection guidelines, planning guidelines and provincial strategy will ensure that forestry activities in the province are carried out in an ecologically sound and sustainable manner.

The Department of Natural Resources (DNR) will continue to use science as a basis for refining and implementing sustainable forest policies and practices in the province. In particular, the development of these Environmental Protection Guidelines will continue to be an evolving process within which DNR will incorporate the best available information about forest ecosystems and sustainable forest management concepts in a timely fashion - through adaptive management and other innovative, scientific approaches.

#### **1.0 HARVESTING GUIDELINES**

#### **1.1 Planning of Operations**

#### **1.1.1 Permits Required**

1. When temporary water crossings are required to facilitate travel of harvesting equipment, the location and type of all water crossings must be submitted to the Department of Environment and Conservation (DEC). A permit is required from Water Resources Management Division of DEC, for any water identified on the latest 1:50,000 topographic maps. Appropriate protection (permit and Letter of Advice) is still required for streams greater than 1.0 m in width (at its narrowest point from the high water mark) not found on the 1:50,000 topographic maps. The intent of these measures is to safeguard water quality and fish habitat.

2. All waste disposal sites require a valid permit under the *Environmental Protection Act*. Application for approval can be made by contacting the nearest Government Services Centre.

3. Timber harvesting is considered a development under the *Urban and Rural Planning Act* and, when this activity is proposed within a municipal planning area boundary or within 400 meters of a protected road, a development permit is required from Service NL, before any activity takes place.

#### **1.1.2 Consultation Required**

1. The Parks and Natural Areas Division (PNAD) of Department of Environment and Conservation will be consulted during the preparation of each District five-year operating plan. Where harvesting is proposed within one kilometer of an ecological reserve, wilderness reserve, provincial park or proposed reserve, PNAD will be expected to identify/discuss any concerns during the planning consultation process. Also, access roads will not be located within 500 m of the boundary of an ecological reserve, wilderness reserve, provincial park or proposed reserve, without first consulting PNAD.

2. The Sustainable Development & Strategic Science (SDSS) of Department of Environment and Conservation will be consulted on timber harvesting within woodland caribou habitat during the preparation of each District five-year operating plan

3. Rare and/or listed flora will be protected through mitigative measures, in consultation with the Wildlife Division (WD) of Department of Environment and Conservation.

4. Where specific forest cover is a requirement for the management of moose or other wildlife species, such areas will be identified by the Wildlife Division.

5. The impacts of forest operations on Newfoundland marten (hereafter referred to as marten) have been an ongoing issue. Until provincial guidelines are developed for marten habitat, forestry activities within known marten recovery areas will require consultation with the Wildlife Division, during the preparation of five-year operating plans.

6. During the preparation of five-year operating plans, areas identified as "Sensitive Wildlife Areas" require consultation with the Wildlife Division.

7. The Historic Resources Division will be contacted during the preparation of the five-year operating plans to determine the location of historic resources and appropriate mitigation measures.

#### 1.1.3 Planning

Planning forest operations for both Industry and Crown may include, but is not limited to:

- (i) boundaries of protected public water supplies (if applicable)
- (ii) existing and proposed access roads
- (iii) general location of extraction trails and landing locations
- (iv) areas sensitive to erosion
- (v) buffer zones around water bodies
- (vi) location of approved stream crossings
- (vii) location of fuel storage
- (viii) sensitive wildlife areas as shown in the five-year operating plan.
- (ix) sensitive fish habitat (e.g., salmonid spawning and rearing areas) identified in consultation with DFO.

#### **1.1.4 Nutrient Poor Sites**

If deemed necessary to harvest nutrient poor sites (e.g., those typed as Poor or Scrub on the Provincial Forest Inventory forest type maps), all efforts will be made to ensure such sites are regenerated in a timely manner.

## **1.2 Conduct of Operations**

#### **1.2.1 Minimizing Erosion and Disturbance**

1. When extraction trails and winter roads are to be constructed, soil disturbance and impacts on water bodies are to be minimized. The operator will use culverts and/or temporary bridges, depending on site conditions, in order to minimize erosion and sedimentation, avoid restricting stream-flow, and ensure fish passage in fish-bearing streams. Erosion control measures (e.g., laying down brush mats and the construction of diversion ditches for water run-off) are to be maintained while an extraction trail is in use. The trail is to be left in an environmentally acceptable condition thereafter. All temporary crossings are to be removed at the end of the operating season. As well, when an extraction trail is located on steep ground and is no longer in use, cut-off ditches and push-lanes must be created. The frequency of these is to be determined by the District Manager.

2. No more than 6 % of the forested floor within the harvested land base of an operating area can be disturbed by equipment (i.e., mineral soil exposure). In situations where specific operating areas require more than 6 % disturbance to capture available timber, the operator is required to obtain approval and then rehabilitate (i.e., leave the area in a condition suitable for successful forest regeneration and growth) the area to reduce the total net disturbance to

the 6 % maximum. Disturbance is defined as per the Ground Disturbance Survey Guidelines developed by the NL Forest Service.

3. Heavy equipment and machinery are not permitted in any waterbody, on a wetland or a bog (unless frozen) without a permit from Water Resources Management Division the Department of Environment and Conservation and without contacting the DFO Area Habitat Biologist.

4. In areas prone to erosion and silting:

- (i) use high floatation tires or similar devices which reduce ground pressure
- (ii) conduct winter logging (i.e., harvest during winter), or
- (iii) place slash on extraction trails if conventional equipment is operating in an area.

5. Any forestry operation that directly or indirectly results in sediment entering a waterbody must be dealt with immediately by notifying DFO's Area Habitat Biologist and /or the District Manager within 24 hours.

6. Woody material of any kind (trees, slash, sawdust, slabs, etc.) is not permitted to enter a waterbody. Depositing woody material on ice within the high water floodplain of any waterbody is also prohibited.

7. To minimize potential for erosion and sedimentation, temporary waterbody crossings shall:

- (i) have stable approaches
- (ii) be at right angles, wherever possible, to the waterbody
- (iii) be located where channels are well defined, unobstructed, and straight
- (iv) be at a narrow point along the waterbody
- (v) allow room for direct gentle approaches wherever possible

8. Extraction trails and landings shall not be established within 20 metres of a waterbody.

#### 1.2.2 Archaeological Find

When an archaeological site or artifact is found, the *Historical Resources Act* requires that all development temporarily cease in the area and the discovery be reported to the Provincial Archaeology Office (709-729-2462). The Provincial Archaeology Office will respond immediately and will have assessment requirements and/or mitigation measures in place within seven days as agreed to by the Provincial Archaeology Office and the operator. Forestry activity can then continue.

#### **1.2.3 Timing of Operations**

1. Harvesting is not permitted within woodland caribou calving and post-calving areas from May 15 - July 31. Calving areas will be identified by WD during the 5 year planning process.

2. Harvest scheduling may be modified during the migration of wildlife (e.g., caribou, waterfowl) and during temporary wildlife concentrations. Areas of concern and mitigation measures will be identify as part of the 5 year planning process.

#### **1.2.4 Leaving Buffers and Wildlife Trees**

1. A 20-metre, no harvesting activity buffer zone shall be established around all water bodies that are identified on the latest 1:50,000 topographic maps and along streams greater than 1.0 metre in width that do not appear on the maps. Where the slope is greater than 30% there shall be a no-harvest buffer of 20 m + (1.5 x % slope). All equipment or machinery is prohibited from entering waterbodies; thus, structures must be created to cross over such waterbodies for the protection of aquatic habitat. Every reasonable effort will be made to identify intermittent streams and they will be subject to this buffer requirement.

The District Manager must adjust the specified buffer requirements in the following circumstances:

- (i) the no harvesting activity buffer can exceed the 20 meters for sensitive fish habitat (e.g., salmonid spawning habitat).
- (ii) a 50-metre, no harvesting activity buffer will be maintained around known black bear denning sites (winter) or those encountered during harvesting. These den sites must be reported to the Wildlife Division.
- (iii) no forestry activity is to occur within 800 metres of an active bald eagle nest or osprey nest during the nesting season (March 15 to July 31) and 200 metres during the remainder of the year. For other raptor species,like hawks, falcons, and owls) no forestry activity is to occur within 160 metres of a known nest at any time of the year. The location of any raptor nest site must be reported to the Wildlife Division.
- (iv) all hardwoods within 30 metres of an active beaver lodge are to be left standing.
- a minimum 50-metre, no-cut, buffer will be maintained from the high water mark in Sensitive Wildlife Areas for waterfowl including breeding, moulting and staging areas. These sites will be identified by the Canadian Wildlife Service (CWS) and/or the Wildlife Division.

2. A minimum average of 10 snags (i.e., standing dead trees) or other suitable living trees per hectare shall be left individually or as small clumps on sites identified as habitat for wildlife (i.e., nesting and perching sites for birds, den sites for particular wildlife species, etc..). Preference should be given to the largest trees (i.e., standing dead trees or live hardwoods). Research has shown that larger diameter snags are more valuable (last longer and contribute more to the biomass pool) than smaller diameter snags. Consequently, the trees retained should be ones which are from the dominant or co-dominate portion of the stand and be left in a fairly evenly distributed manner.

#### **1.2.5 Petroleum Products**

1. In the event of a spill and/or leak of petroleum products, the owner and/or the operator must make every effort to first, contain, and second, clean up the spill. Spills in excess of 70 liters, and <u>all leaks</u> must be reported by calling the following spill report line:

#### Environmental Emergencies Spill Report Line Canadian Coast Guard 1-(709) 772 – 2083 collect or 1-(800) 563-9089

In this province, spills and leaks must be remediated in accordance with the *Guidance Document for the Management of Impacted Sites* prepared by Pollution Prevention Division of DEC. (see Appendix I)

2. No heavy equipment or machinery is to be refueled, serviced, or washed within 30 metres of a waterbody. Gasoline or lubricant depots must be placed at least 100 metres from the nearest waterbody. All fuel-storage tanks (including GEEP tanks) must be registered with Service NL and installed in accordance with the *Storage and Handling of Gasoline and Associated Products Regulations, 2003* as amended, under the *Environmental Protection Act*.

3. Used oil storage, handling and disposal is to comply with the *Used Oil Control Regulations*, NLR, 82/02 under the *Environmental Protection Act* 

4. Above ground storage tanks shall be surrounded by a dyke. The dyked area will contain not less than 110% of the capacity of the tank. The base and walls of the dyke shall have an impermeable lining of clay, concrete, solid masonry or other material, designed, constructed and maintained to be liquid tight to a permeability of  $25L/m^2/d$ . There shall be a method to eliminate water accumulations inside the dyke. Construction and installation standards are clearly listed in section 27 of the *Storage and Handling of Gasoline and Associated Products Regulations*, 2003 as amended, under the *Environmental Protection Act*.

5. Contaminated soil or snow must be disposed of at an approved treatment facility.

#### **1.2.6 Clean Up of Site**

Waste material is to be disposed of at an approved waste disposal site with the prior permission of the owner/operator. Prior to disposal it must be contained in a manner not to attract wildlife. All equipment and waste materials are to be removed from the operating area when operations are completed.

#### 2.0 FOREST ACCESS ROADS GUIDELINES

#### **2.1 Planning of Roads**

#### **2.1.1 Permits Required**

1. Any alteration within 15 metres of a natural waterbody (i.e. any water identified on the latest 1:50,000 topographic map) or development within a protected public water supply area, will require prior approval by the Water Resources Management Division of the DEC. (For alteration of a waterbody, a permit is required under Section 48 of the *Water Resources Act*, SNL 2002 cW-4.01. For any development in a protected public water supply area a permit is required under Section 39(6) of the *Water Resources Act*, SNL 2002 cW-4.01.) Alteration of

a waterbody may include culvert installations, stream crossings (temporary or permanent), outfalls, infilling; or bridge, dam, and wharf construction. A Letter of Advice is also required from DFO for any alterations. Appropriate protection (permit and Letter of Advice) is still required for streams greater than 1.0 m in width not found on the 1:50,000 topographic map.

2. In addition to approvals from Water Resources Management Division and DFO, approvals are also required for culverts, bridges and abutments on navigable waters (any waterbody capable of being navigated by floating vessels of any description for the purpose of transportation, commerce or recreation. This includes both inland and coastal waters) from Transport Canada.

3. Resource road construction or any forestry activity is considered a development under the *Urban and Rural Planning Act*. Where this activity occurs within a planning area boundary or within 400 metres of a protected road, a development permit is required from Service NL before any activity takes place.

#### 2.1.2 Areas to Avoid

Forest access roads, borrow pits, and quarries shall, wherever possible:

- (i) deltas, floodplains or fluvial wetlands
- (ii) terrain with high potential for erosion
- (iii) known sensitive wildlife areas such as:
  - caribou areas (calving, post calving, migrations routes, rutting areas, and winter areas)
  - waterfowl areas (nesting and staging areas)
  - raptor nest sites
  - species at risk habitat, rare flora or fauna habitat, and other unique habitats as determined by qualified authorities
- (iv) known sensitive fish habitat areas such as spawning and rearing grounds
- (v) historically significant areas such as archaeological sites
- (vi) existing reserves such as parks (municipal, provincial, national), wilderness areas, ecological reserves and wildlife reserves
- (vii) riparian buffer areas

#### 2.1.3 Waterbody Crossings

Waterbody crossings shall:

- (i) have stable approaches
- (ii) be at right angles, wherever possible, to the waterbody
- (iii) be located where channels are well defined, unobstructed, and straight
- (iv) be at a narrow point along the waterbody
- (v) allow room for direct gentle approaches wherever possible

#### 2.1.4 Burrow Pits and Quarries

With respect to borrow pits and quarries, the operator shall wherever possible, avoid:

- (i) minimize the number of new borrow areas opened for construction and/or maintenance
- (ii) use existing borrow pits whenever practical
- (iii) be in possession of a valid quarry permit from the Mineral Lands Division, DNR, for borrow pits outside resources roads right of way, prior to aggregate extraction activities as per the *Quarry Materials Act*.
- (iv) not locate borrow pits and quarries in sensitive areas as identified by planning processes

#### 2.1.5 Wildlife Values

1. Wherever possible, forest access roads shall not obstruct wildlife movement. The following guidelines should be followed:

- (i) roads should be of low profile (less than 1 m above the surrounding terrain)
- (ii) slash and other debris shall be removed or buried
- (iii) the slope of ditches and road banks shall be minimized

2. Where road construction is to occur around identified waterfowl breeding, moulting and staging areas, mitigating measures will be identified during the 5 year planning process.

#### 2.1.6 Road Access

1. Areas proposed for harvest using winter roads shall not be harvested without an approved reforestation plan.

2. A regeneration survey is required for all forest areas that will be affected by access due to road decommissioning and/or bridge/stream crossing removals. Prior to decommissioning, an approved (i.e. by Silviculture and Research Section of the Forest ecosystem Management Division) reforestation plan is required for all areas that fail to meet the provincial silviculture stocking standards.

#### 2.1.7 Decommissioning Roads

On a site specific basis, roads may be decommissioned. Levels of decommissioning include:

- (i) barring access
- (ii) removal of watercourse crossing(s)
- (iii) restoration of roadway including planting of trees.

Decommissioning is as decided through the planning team process or, under compelling circumstances, as decided by DNR (e.g., emergency closures).

#### **2.2 Construction and Decommissioning of Roads**

#### 2.2.1 Road Construction

1. There shall be no bulldozing or burying of merchantable timber or poor utilization of merchantable softwoods and hardwoods during cutting of road right-of-ways. All merchantable timber shall be utilized and processed.

2. Where brush mat or corduroy is required, sub-merchantable or non-merchantable stems should be used first. In the event that these are not present or sufficient, permission must be obtained from a DNR official prior to merchantable stems being utilized. Stems are to be placed in a "butt to top" alternating fashion for the entire length of the area to be brush matted.

3. All manufacturers' instructions for the proper installation of geotextiles or geogrids must be adhered to.

4. Earth shall be excavated as required to complete earth cuts, ditching, sub-excavation and shall include hauling, handling and disposal as directed. Only with the approval of the Engineer or Inspector may excavation occur outside the limits of the roadway for the purpose of obtaining suitable and/or sufficient material to complete embankments. All holes/pits are to be rehabilitated.

5. Fill materials for road building must not be obtained from any waterbody, from within the floodplain of any waterbody, or within the 30m no-grub zone.

#### 2.2.2 Pits and Quarry Activity

1. Where borrow pit or quarry activity is likely to cause sediment-laden run-off to contaminate a waterbody, sediment control measures such as filter fabric berms or sedimentation ponds are to be installed. Contact is to be made with the DNR official prior to construction where such conditions exist.

2. Overburden or grubbed material pushed off any gravel pit site must be retained in a manner that allows it to be pushed back into the pit after construction and spread in a neat and tidy fashion.

3. Existing pits are to be used, where possible, to minimize the opening of new pits.

4. Borrow pits are to be located at least 50 metres from the nearest waterbody.

#### 2.2.3 Working near Waterbodies and In-stream Work

1. A "no-grub" zone of 30 metres of undisturbed ground vegetation must be maintained around any waterbody crossing to minimize the damage to the lower vegetation and organic cover, thus reducing erosion potential. Gravel for these sections of road, including the bridge approach embankments, must be trucked.

2. Manual clearing at waterbody crossing sites should be used to remove or control vegetation.

3. Trees are to be felled away from all waterbodies. Slash and debris should be piled above the high water mark so that it cannot enter waterbodies during periods of peak flow.

4. Right-of-way widths at waterbody crossings should be kept to a minimum, preferably to the width of the driving surface plus water control features.

5. Unnecessary side casting or backfilling in the vicinity of waterbodies is not permitted. Where topographical constraints dictate that the roadbed must be constructed adjacent to a waterbody, road slope stabilization is to be undertaken at the toe of the fill (an area where active erosion is likely). The placement of large riprap, armour stone or slope stabilization material is recommended in such areas.

6. Take-off ditching should be used on both sides of the road or in conjunction with culverts to divert the ditch flow off into the woods or stable vegetation areas before reaching the waterbody. The ditch itself shall not lead directly into the waterbody.

7. Grades in excess of 10% shall have culverts with baffle/ditch blocks on one end and cutoff ditches every 150 meters along the road. A baffle/ditch block can be constructed from gabion baskets, wooden structures, rock walls, or other approved materials. Unless otherwise specified, the height of the baffle shall be a minimum of one-half the diameter of the culvert requiring the baffle.

8. When working near waterbodies, road building operations causing erosion or siltation are to be suspended during periods of intense rainfall or when soils are saturated.

9. Any forestry operation that directly or indirectly results in sediment and/or turbid water entering a waterbody must be dealt with immediately. See Guideline 1.2.2.5 for further information.

10. Fording of equipment for stream crossing installation is to be kept to a minimum. Equipment activity in water crossing areas is to be kept to a minimum. All work is to be carried out from dry stable areas. Permission for exceptions must be obtained from DFO.

11. Heavy equipment and machinery are not permitted in any waterbody, on a wetland or a bog (unless frozen) without a permit from the DEC and without contacting the DFO Area Habitat Biologist.

12. Exposed mineral soil shall be stabilized during bridge construction and culvert installation.

13. All in-stream work is to be done in the dry and shall consider provision of fish passage.

14. Coffer dams are to be used to separate work areas from the stream when installing bridges or similar structures requiring abutments, or footings.

15. Water pumped from work areas and coffer dams is to be directed into a settling pond or stable vegetation areas.

16. Not more than one-third of the stream width is to be blocked at any one time.

17. The stream banks are to be rehabilitated upon completion and removal of a coffer dam.

18. All culvert bottoms in fish bearing streams; are to be placed below the natural streambed level according to the following criteria: for culverts less than 750mm outside diameter, one-third the diameter of the pipe should be below the streambed; for culverts greater than 750mm outside diameter, a minimum of 300mm below the streambed. The only exception to this would be when bedrock is encountered where it is impossible to embed the culvert and when approval is obtained in advance.

19. In fish-bearing streams;

- (i) culverts having a diameter equal to or exceeding 2000mm should be countersunk a minimum of 15% of the diameter below the streambed elevation,
- (ii) a minimum water depth of 200mm should be provided throughout the culvert length. To maintain this water depth at low flow periods an entrance/downstream pool should be constructed,
- (iii) downstream outlet pools are of particular importance for long culverts or culverts to be installed on steep slopes.

20. In-stream work should be scheduled to avoid potential adverse impacts on spawning activities, egg incubation, spawning habitat and fish migration in consultation with the DFO Area Habitat Biologist.

#### 2.2.4 Archaeological Find

When an archaeological site or artifact is found, the condition in Guideline 1.2.3 will apply.

#### **2.2.5 Petroleum Products**

In the event of a spill and/or leak of petroleum products, see Guideline 1.2.6.1 for further details.

Guidelines 1.2.6.2 to 1.2.6.5 relating to petroleum products also apply in road construction and decommissioning operations.

#### 2.2.6 Winter Roads

As with all season roads, soil disturbance and impacts on waterbodies are to be minimized with winter roads. Culverts or temporary bridges are to be used. Erosion control measures are to be maintained while the winter road is in use and, thereafter, left in an environmentally acceptable condition. All temporary crossings are to be removed at the end of the operating season and an inspection done by a DNR official, engineer or other qualified person to ensure any remediation that may be required is applied.

#### 2.2.7 Decommissioning Roads

1. When roads are decommissioned or barred by gating or ditching or placement of obstacles, appropriate signage warning of any hazardous condition shall be placed in open view.

2. When decommissioning is through removal of watercourse crossings, areas adjacent to former culverts or bridge locations shall be stabilized to reduce potential for erosion. Appropriate signage shall also be placed.

3. When decommissioning roads by replacing soil, overburden and other natural obstacles on former roadway (so as to deny vehicular access and to enable planting in order to restore productive forest on the site), standard precautions such as silt fencing shall be used to prevent entry of silt in waterways.

4. Decommissioning shall not normally be undertaken until all necessary reforestation activities beyond the decommissioning point have taken place.

#### 3.0 SILVICULTURAL GUIDELINES

#### **3.1 Planning of Silviculture**

#### **3.1.1 Permits Required**

Silviculture is considered a development under the *Urban and Rural Planning Act*. Where this activity occurs within a planning area boundary or within 400 metres of a protected road, a development permit is required before any activity takes place.

#### **3.2 Conduct of Silviculture Operations**

#### **3.2.1 Preventing Erosion**

To prevent erosion on sites proposed for row scarification, every effort should be made to follow the contours where slopes exceed 15%. If in such instances scarification has to occur parallel to the slope, the scarified trenches are to be intermittent (i.e., for every 20 m of trench, an un-scarified section 2 m in length should be left).

**3.2.2 Protection of Waterbodies** 

1. Heavy equipment and machinery are not permitted in any waterbody, on a wetland or a bog (unless frozen) without a permit from the DEC and without contacting the DFO Area Habitat Biologist.

2. Any forestry operation that directly or indirectly results in sediment and/or turbid water entering a waterbody must be dealt with immediately. See Guideline 1.2.2.5 for further information.

3. Trees thinned during pre-commercial thinning, diameter limit thinning, commercial thinning or any other silvicultural treatment shall not be felled into waterbodies.

#### **3.2.3 Placement of Windrows**

Where slash is piled into windrows, windrows should be located where slash cannot be washed into streams at peak flooding conditions.

#### **3.2.4 Trees Left for Wildlife and Other Values**

1. There is to be no cutting of white pine.

2. Hardwood species, such as birch, are to be left when encountered in a stand scheduled for thinning where these do not compete with the conifer crop trees. Portions of thinning areas which are pure hardwood may be left unthinned when encountered. In mixed regeneration, various hardwood or softwood species may be favoured in future stand development in accordance with management objectives stated in the approved operating plan for the area.

#### **3.2.5 Timing of Silviculture**

Where possible, silviculture operations are to be reduced/avoided in areas identified by Wildlife Division during the periods of birth and/or hatching.

#### **3.2.6 Archaeological Find**

When an archaeological site or artifact is found, the condition in Guideline 1.2.3 will apply.

#### **3.2.7 Fuels and Petroleum Products**

1. In the event of a spill and/or leak of petroleum products, see Guideline 1.2.6.1 for further details.

2. Guidelines 1.2.6.2 to 1.2.6.5 relating to petroleum products also apply in silviculture operations.

#### **3.2.8 Scarification Method**

Where mechanical site preparation is required, methods selected shall be best suited for preparing the area for planting and for minimizing ground disturbance.

#### **3.2.9** Choice of Species to Plant

In most planting situations, use of native species is preferred; however, judicious planting of non-invasive exotic tree species (such as those species which have been established in the province for decades, or other species which may come under review) may be planted in certain situations.

#### 4.0 FOREST PROTECTION GUIDELINES

#### **4.1 Planning for the Application of Pesticides (Insecticides and Herbicides)**

#### **4.1.1 Regulation of Pesticides**

The use of pesticides is regulated by Health Canada and provincially by the DEC. The federal *Pest Control Products Act* states which products are registered for use in Canada. Hence, any products used must be contained in this list; and the provincial <u>Environmental</u> <u>Protection Act</u>, <u>Pesticide Control Regulations</u> state that you must obtain a license to purchase, sell or handle Commercial or Restricted class pesticides in NL.

#### 4.1.2 Licenses Required

1. To apply pesticides (e.g., insecticides) in the province, two licenses are required from Pollution Control Division, DEC. The first is a Pesticides Operators License which is issued for a specific program and valid for five years. To obtain this the applicant must submit project details including a map of the area to be treated, product to be used, and time of the year to be used. Following the completion of the project, a report must be submitted to DEC. The second license required is a Pesticide Applicators License. To obtain this license, the applicator must complete an exam. Only people in possession of this license may use the pesticide. It is valid for a period of five years.

2. To apply herbicides, the same conditions apply as above. An Operators License must be obtained for the project and is valid for five years. In addition, each member of the crew involved with application of the herbicide must complete an exam and obtain a Pesticide Applicators License.

3. A third program which requires an Operators License and a Pesticide Applicators License is the tree nursery program which may uses pesticides to grow seedlings. Again the same conditions apply.

#### **4.2 Conduct of Operations**

#### 4.2.1 Pesticides Use

Only bio-degradable pesticides will only be used and then only as part of an integrated pest management strategy.

#### **5.0 GUIDELINES FOR FORESTRY OPERATIONS WITHIN PROTECTED PUBLIC** WATER SUPPLY AREAS

The primary function of a Protected Public Water Supply Area is to provide the public with an adequate quantity of safe and good quality water on a permanent basis, to meet its present and future demands. By definition, a Protected Public Water Supply Area means the area of land and water designated as a Protected Public Water Supply Area, for a municipal authority operating a waterworks or using or intending to use a water sources, under Section 39 of the *Water Resources Act*. Any other activity within a Protected Public Water Supply Area is considered secondary and, if permitted, must be strictly regulated and monitored to ensure that the water supply integrity is not threatened and the quality of the water is not impaired.

In Newfoundland and Labrador, forestry operations are permitted in most Protected Public Water Supply Area on a limited and controlled basis provided the proposed operations have

no, or minimal, water quality impairment potential. More specifically, commercial forest harvesting of any more than 10% of the total land area of the Protected Public Water Supply Area, or 10% of the total merchantable timber, whichever is less, in any 12 month permit will not be permitted.

The following permits and approvals are required prior to the beginning of any forestry operations (whether commercial or domestic operations and including road construction, silviculture activities, and harvesting) within a Protected Public Water Supply Area:

- (i) Approval of the Five-year operating plan by the Environmental Assessment Division of DEC,
- (ii) Issuance of a permit under section 39(6) of the *Water Resources Act* which will include consultation with the community involved. Applications for development inside Protected Public Water Supply Area can be obtained from the Water Resources Management Division website (see Appendix I for link).

#### **5.1 Conduct of Operations**

The permits issued to contract harvesters should include the conditions indicated on the section 39 permit. In addition to environmental guidelines specified in sections above, the following will apply in Protected Public Water Supply Areas;

#### **5.1.1 Map of the Operating Area**

The Forest Service or appropriate Company official will provide the operator with a map indicating the harvesting area and the location of no-cut treed buffer zones, and will ensure that the operator is familiar with the boundaries and conditions of the approved detailed plan of operations.

#### **5.1.2 Prevention of Erosion**

In areas sensitive to erosion, depending on the nature and location of the proposed forestry operation, the Water Resources Management Division may not permit the activity to take place. However, where permitted the following mitigating measures should be put in place:

1. In sensitive areas prone to erosion, equipment used must have high flotation tires (e.g., tires generally greater than 85 cm wide) and/or be equipped with TerraTracks, bogie axles or similar devices. Alternatively, the operator is to use cable logging, or harvesting must be rescheduled for the winter when the ground is frozen.

2. Areas which have high potential for erosion and are greater than 30% slope should not be harvested. In such areas where forest cover may have been disturbed by blow down or fire, treatments including salvage (using cable logging, high flotation tires or other approved methods) and site restoration techniques may be considered as part of the detailed plan.

3. Wherever possible, extraction trails should run along contours and avoid wetlands.

4. Use of landings will be minimized. Any approved landing area shall be less than 0.25 ha and located at least 150 metres from PPWSA intake ponds.

#### **5.1.3 Buffer Zones**

No ground disturbance riparian buffer zone requirements in Protected Public Water Supply Areas are as follows:

| Water Body                            | Width of Buffer Zone |
|---------------------------------------|----------------------|
| Intake Pond or Lake or Reservoir      | A minimum 150m       |
| River intake (for a distance of 1000m | A minimum 150m       |
| upstream and 100m downstream)         |                      |
| Main river channel                    | A minimum of 75m     |
| Major tributaries, lakes or ponds     | A minimum of 50m     |
| Other water bodies                    | A minimum of 30m     |

Any deviations will require approval from Water Resources Management Division.

#### **5.1.4 Petroleum Products**

Fuel storage and the operation of fuel storage equipment are regulated by the *Storage and Handling of Gasoline and Associated Products Regulations*, 2003 as amended and the *Heating Oil Storage Tank System Regulations*, 2003 as amended.

In addition to the above regulatory requirements and Sections 1.2.6.1 to 1.2.6.5 the following are to be adhered to;

- (i) If fuel must be stored in the PPWSA, it must be in the least sensitive area and be approved by Water Resources Management Division.
- (ii) Refueling must not take place within 150 metres of an intake pond.
- (iii) All tanks must be located at a minimum distance of 500 metres from any major waterbody.
- (iv) A fuel or oil spill clean-up kit must be kept on site to facilitate any clean-up in the event of a spill. This kit must include absorbent pads, loose absorbent materials such as dried peat, speedy-dry or sawdust, a container such as an empty drum for recovering the fuel or oil, and a containment boom.

#### **5.1.5 Structures Prohibited in Water Supply Areas**

1. Dormitory camps, garages or any other structures are prohibited within a Protected Public Water Supply Area.

2. The establishment of new sawmills is not permitted in Protected Public Water Supply Areas.

#### **5.1.6 Reporting Water Quality Problems**

Any water quality impairment problem should be reported immediately to the Water Resources Management Division.

#### **APPENDIX I: RELEVANT LINKS**

#### **Applications:**

Development Applications in Protected Public Water Supply Areas <a href="http://www.env.gov.nl.ca/env/waterres/regulations/appforms/index.html">http://www.env.gov.nl.ca/env/waterres/regulations/appforms/index.html</a>

#### **Impacted Sites**:

http://www.env.gov.nl.ca/env/env\_protection/ics/guidancedocv.1.01external.pdf

#### Federal Legislation Links:

Canada Fisheries Act http://laws-lois.justice.gc.ca/eng/acts/F-14/index.html

Canada Navigable Waters Protection Act <u>http://laws.justice.gc.ca/eng/acts/N-22/</u>

Canada Species at Risk Act http://www.sararegistry.gc.ca/approach/act/default\_e.cfm#1

#### **Provincial Legislation Links:**

Newfoundland and Labrador Endangered Species Act <u>http://www.assembly.nl.ca/Legislation/sr/statutes/e10-1.htm</u>

Newfoundland and Labrador Environmental Protection Act http://www.assembly.nl.ca/legislation/sr/statutes/e14-2.htm

Newfoundland and Labrador Forestry Act http://www.assembly.nl.ca/legislation/sr/statutes/f23.htm

Newfoundland and Labrador Historical Resources Act <u>http://www.assembly.nl.ca/legislation/sr/tableregulations/tableofregulations\_h04.htm</u>

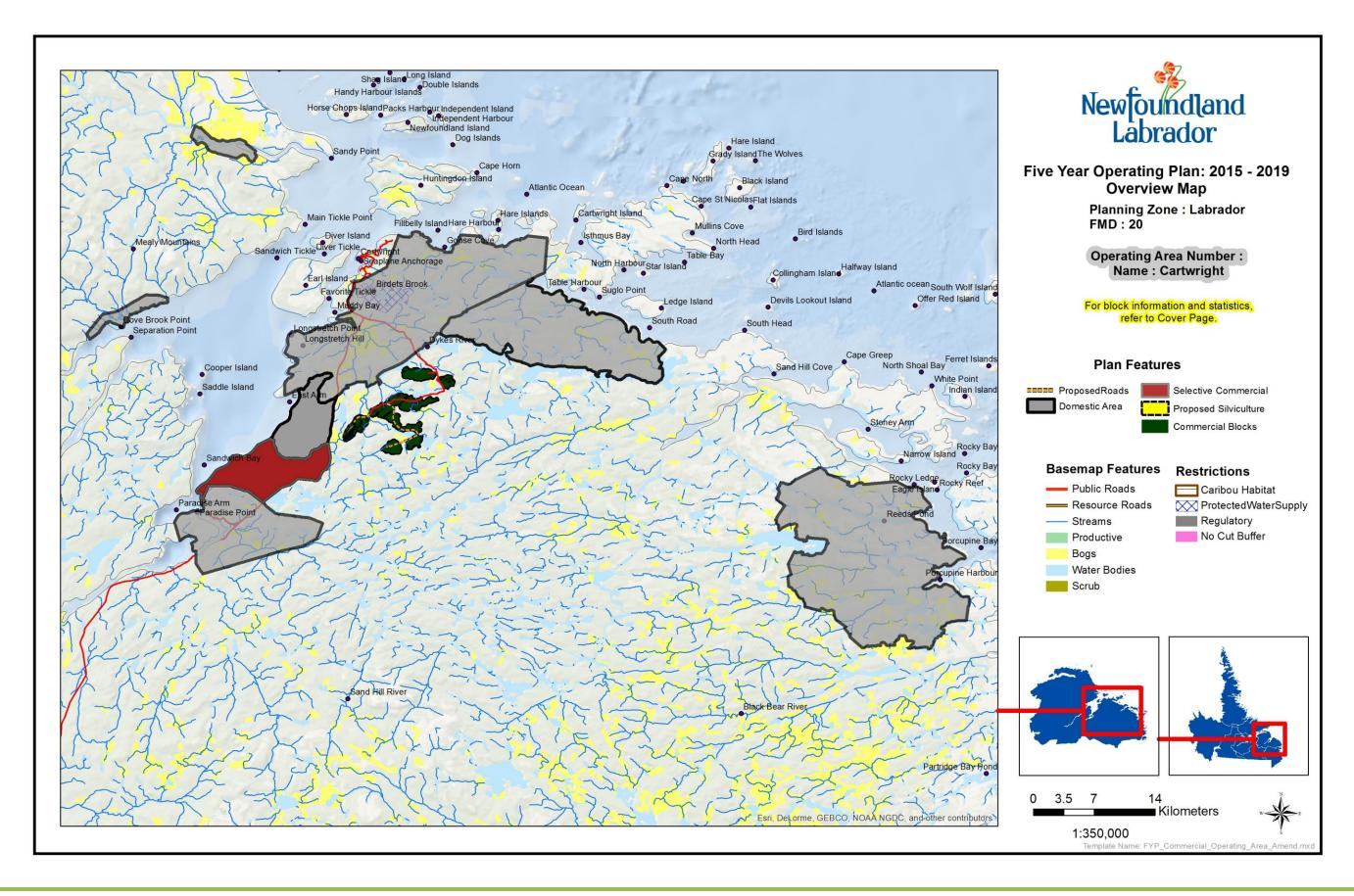
Newfoundland and Labrador Quarry Material Act http://www.assembly.nl.ca/legislation/sr/statutes/q01-1.htm

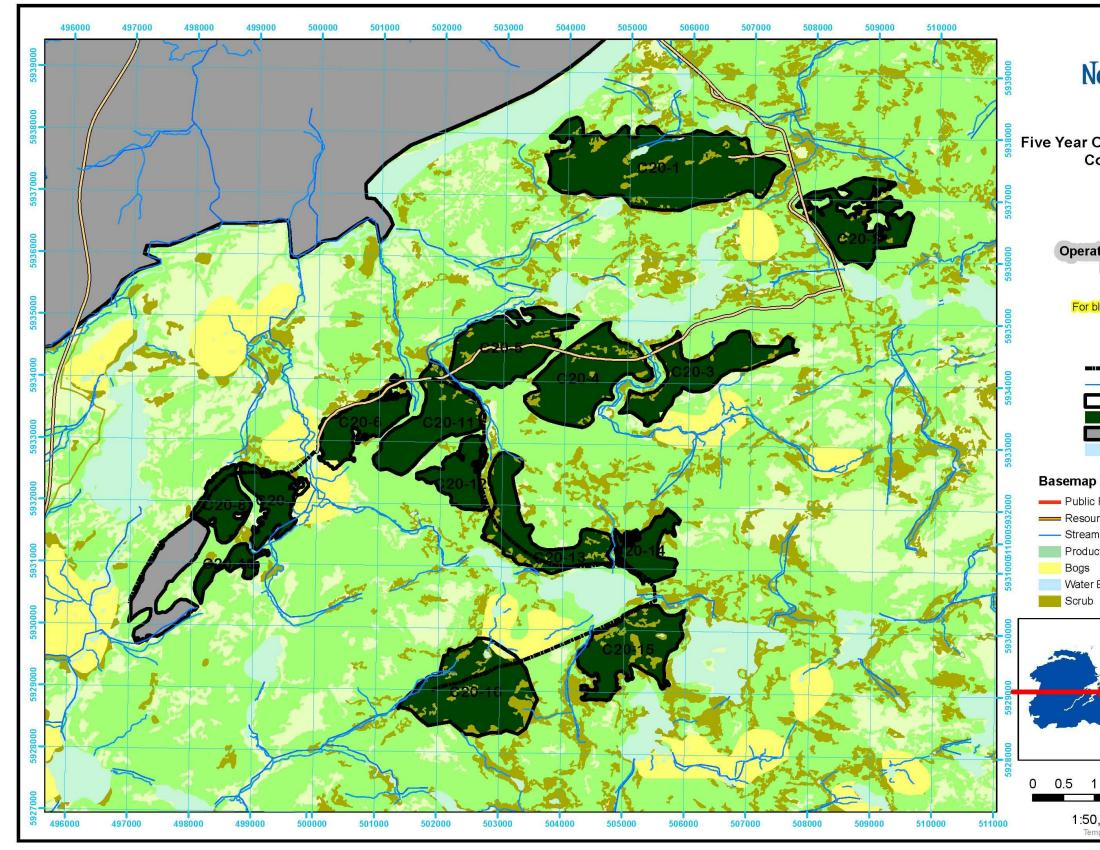
Newfoundland and Labrador Urban and Rural Planning Act <u>http://assembly.nl.ca/Legislation/sr/statutes/u08.htm</u>

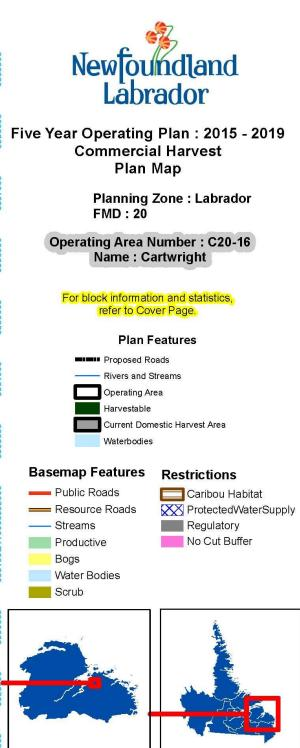
Newfoundland and Labrador Wildlife Act http://www.assembly.nl.ca/Legislation/sr/statutes/w08.htm

# **APPENDIX IV – Proposed Maps**

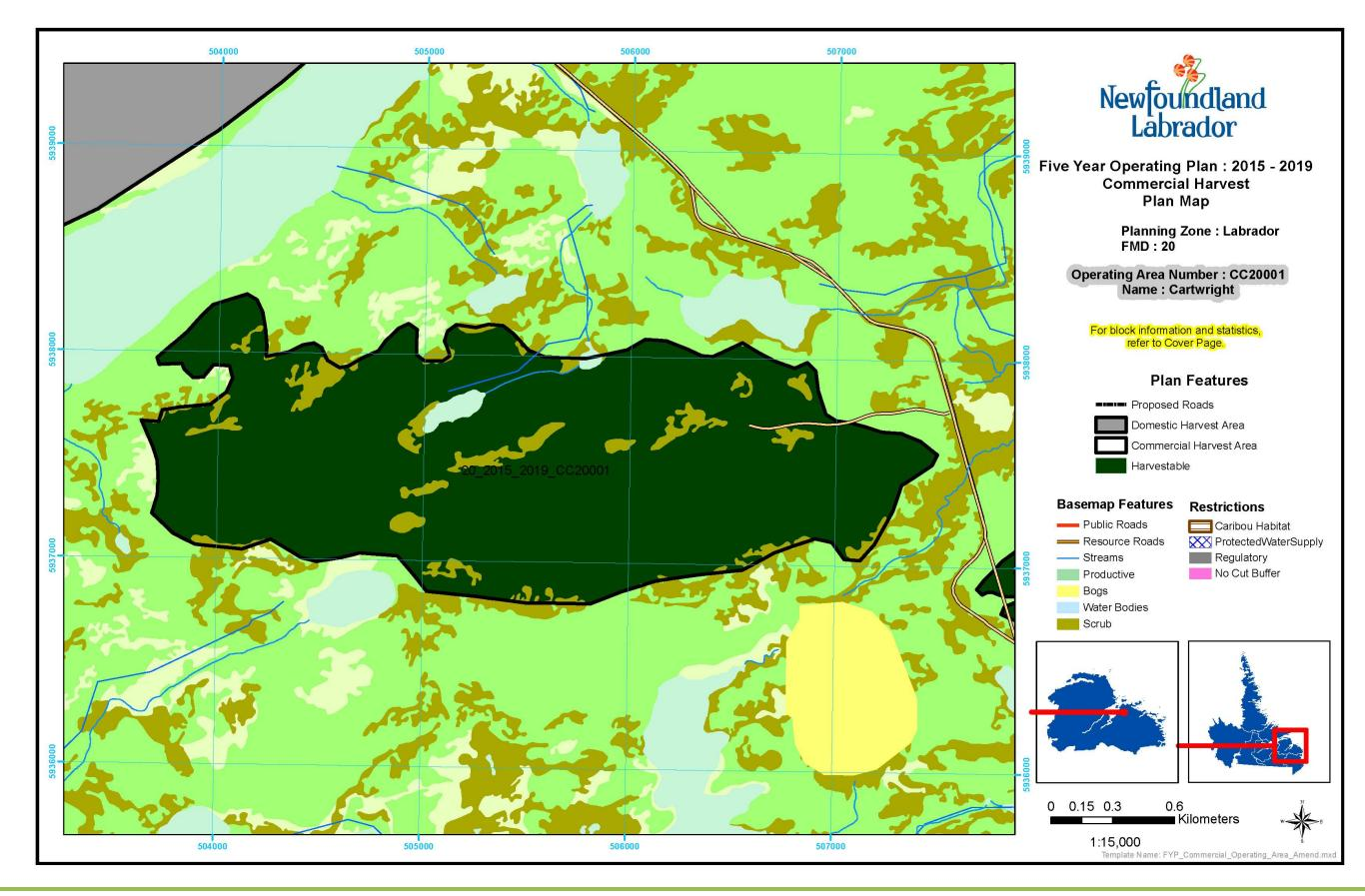
Five Year Planning Maps & Operating Area Sheets

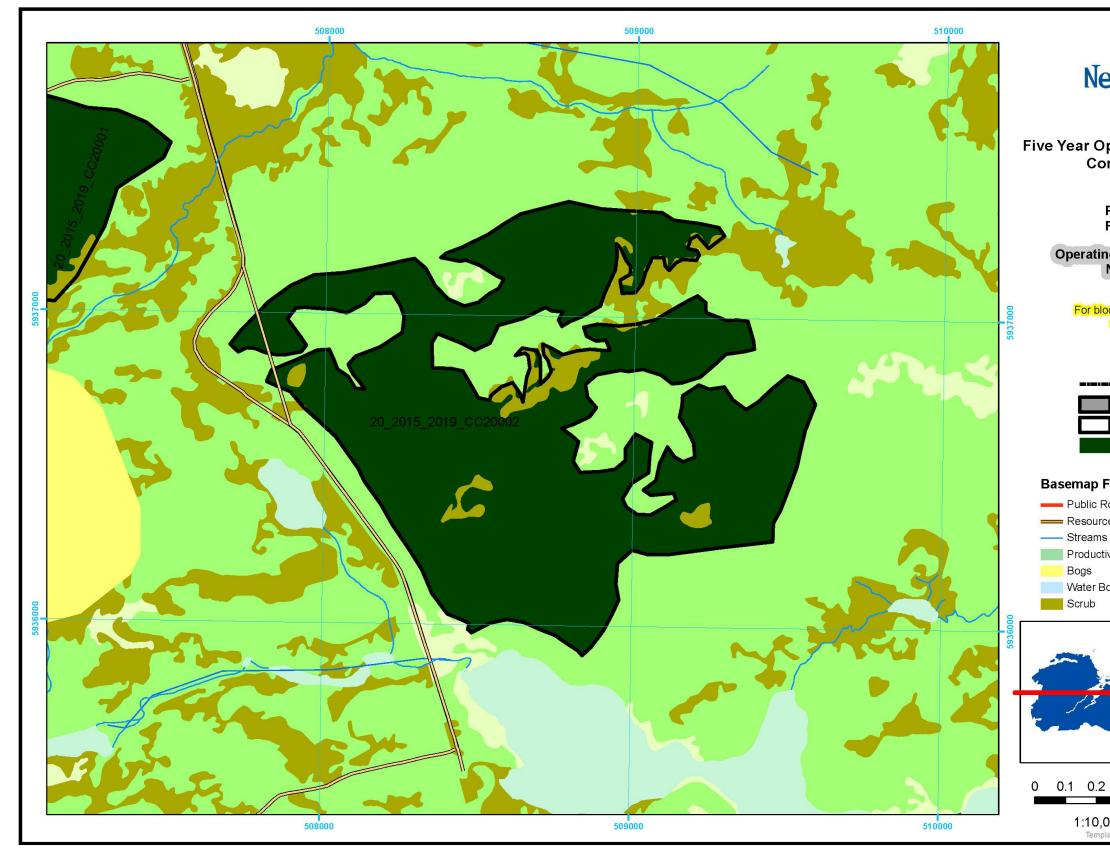






5 1 2 Kilometers

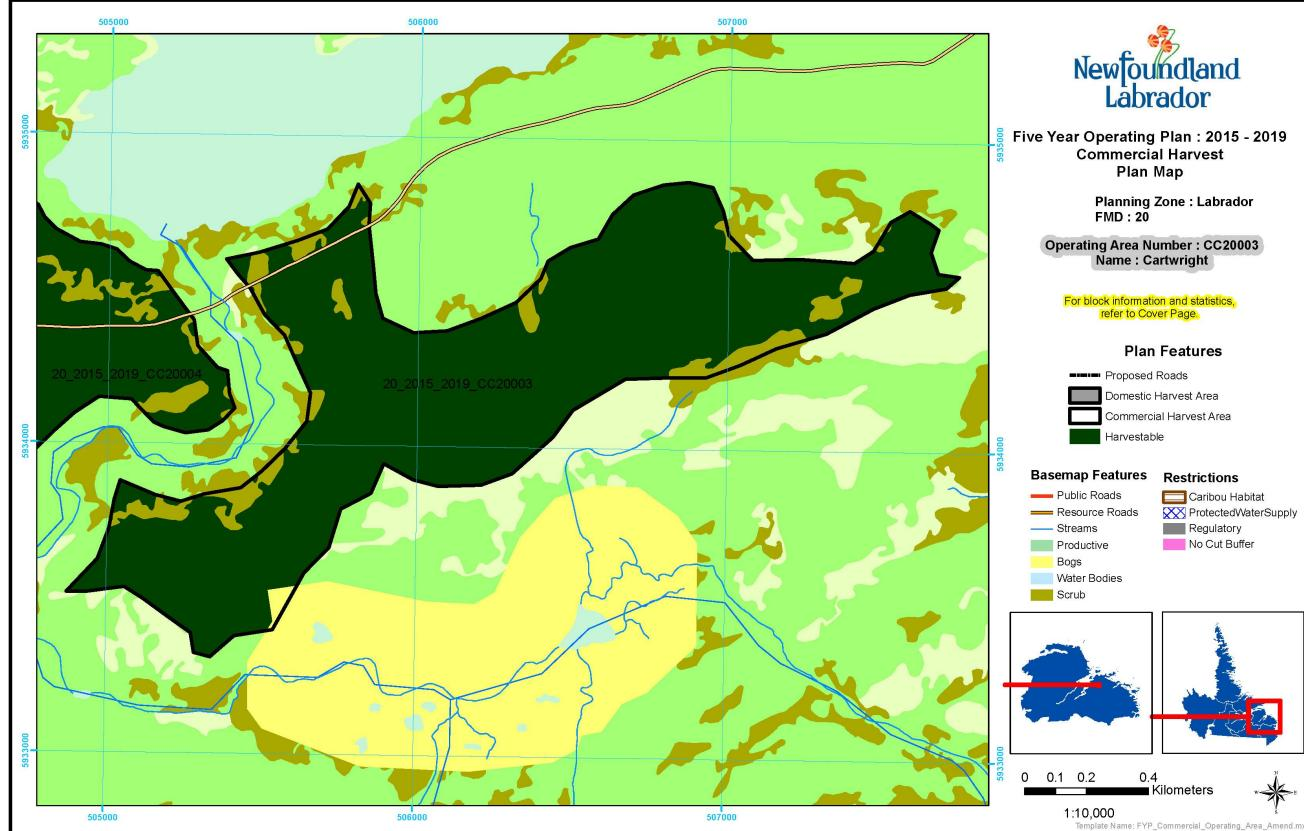


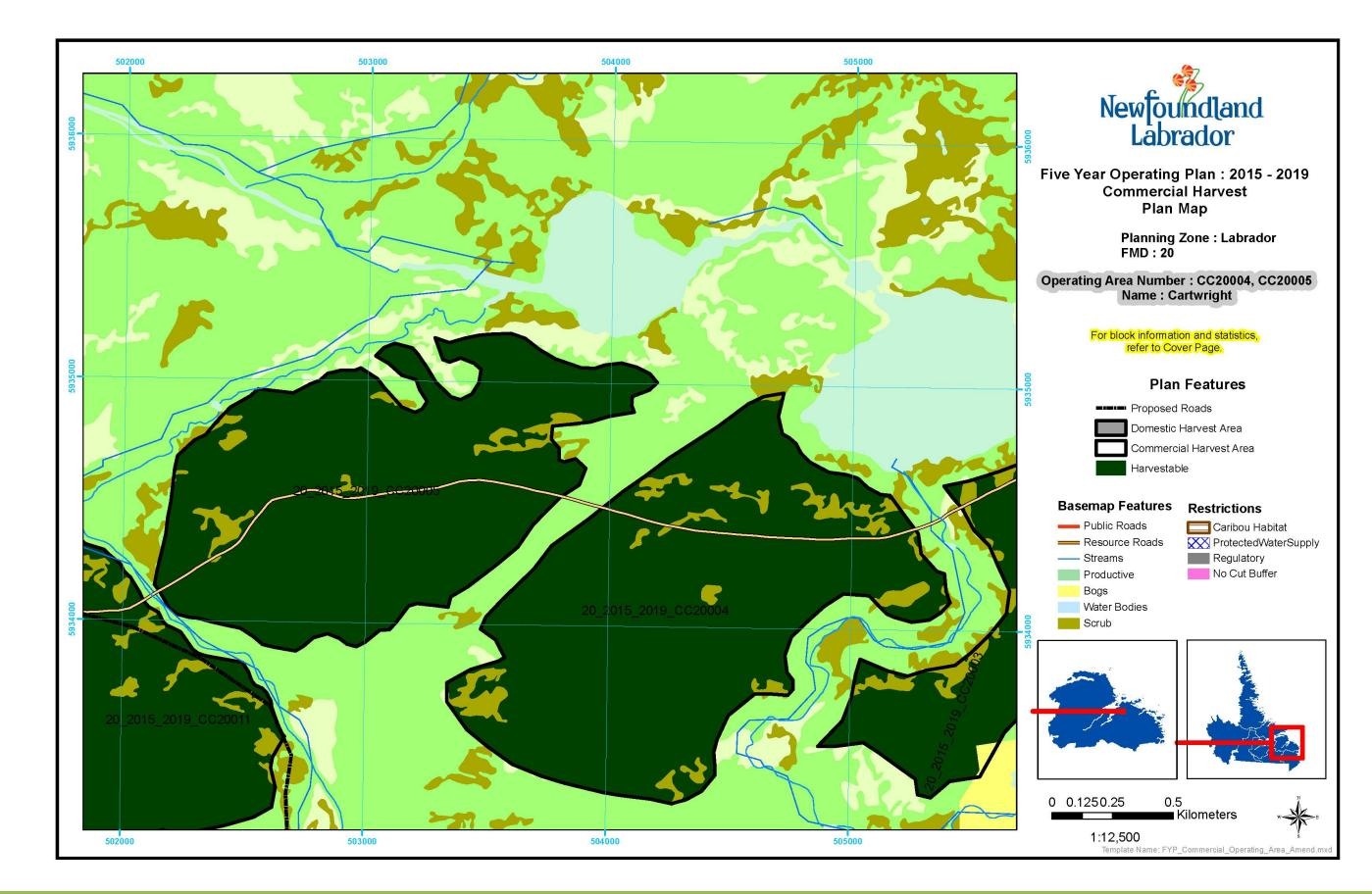


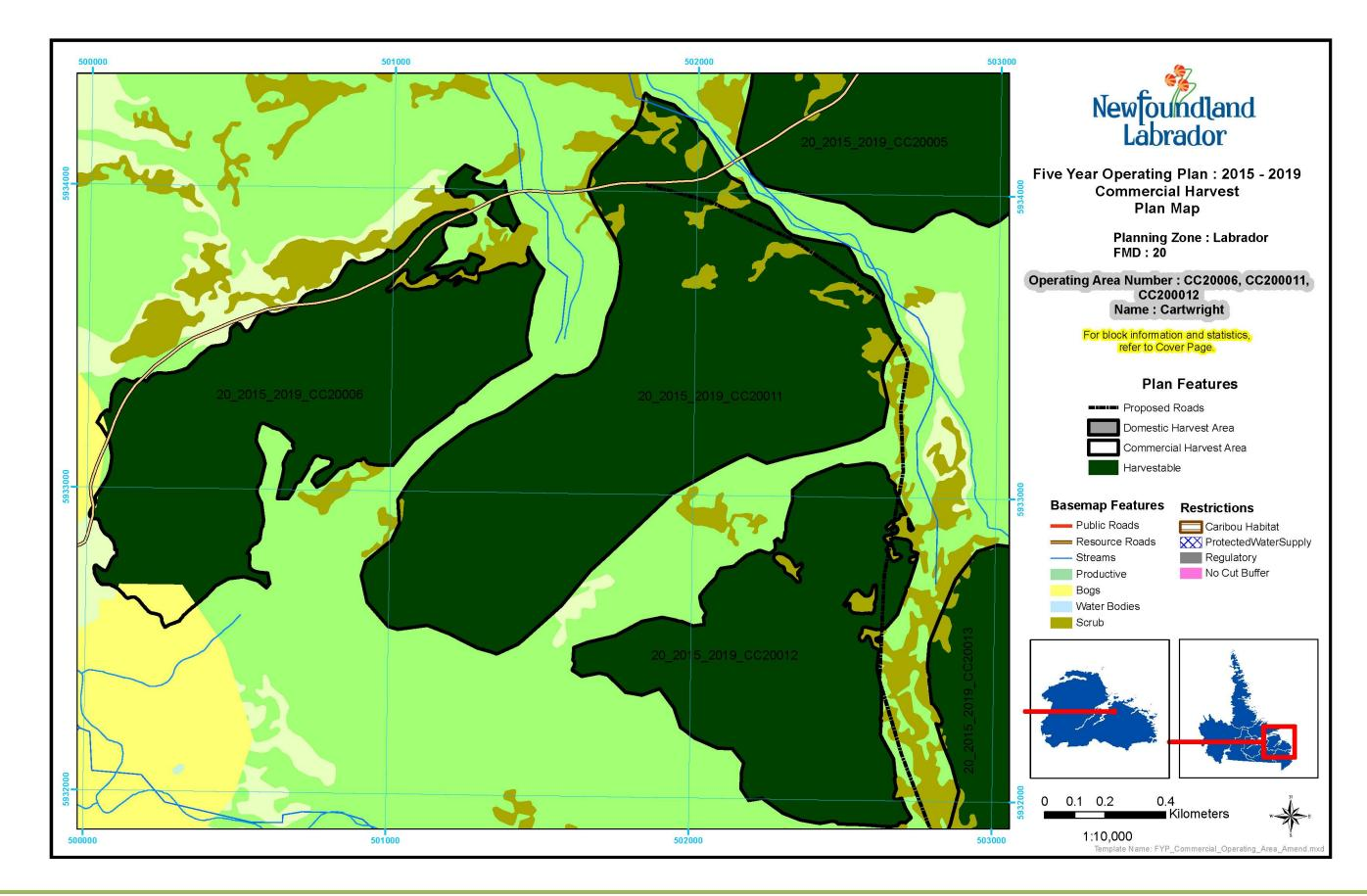


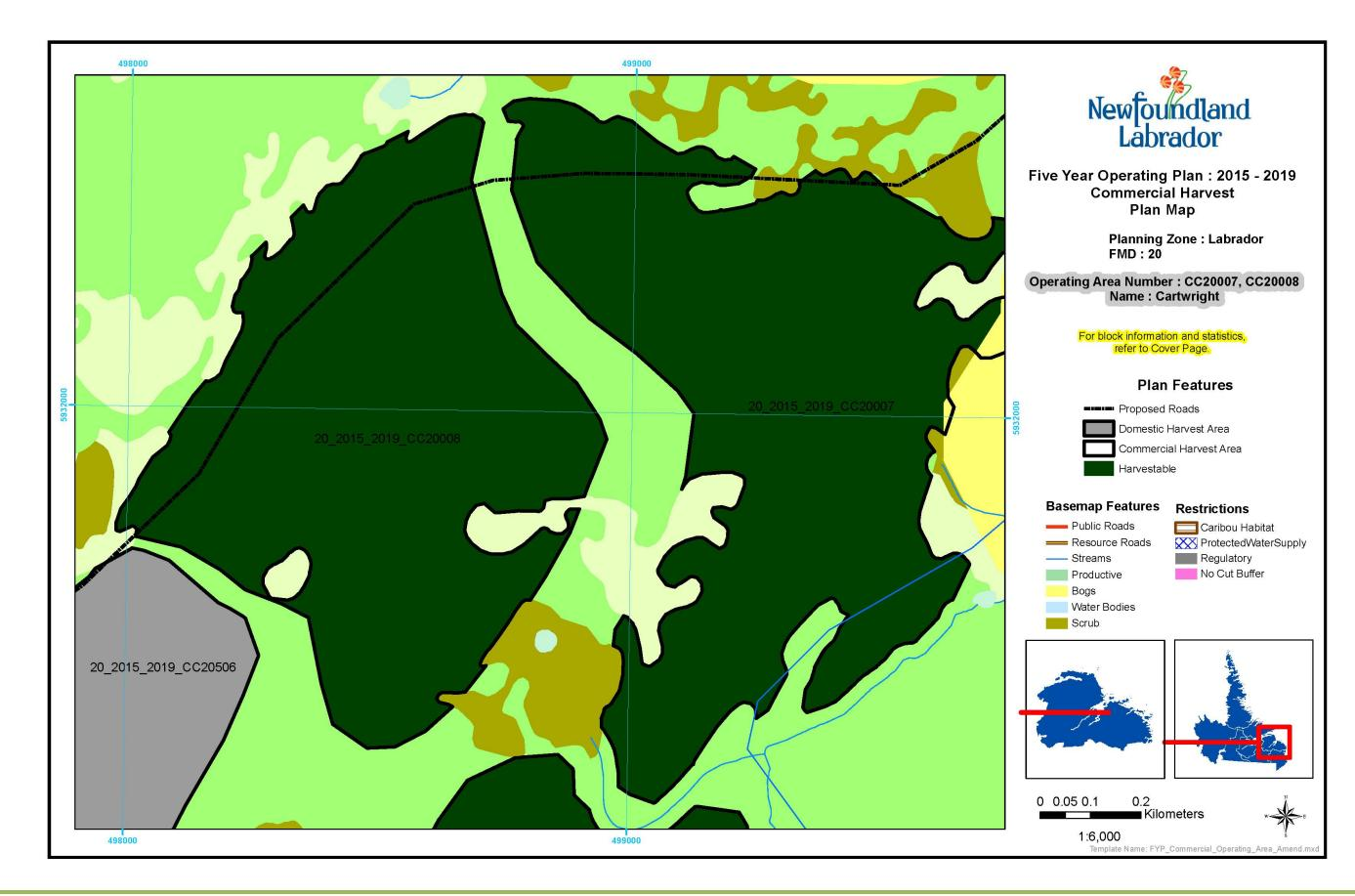
1:10,000 Template Name: FYP\_Commercial\_Operating\_Area\_Amend.mx

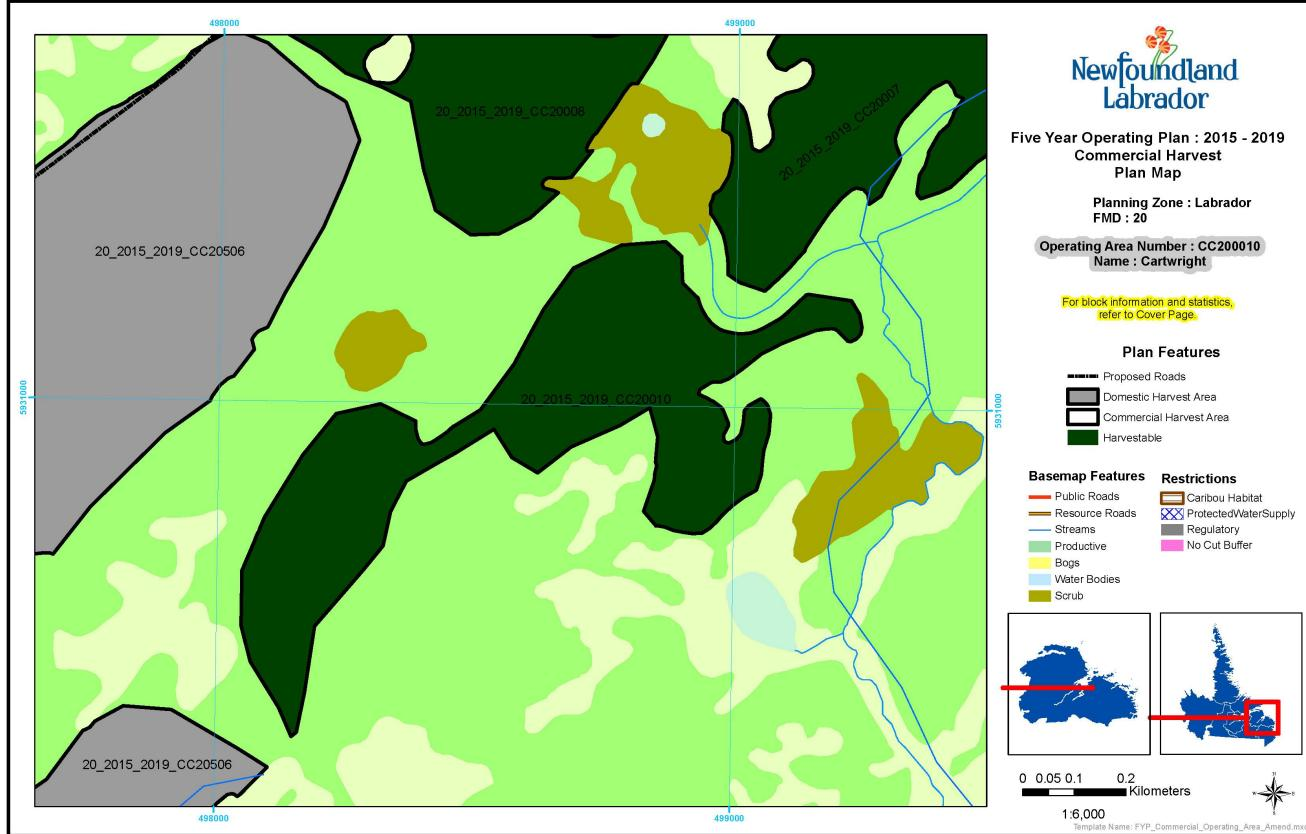
.

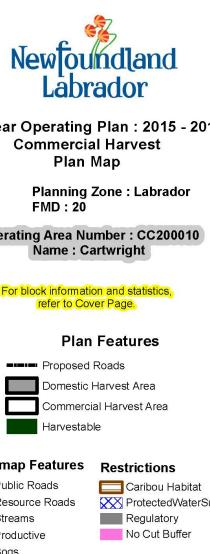


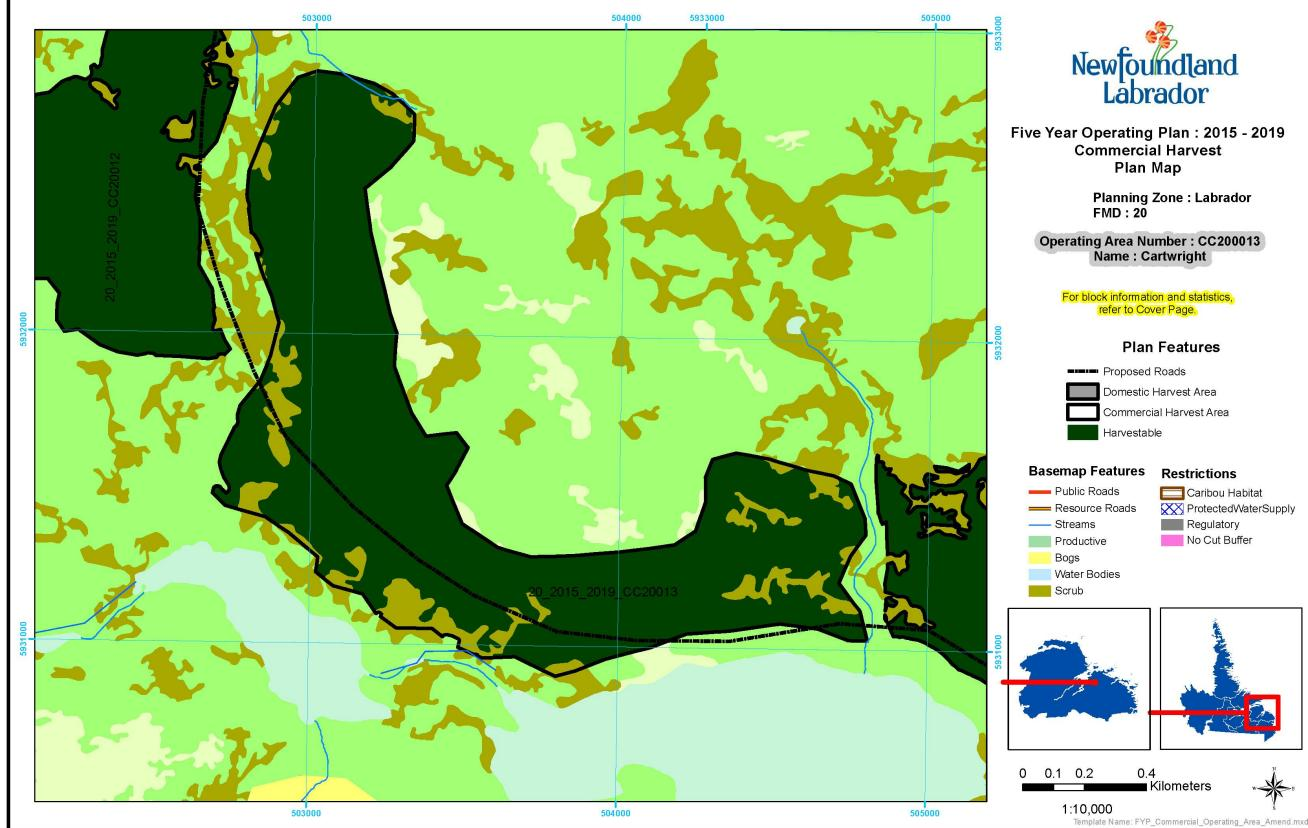




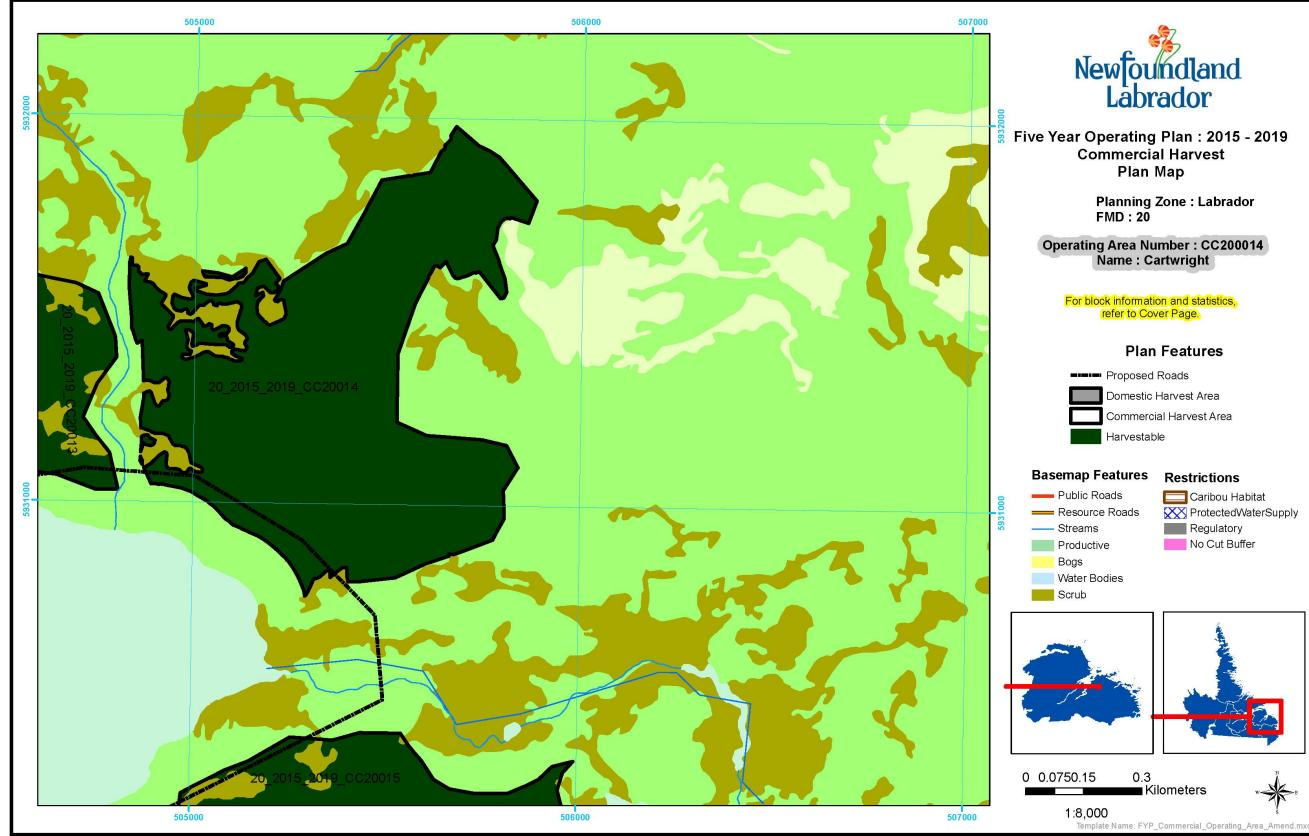




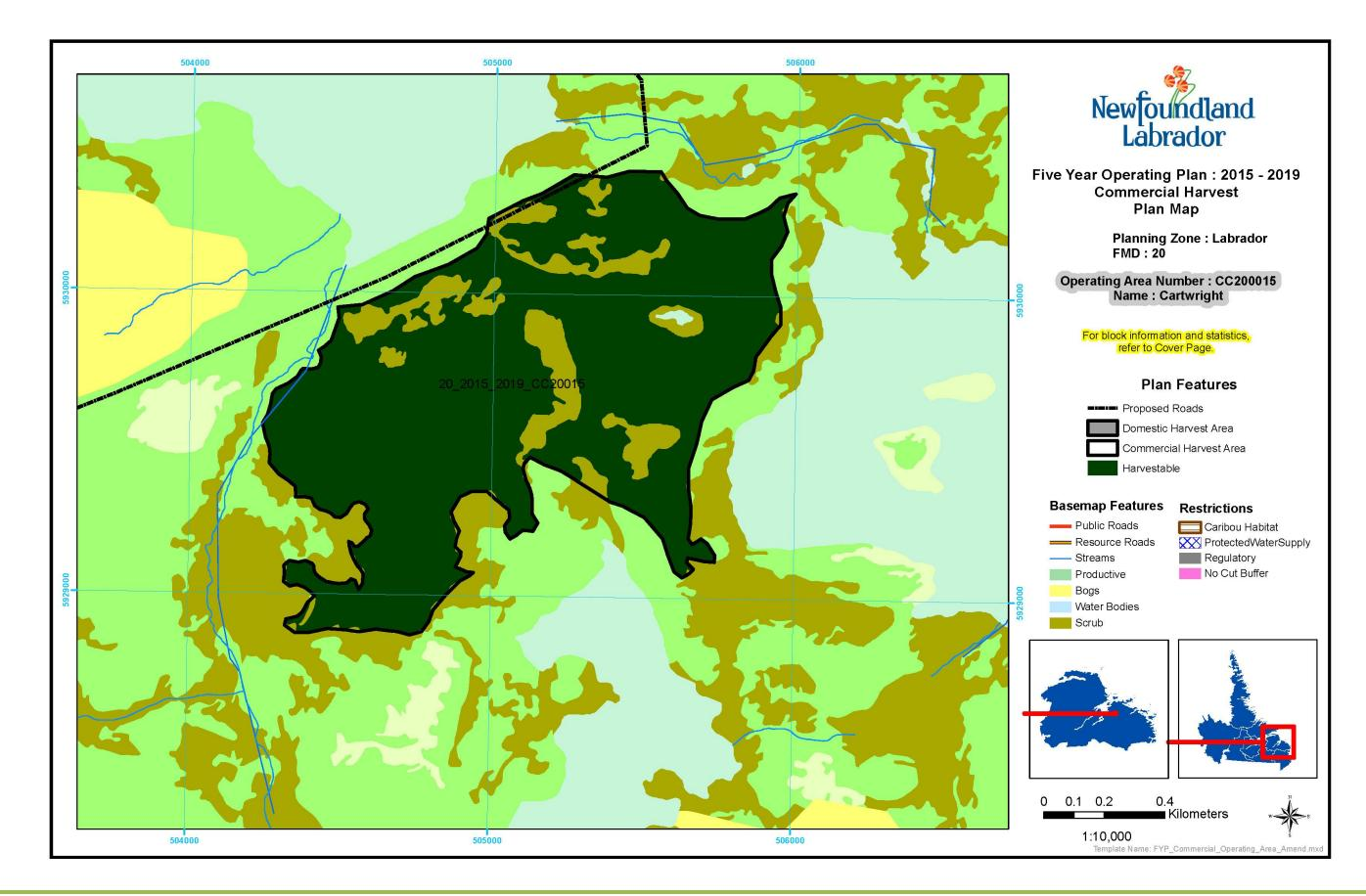


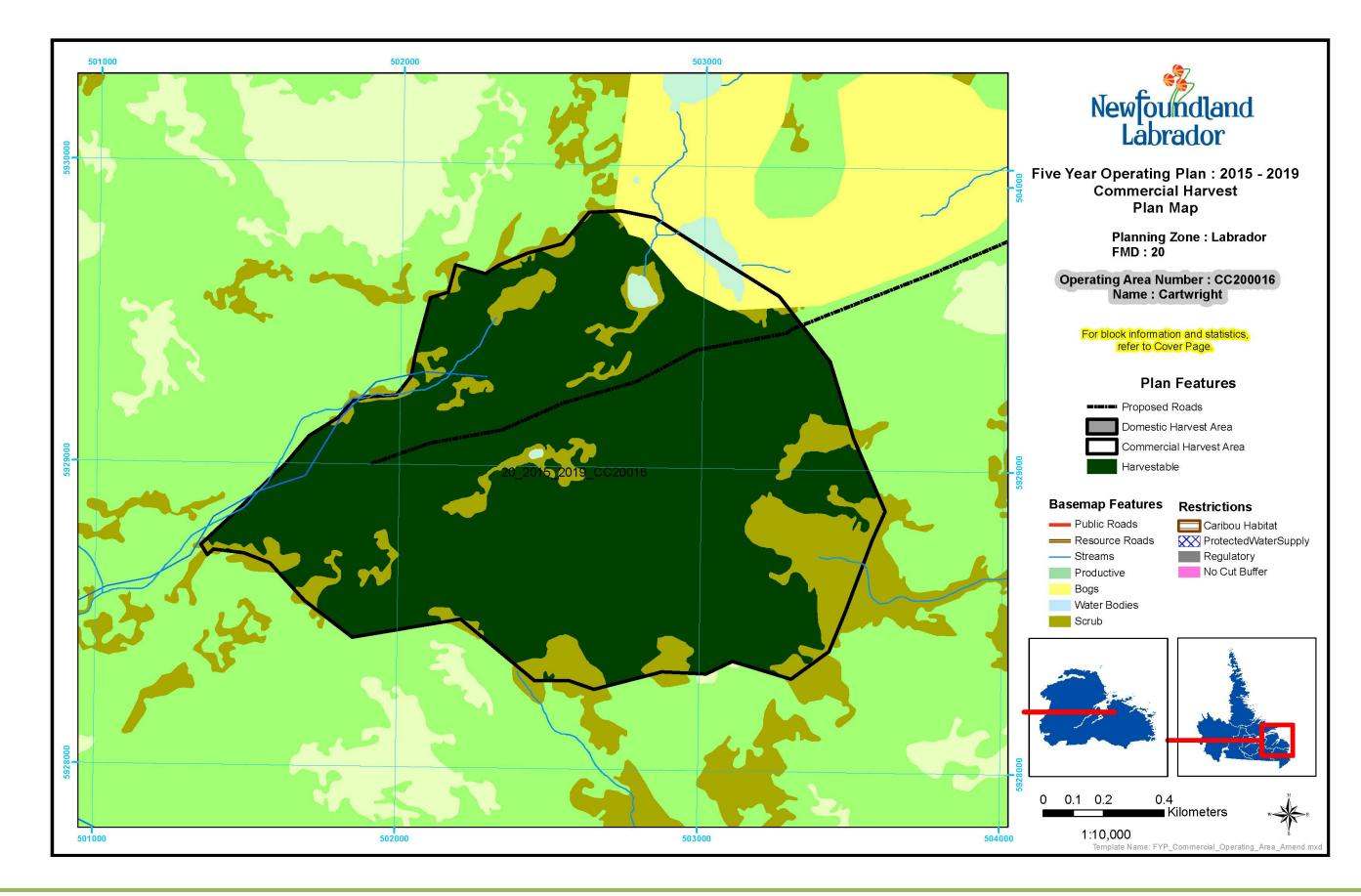


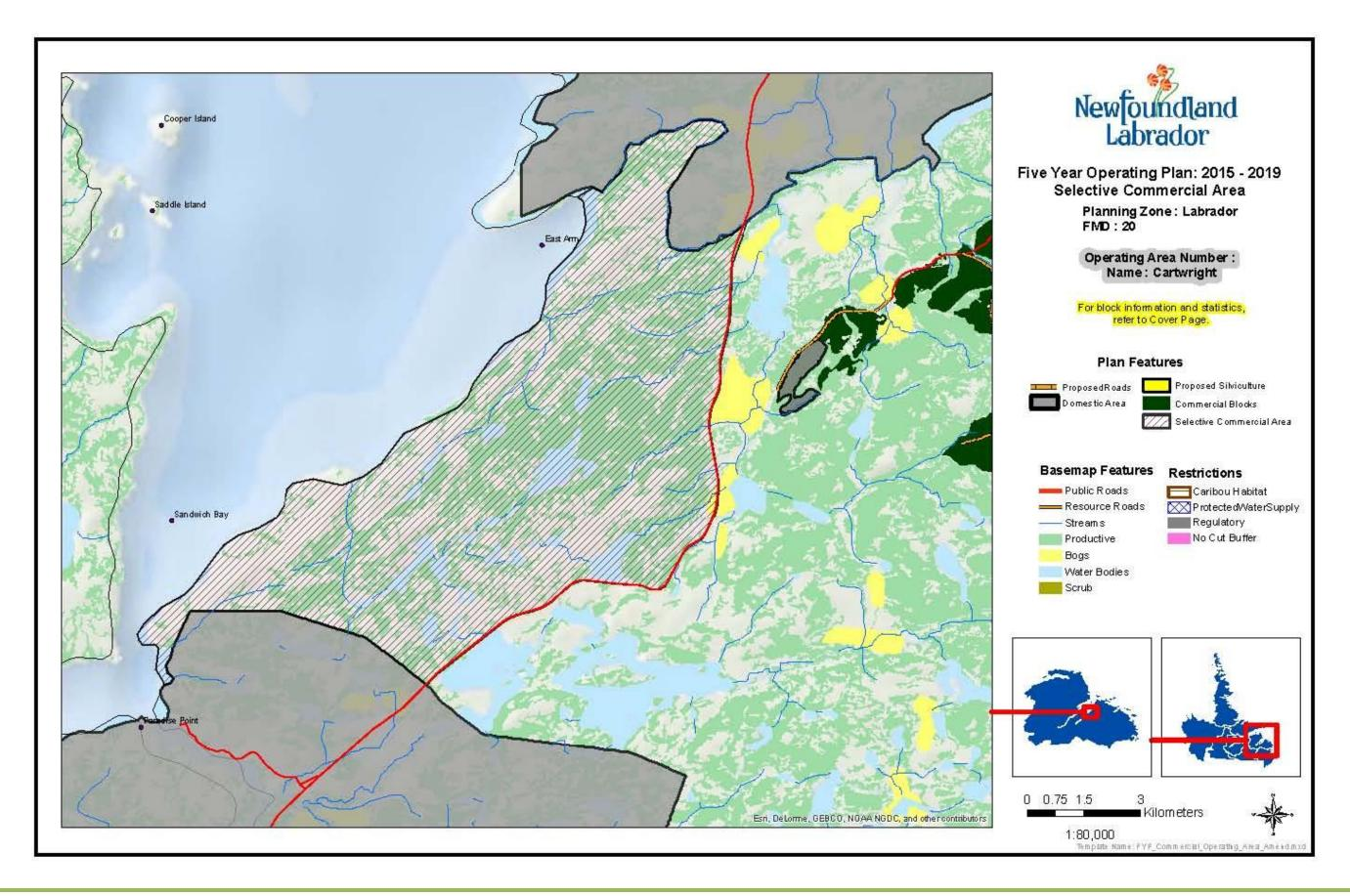


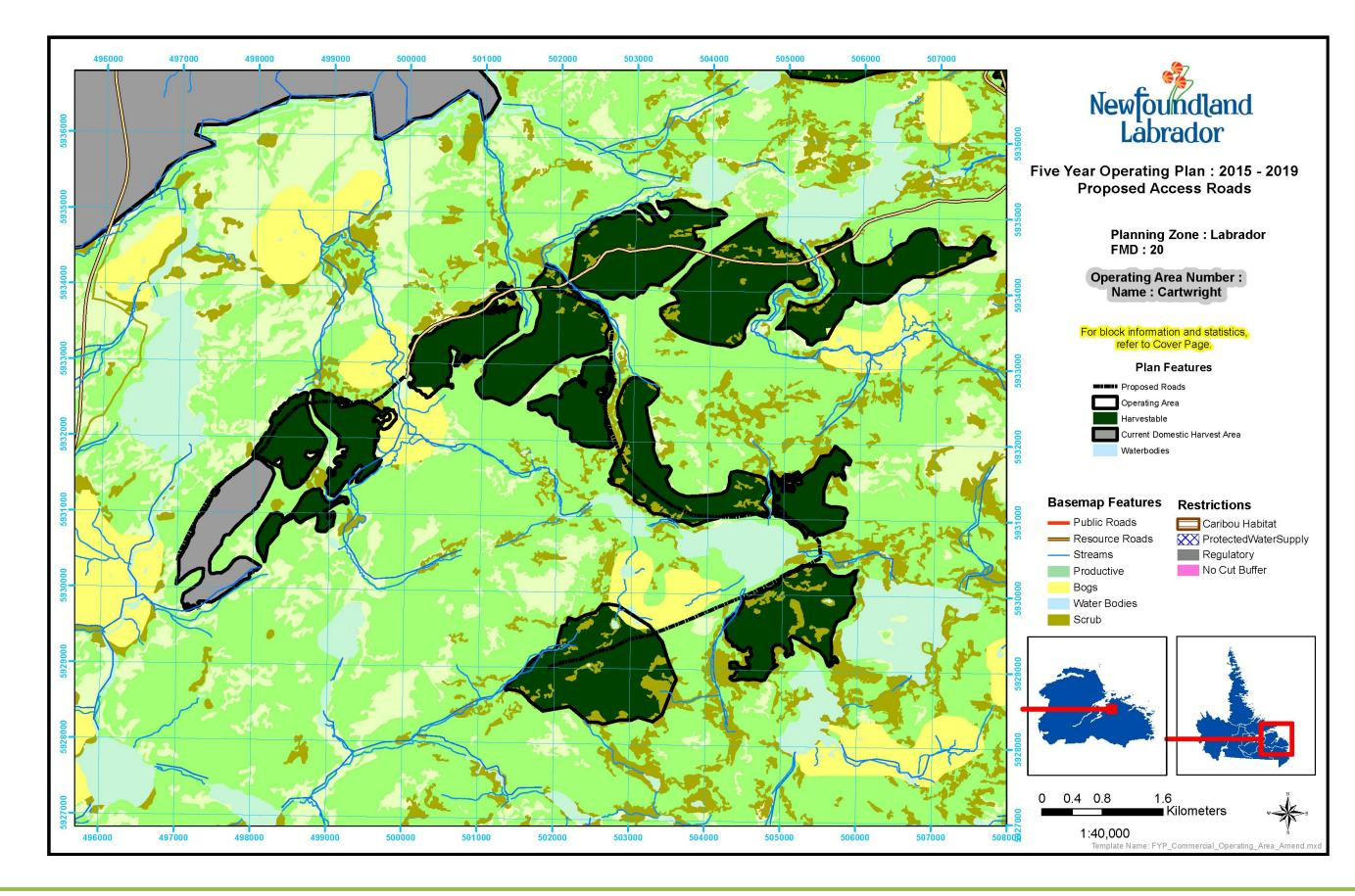


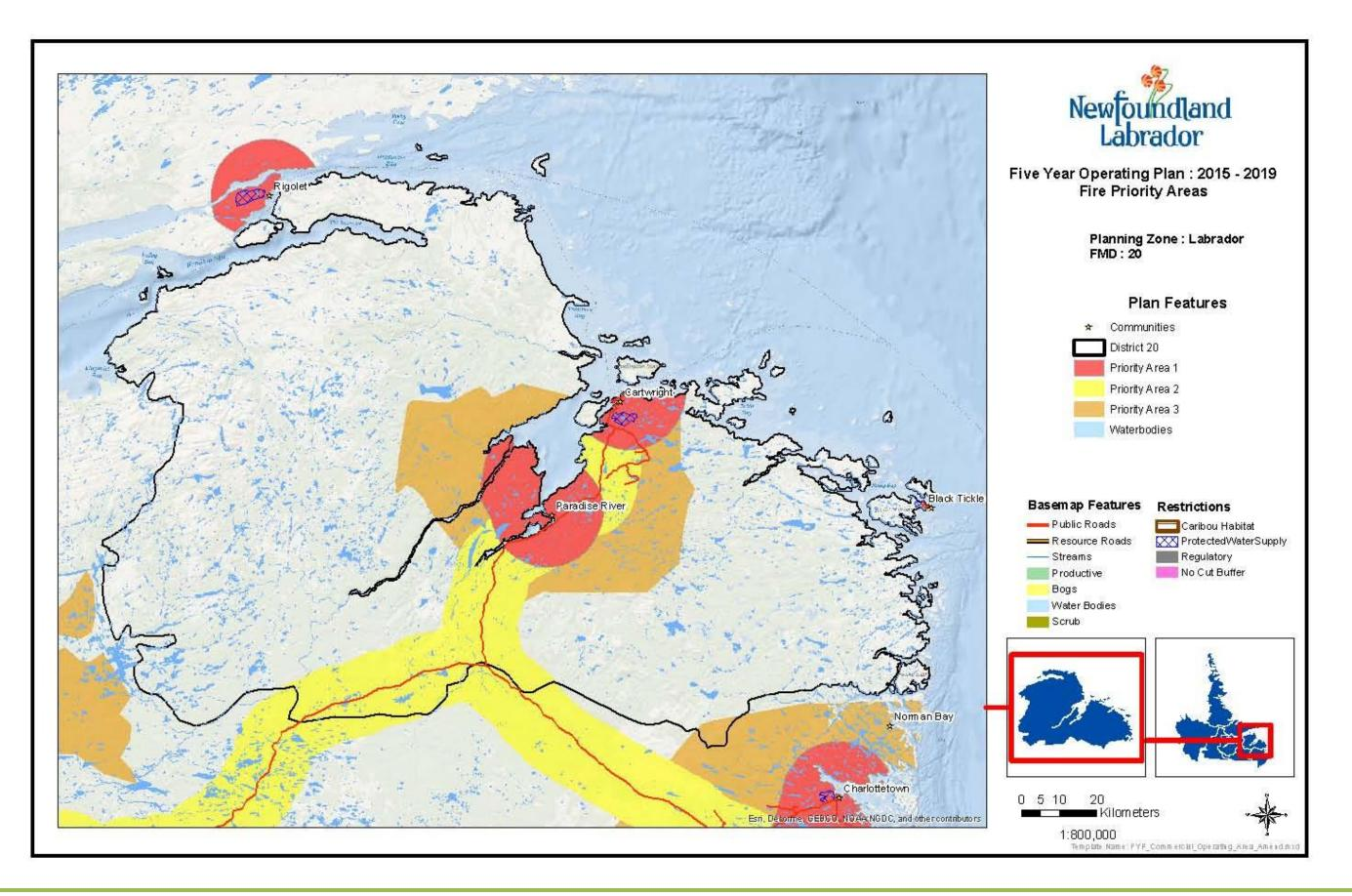












| Operating Area Name:        | Operating Area #: 20-2015-2019-CC20001 |
|-----------------------------|--|
| NFS Inventory Map #: 271-21 | NTS Map # 13H10                        |

**Harvesting Activities:** Commercial activities may include energy wood and sawlog harvesting with mechanical harvesters and chainsaws. Extraction may be by forwarders.

**Silviculture Activities:** Regeneration surveys will be carries out on cutovers 5 years after harvest to determine the need for planting and/or thinning. Suitable cutovers that are not regenerating properly will be targeted for those activities.

**Forest Access Road Construction:** There are 14.2 kilometers of forest access road proposed for construction from 2015-2019 to access stands for harvest. There is no new primary access road proposed to access this harvest block.

**Non-Timber Considerations and Mitigations:** A 30 meter buffer will be maintained on both sides of all rivers, brooks, ponds or other water bodies that are shown on 1:50,000 topographic maps.

Due to mineral exploration in the White Hills area, shared access to site would be acceptable.

| Operating Area Name:        | Operating Area #: 20-2015-2019-CC20002 |
|-----------------------------|--|
| NFS Inventory Map #: 271-22 | NTS Map # 13H11                        |

**Harvesting Activities:** Commercial activities may include energy wood and sawlog harvesting with mechanical harvesters and chainsaws. Extraction may be by forwarders.

**Silviculture Activities:** Regeneration surveys will be carried out on cutovers 5 years after harvest to determine the need for planting and/or thinning. Suitable cutovers that are not regenerating properly will be targeted for those activities.

**Forest Access Road Construction:** There are 14.2 kilometers of forest access road proposed for construction from 2015-2019 to access stands for harvest. There is no new primary access road proposed to access this harvest block.

**Non-Timber Considerations and Mitigations:** A 30 meter buffer will be maintained on both sides of all rivers, brooks, ponds or other water bodies that are shown on 1:50,000 topographic maps.

Due to mineral exploration in the White Hills area, shared access to site would be acceptable.

| Operating Area Name:        | Operating Area #: 20-2015-2019-CC20003 |
|-----------------------------|--|
| NFS Inventory Map #: 271-11 | NTS Map # 13H10                        |

**Harvesting Activities:** Commercial activities may include energy wood and sawlog harvesting with mechanical harvesters and chainsaws. Extraction may be by forwarders.

**Silviculture Activities:** Regeneration surveys will be carried out on cutovers 5 years after harvest to determine the need for planting and/or thinning. Suitable cutovers that are not regenerating properly will be targeted for those activities.

**Forest Access Road Construction:** There are 14.2 kilometers of forest access road proposed for construction from 2015-2019 to access stands for harvest. There is no new primary access road proposed to access this harvest block.

**Non-Timber Considerations and Mitigations:** A 30 meter buffer will be maintained on both sides of all rivers, brooks, ponds or other water bodies that are shown on 1:50,000 topographic maps.

Due to mineral exploration in the White Hills area, shared access to site would be acceptable.

| Operating Area Name:        | Operating Area #: 20-2015-2019-CC20004 |
|-----------------------------|--|
| NFS Inventory Map #: 271-11 | NTS Map # 13H10                        |

**Harvesting Activities:** Commercial activities may include energy wood and sawlog harvesting with mechanical harvesters and chainsaws. Extraction may be by forwarders.

**Silviculture Activities:** Regeneration surveys will be carried out on cutovers 5 years after harvest to determine the need for planting and/or thinning. Suitable cutovers that are not regenerating properly will be targeted for those activities.

**Forest Access Road Construction:** There are 14.2 kilometers of forest access road proposed for construction from 2015-2019 to access stands for harvest. There is no new primary access road proposed to access this harvest block.

**Non-Timber Considerations and Mitigations:** A 30 meter buffer will be maintained on both sides of all rivers, brooks, ponds or other water bodies that are shown on 1:50,000 topographic maps.

Due to mineral exploration in the White Hills area, shared access to site would be acceptable.

| Operating Area Name:        | Operating Area #: 20-2015-2019-CC20005 |
|-----------------------------|--|
| NFS Inventory Map #: 271-11 | NTS Map # 13H10                        |

**Harvesting Activities:** Commercial activities may include energy wood and sawlog harvesting with mechanical harvesters and chainsaws. Extraction may be by forwarders.

**Silviculture Activities:** Regeneration surveys will be carried out on cutovers 5 years after harvest to determine the need for planting and/or thinning. Suitable cutovers that are not regenerating properly will be targeted for those activities.

**Forest Access Road Construction:** There are 14.2 kilometers of forest access road proposed for construction from 2015-2019 to access stands for harvest. There is no new primary access road proposed to access this harvest block.

**Non-Timber Considerations and Mitigations:** A 30 meter buffer will be maintained on both sides of all rivers, brooks, ponds or other water bodies that are shown on 1:50,000 topographic maps.

Due to mineral exploration in the White Hills area, shared access to site would be acceptable.

| Operating Area Name:        | Operating Area #: 20-2015-2019-CC20006 |
|-----------------------------|--|
| NFS Inventory Map #: 271-11 | NTS Map # 13H10                        |

**Harvesting Activities:** Commercial activities may include energy wood and sawlog harvesting with mechanical harvesters and chainsaws. Extraction may be by forwarders.

**Silviculture Activities:** Regeneration surveys will be carried out on cutovers 5 years after harvest to determine the need for planting and/or thinning. Suitable cutovers that are not regenerating properly will be targeted for those activities.

**Forest Access Road Construction:** There are 14.2 kilometers of forest access road proposed for construction from 2015-2019 to access stands for harvest. There is no new primary access road proposed to access this harvest block.

**Non-Timber Considerations and Mitigations:** A 30 meter buffer will be maintained on both sides of all rivers, brooks, ponds or other water bodies that are shown on 1:50,000 topographic maps.

Due to mineral exploration in the White Hills area, shared access to site would be acceptable.

| Operating Area Name:        | Operating Area #: 20-2015-2019-CC20007 |
|-----------------------------|--|
| NFS Inventory Map #: 270-14 | NTS Map # 13H11                        |

**Harvesting Activities:** Commercial activities may include energy wood and sawlog harvesting with mechanical harvesters and chainsaws. Extraction may be by forwarders.

**Silviculture Activities:** Regeneration surveys will be carried out on cutovers 5 years after harvest to determine the need for planting and/or thinning. Suitable cutovers that are not regenerating properly will be targeted for those activities.

**Forest Access Road Construction:** There are 14.2 kilometers of forest access road proposed for construction from 2015-2019 to access stands for harvest. Approximately 1.0 kilometers of new primary access road is required to access this harvest block. Majority of the road fill will come from the road right of way.

**Non-Timber Considerations and Mitigations:** A 30 meter buffer will be maintained on both sides of all rivers, brooks, ponds or other water bodies that are shown on 1:50,000 topographic maps.

Due to mineral exploration in the White Hills area, shared access to site would be acceptable.

| Operating Area Name:        | Operating Area #: 20-2015-2019- CC20008 |
|-----------------------------|---|
| NFS Inventory Map #: 270-14 | NTS Map # 13H11                         |

**Harvesting Activities:** Commercial activities may include energy wood and sawlog harvesting with mechanical harvesters and chainsaws. Extraction may be by forwarders.

**Silviculture Activities:** Regeneration surveys will be carried out on cutovers 5 years after harvest to determine the need for planting and/or thinning. Suitable cutovers that are not regenerating properly will be targeted for those activities.

**Forest Access Road Construction:** There are 14.2 kilometers of forest access road proposed for construction from 2015-2019 to access stands for harvest. Approximately 1.5 kilometers of new primary access road is required to access this harvest block. Majority of the road fill will come from the road right of way.

**Non-Timber Considerations and Mitigations:** A 30 meter buffer will be maintained on both sides of all rivers, brooks, ponds or other water bodies that are shown on 1:50,000 topographic maps.

Due to mineral exploration in the White Hills area, shared access to site would be acceptable.

| Operating Area Name:        | Operating Area #: 20-2015-2019-CC20010 |
|-----------------------------|--|
| NFS Inventory Map #: 270-14 | NTS Map # 13H11                        |

**Harvesting Activities:** Commercial activities may include energy wood and sawlog harvesting with mechanical harvesters and chainsaws. Extraction may be by forwarders.

**Silviculture Activities:** Regeneration surveys will be carried out on cutovers 5 years after harvest to determine the need for planting and/or thinning. Suitable cutovers that are not regenerating properly will be targeted for those activities.

**Forest Access Road Construction:** There are 14.2 kilometers of forest access road proposed for construction from 2015-2019 to access stands for harvest. There is no new primary access road proposed to access this harvest block.

**Non-Timber Considerations and Mitigations:** A 30 meter buffer will be maintained on both sides of all rivers, brooks, ponds or other water bodies that are shown on 1:50,000 topographic maps.

Due to mineral exploration in the White Hills area, shared access to site would be acceptable.

| Operating Area Name:        | Operating Area #: 20-2015-2019-CC20011 |
|-----------------------------|--|
| NFS Inventory Map #: 271-11 | NTS Map # 13H10                        |

**Harvesting Activities:** Commercial activities may include energy wood and sawlog harvesting with mechanical harvesters and chainsaws. Extraction may be by forwarders.

**Silviculture Activities:** Regeneration surveys will be carried out on cutovers 5 years after harvest to determine the need for planting and/or thinning. Suitable cutovers that are not regenerating properly will be targeted for those activities.

**Forest Access Road Construction:** There are 14.2 kilometers of forest access road proposed for construction from 2015-2019 to access stands for harvest. Approximately 1.0 kilometers of new primary access road is required to access this harvest block. Majority of the road fill will come from the road right of way.

**Non-Timber Considerations and Mitigations:** A 30 meter buffer will be maintained on both sides of all rivers, brooks, ponds or other water bodies that are shown on 1:50,000 topographic maps.

Due to mineral exploration in the White Hills area, shared access to site would be acceptable.

| Operating Area Name:        | Operating Area #: 20-2015-2019-CC20012 |
|-----------------------------|--|
| NFS Inventory Map #: 271-11 | NTS Map # 13H10                        |

**Harvesting Activities:** Commercial activities may include energy wood and sawlog harvesting with mechanical harvesters and chainsaws. Extraction may be by forwarders.

**Silviculture Activities:** Regeneration surveys will be carried out on cutovers 5 years after harvest to determine the need for planting and/or thinning. Suitable cutovers that are not regenerating properly will be targeted for those activities.

**Forest Access Road Construction:** There are 14.2 kilometers of forest access road proposed for construction from 2015-2019 to access stands for harvest. Approximately 1.5 kilometers of new primary access road is required to access this harvest block. Majority of the road fill will come from the road right of way.

**Non-Timber Considerations and Mitigations:** A 30 meter buffer will be maintained on both sides of all rivers, brooks, ponds or other water bodies that are shown on 1:50,000 topographic maps.

Due to mineral exploration in the White Hills area, shared access to site would be acceptable.

| Operating Area Name:        | Operating Area #: 20-2015-2019-CC20013 |
|-----------------------------|--|
| NFS Inventory Map #: 271-11 | NTS Map # 13H10                        |

**Harvesting Activities:** Commercial activities may include energy wood and sawlog harvesting with mechanical harvesters and chainsaws. Extraction may be by forwarders.

**Silviculture Activities:** Regeneration surveys will be carried out on cutovers 5 years after harvest to determine the need for planting and/or thinning. Suitable cutovers that are not regenerating properly will be targeted for those activities.

**Forest Access Road Construction:** There are 14.2 kilometers of forest access road proposed for construction from 2015-2019 to access stands for harvest. Approximately 3.0 kilometers of new primary access road is required to access this harvest block. Majority of the road fill will come from the road right of way.

**Non-Timber Considerations and Mitigations:** A 30 meter buffer will be maintained on both sides of all rivers, brooks, ponds or other water bodies that are shown on 1:50,000 topographic maps.

Due to mineral exploration in the White Hills area, shared access to site would be acceptable.

| Operating Area Name:        | Operating Area #: 20-2015-2019-CC20014 |
|-----------------------------|--|
| NFS Inventory Map #: 271-11 | NTS Map # 13H10                        |

**Harvesting Activities:** Commercial activities may include energy wood and sawlog harvesting with mechanical harvesters and chainsaws. Extraction may be by forwarders.

**Silviculture Activities:** Regeneration surveys will be carried out on cutovers 5 years after harvest to determine the need for planting and/or thinning. Suitable cutovers that are not regenerating properly will be targeted for those activities.

**Forest Access Road Construction:** There are 14.2 kilometers of forest access road proposed for construction from 2015-2019 to access stands for harvest. Approximately 1.0 kilometers of new primary access road is required to access this harvest block. Majority of the road fill will come from the road right of way.

**Non-Timber Considerations and Mitigations:** A 30 meter buffer will be maintained on both sides of all rivers, brooks, ponds or other water bodies that are shown on 1:50,000 topographic maps.

Due to mineral exploration in the White Hills area, shared access to site would be acceptable.

| Operating Area Name:        | Operating Area #: 20-2015-2019-CC20015 |
|-----------------------------|--|
| NFS Inventory Map #: 271-11 | NTS Map # 13H10                        |

**Harvesting Activities:** Commercial activities may include energy wood and sawlog harvesting with mechanical harvesters and chainsaws. Extraction may be by forwarders.

**Silviculture Activities:** Regeneration surveys will be carried out on cutovers 5 years after harvest to determine the need for planting and/or thinning. Suitable cutovers that are not regenerating properly will be targeted for those activities.

**Forest Access Road Construction:** There are 14.2 kilometers of forest access road proposed for construction from 2015-2019 to access stands for harvest. Approximately 2.0 kilometers of new primary access road is required to access this harvest block. Majority of the road fill will come from the road right of way.

**Non-Timber Considerations and Mitigations:** A 30 meter buffer will be maintained on both sides of all rivers, brooks, ponds or other water bodies that are shown on 1:50,000 topographic maps.

Due to mineral exploration in the White Hills area, shared access to site would be acceptable.

| Operating Area Name:        | Operating Area #: 20-2015-2019-CC20016 |
|-----------------------------|--|
| NFS Inventory Map #: 271-11 | NTS Map # 13H10                        |

**Harvesting Activities:** Commercial activities may include energy wood and sawlog harvesting with mechanical harvesters and chainsaws. Extraction may be by forwarders.

**Silviculture Activities:** Regeneration surveys will be carried out on cutovers 5 years after harvest to determine the need for planting and/or thinning. Suitable cutovers that are not regenerating properly will be targeted for those activities.

**Forest Access Road Construction:** There are 14.2 kilometers of forest access road proposed for construction from 2015-2019 to access stands for harvest. Approximately 3.0 kilometers of new primary access road is required to access this harvest block. Majority of the road fill will come from the road right of way.

**Non-Timber Considerations and Mitigations:** A 30 meter buffer will be maintained on both sides of all rivers, brooks, ponds or other water bodies that are shown on 1:50,000 topographic maps.

Due to mineral exploration in the White Hills area, shared access to site would be acceptable.

## **APPENDIX V**

### **Interim Harvesting Guidelines**

#### Size of Area

- 1) Size of clearcuts will be limited (50-80 ha), with expected average between 50-60 ha, depending upon environmental circumstances. Maximum contiguous clearcuts will not exceed 100 ha in any management period (20 years).
- 2) Harvest areas that follow natural topographic features and curved edges, are feathered where possible.
- 3) Harvest areas with varied dimensions and maximum cover-to-cover distances of <300 m are expected.
- 4) Harvest areas with maximum edge ratios are preferred.

#### Location of Proposed Harvest Area

- 1) Buffer areas or uncut blocks are required between cut areas or natural non-forested sites.
- 2) Appreciable areas of uncut timber will be left as residual forest by block and watershed. Actual leave-areas may vary from 25-50%. Leave areas will be maintained during the current management period.
- 3) Blocks with low potential for alternate use or resource conflict may be harvested within the management period (or operating period) at an accelerated pace if other circumstances permit (i.e. Forest conditions).
- 4) Various factors (environmental, topographic, forest conditions, etc.) may restrict or require harvest modifications.
- 5) Generally, harvest areas will be staggered with green belts and wildlife corridors will be maintained, particularly on major access routes.

#### **Other Factors**

- 1) Generally, oldest stands (or those in deteriorating condition) will be harvested first. Stands less than 90 years will not be considered.
- 2) Accessible stands of quality sawlogs will be reserved for that product. General harvest allocation will reflect a proportionate degree of good and poor areas from a harvest perspective to maintain an adequate balance of harvest opportunities.

- 3) Harvest modifications or restrictions will be employed in areas of high potential alternate use, watershed areas, sensitive sites, and critical habitat locations.
- 4) Silvicultural requirements on a site specific basis may modify harvest practices. These will be dealt with on an individual (or generic) basis as they arise.
- 5) Buffer zones, particularly on designated lakes, river, and ponds may be required. These will vary in width from 30 m to 300 m, depending upon circumstances.

## **APPENDIX VI**

### **Resource access road – classification standards and specifications**

| Road Class               |                                    |  |   |             |                                    |  |  |
|--------------------------|------------------------------------|--|---|-------------|------------------------------------|--|--|
|                          | Α                                  | В  | C-2 C   | C-1         | D                                  |  |  |
| Design Load and          | (Loaded tracto<br>@55 kph.         | or trailer)<br>@ 50 kph.                 | (Loaded tanden 30 kph.                          | n [pallet]) | Single axle 3<br>metric tonnes or  |  |  |
| Speed                    |                                    | -  |   |             | less @ 25 kph.                     |  |  |
| Road width, drop off     |                                    |  | 6.0 m 5.0 m                                     | 4.0 m       | 3.5 m – 4.5 m                      |  |  |
| to drop off              | 9.0 m                              | 7.5 m                                    |   |             |                                    |  |  |
| Max. grade               | 6%                                 | 8%                                       | 10%   |             | 15%                                |  |  |
| R.O.W. width             | 30 m                               | 20 m – 30 m                              | 20 m  |             | 15 m – 20 m                        |  |  |
| Min. sight dist.         | 150 m                              | 120 m                                    | 90 m  |             | 45 m                               |  |  |
| Max. change of grade     |                                    |  | 1.0 m in 2                                      | 20 m        |                                    |  |  |
| (blind hill limitations) | 0.6 m in 20 m                      | 0.8 m in 20 m                            |   |             |                                    |  |  |
| Min. depth of ditch      | 1.0 m                              |  | 0.6 m   |             | 0.3 m                              |  |  |
| Surface material (type   | Min. 15 cm of<br>AASHO class A-1-b | Granular, no stones larger than 10 cm in | Granular, no stones<br>larger than 15 cm in the |             | Granular, no stones larger than    |  |  |
| and depth)               | or better                          | the top 30 cm                            | top 30 cm                                       |             | 15 cm in surface                   |  |  |
|                          | (Loaded tractor trailer)           |  | (Loaded tandem [pallet])                        |             | Single axle 3                      |  |  |
| Design load              | @ 55 kph.                          | @ 50 kph.                                | 30 kph.   |             | metric tonnes or<br>less @ 25 kph. |  |  |
| Fill slope               | 2:1                                | 1 1/2:1                                  | 1 1/2: 1  |             |                                    |  |  |
| Cut slope                |                                    |  |   |             |                                    |  |  |
| (backslope)_             | 2:1                                | 1 1⁄2:1                                  | 1 1/2:1   |             |                                    |  |  |