Operating Area Name:	Domestic Harvesting Area #:
Fortune	CC03501
Molliers	CC03502
Lord's Cove	CC03503
NFS Inventory Map #:	NTS Map #:

Domestic activity will include sawlog and fuelwood harvesting by chainsaw with extraction by snowmobile or ATV. Some small scale commercial harvesting (<25m³/permit) may be permitted.

Harvest Block	Domestic Permits/year	DomesticVolume 5 years (m3)	Commercial Permits/year	Commercial Volume 5 years (m3)
CC03501	64	5120	1 ci misi y cai	5 years (m5)
CC03502	95	7600	1	100
CC03503	38	3040		

Silviculture Activities:

Reconnaissance surveys will be carried out on existing and new cutovers and regenerating stands to determine the need for planting and/or thinning. Suitable cutovers that are not satisfactorily regenerated will be candidates for site preparation and planting and/or gap planting and suitable regenerating stands will be candidates for thinning. All potential silviculture areas are identified on the operating area maps as proposed harvest areas, recent cuts and immature stands.

Primary	Forest Access	Road	Construction:
3 T			

Non Timber Considerations and Mitigations: Fortune Mapsheet

Deadwood and Blowdowns: The cutting of deadwood and blowdown is permitted in areas outside of designated domestic harvest blocks, but not within areas designated for no harvest.

Scheduled Salmon Rivers: 100 meter no cut buffer

Water bodies: A minimum **20 metre** buffer will be maintained on both sides of all rivers, brooks, ponds or other water bodies that are shown on 1:50,000 Topographic maps.

Trails: There will be no cutting within **100 meters** of Newfoundland Trailway. There will be no cutting within **30 meters** of a recreational trail identified on the domestic area map.

Cottage Areas: There will be no cutting within 100 meters of a cabin development area and 20 meters of a registered legal cabin. Domestic cutting permits can be obtained to allow the cutting of timber on valid "license to occupy" by the license holder.

Raptor Nest: No forestry activity is to occur within **800 meters** of a bald eagle or osprey nest during the nesting season (Mar 15 to July 31) and **200 meters** during the remainder of the year. **Protected Public Water Supply Areas**: There will be no cutting within protected water supplies in Forest Management District 03.

Municipality Concerns: There will be no cutting within the Fortune Head Fossil Reserve.



Operating Area Name:	Domestic Harvesting Area #:
Lawn	CC03504
Grand Beach	CC03505
Main Brook	CC03506
Burin	CC03509
NFS Inventory Map #:	NTS Map #:
	•

Domestic activity will include sawlog and fuelwood harvesting by chainsaw with extraction by snowmobile or ATV. Some small scale commercial harvesting (<25m³/permit) may be permitted.

Harvest Block	Domestic Permits/year	DomesticVolume 5 years (m3)	Commercial Permits/year	Commercial Volume 5 years (m3)
CC03504	76	6080		
CC03505	34	2720	1	100
CC03506	158	12640	2	200
CC03509	148	11840	1	100

Silviculture Activities:

Reconnaissance surveys will be carried out on existing and new cutovers and regenerating stands to determine the need for planting and/or thinning. Suitable cutovers that are not satisfactorily regenerated will be candidates for site preparation and planting and/or gap planting and suitable regenerating stands will be candidates for thinning. All potential silviculture areas are identified on the operating area maps as proposed harvest areas, recent cuts and immature stands.

Primary Forest Access Road Construction:

Non Timber Considerations and Mitigations: St. Lawrence Mapsheet

Deadwood and Blowdowns: The cutting of deadwood and blowdown is permitted in areas outside of designated domestic harvest blocks, but not within areas designated for no harvest.

Scheduled Salmon Rivers: 100 meter no cut buffer


Water bodies: A minimum 20 metre buffer will be maintained on both sides of all rivers, brooks, ponds or other water bodies that are shown on 1:50,000 Topographic maps.

Trails: There will be no cutting within **100 meters** of Newfoundland Trailway. There will be no cutting within **30 meters** of a recreational trail identified on the domestic area map.

Cottage Areas: There will be no cutting within 100 meters of a cabin development area and 20 meters of a registered legal cabin. Domestic cutting permits can be obtained to allow the cutting of timber on valid "license to occupy" by the license holder.

Raptor Nest: No forestry activity is to occur within **800 meters** of a bald eagle or osprey nest during the nesting season (Mar 15 to July 31) and **200 meters** during the remainder of the year. **Protected Public Water Supply Areas**: There will be no cutting within protected water supplies in Forest Management District 03.

Municipality Concerns: There will be no cutting within the Municipal Habitat Stewardship Agreement Area in CC03504.



Operating Area Name:	Domestic Harvesting Area #:
Garnish	CC03507
Marystown	CC03508
Red Harbour	CC03510
NFS Inventory Map #:	NTS Map #:

Domestic activity will include sawlog and fuelwood harvesting by chainsaw with extraction by snowmobile or ATV. Some small scale commercial harvesting (<25m³/permit) may be permitted.

Harvest Block	arvest Block Domestic DomesticVolume		Commercial	Commercial Volume	
	Permits/year	5 years (m3)	Permits/year	5 years (m3)	
CC03507	56	4480	1	100	
CC03508	121	9680	1	125	
CC03510	61	4880	1	125	

Silviculture Activities:

Reconnaissance surveys will be carried out on existing and new cutovers and regenerating stands to determine the need for planting and/or thinning. Suitable cutovers that are not satisfactorily regenerated will be candidates for site preparation and planting and/or gap planting and suitable regenerating stands will be candidates for thinning. All potential silviculture areas are identified on the operating area maps as proposed harvest areas, recent cuts and immature stands.

Primary Forest Access Road Construction:

Non Timber Considerations and Mitigations: Marystown Mapsheet

Deadwood and Blowdowns: The cutting of deadwood and blowdown is permitted in areas outside of designated domestic harvest blocks, but not within areas designated for no harvest. Scheduled Salmon Rivers: 100 meter no cut buffer


Water bodies: A minimum 20 metre buffer will be maintained on both sides of all rivers. brooks, ponds or other water bodies that are shown on 1:50,000 Topographic maps.

Trails: There will be no cutting within 100 meters of Newfoundland Trailway. There will be no cutting within 30 meters of a recreational trail identified on the domestic area map.

Cottage Areas: There will be no cutting within 100 meters of a cabin development area and 20 meters of a registered legal cabin. Domestic cutting permits can be obtained to allow the cutting of timber on valid "license to occupy" by the license holder.

Raptor Nest: No forestry activity is to occur within 800 meters of a bald eagle or osprey nest during the nesting season (Mar 15 to July 31) and 200 meters during the remainder of the year. Protected Public Water Supply Areas: There will be no cutting within protected water supplies in Forest Management District 03.

Municipality Concerns:.



Operating Area Name:	Domestic Harvesting Area #:
Boat Harbour	CC03511
St. Bernard's	CC03513
Bay L'Argent	CC03514
Baie De L'eau	CC03515
NFS Inventory Map #:	NTS Map #:
	•

Domestic activity will include sawlog and fuelwood harvesting by chainsaw with extraction by snowmobile or ATV. Some small scale commercial harvesting (<25m³/permit) may be permitted.

Harvest Block	Domestic Permits/year	DomesticVolume 5 years (m3)	Commercial Permits/year	Commercial Volume 5 years (m3)
CC03511	70	5600	3	500
CC03513	24	1920	1	100
CC03514	30	2400		
CC03515	14	1120		

Silviculture Activities:

Reconnaissance surveys will be carried out on existing and new cutovers and regenerating stands to determine the need for planting and/or thinning. Suitable cutovers that are not satisfactorily regenerated will be candidates for site preparation and planting and/or gap planting and suitable regenerating stands will be candidates for thinning. All potential silviculture areas are identified on the operating area maps as proposed harvest areas, recent cuts and immature stands.

Primary	Fores	t Access	Road Con	struction:		
None.						

Non Timber Considerations and Mitigations: Baie De L'eau Mapsheet

Deadwood and Blowdowns: The cutting of deadwood and blowdown is permitted in areas outside of designated domestic harvest blocks, but not within areas designated for no harvest.


Scheduled Salmon Rivers: 100 meter no cut buffer

Water bodies: A minimum **20 metre** buffer will be maintained on both sides of all rivers, brooks, ponds or other water bodies that are shown on 1:50,000 Topographic maps.

Trails: There will be no cutting within **100 meters** of Newfoundland Trailway. There will be no cutting within **30 meters** of a recreational trail identified on the domestic area map.

Cottage Areas: There will be no cutting within 100 meters of a cabin development area and 20 meters of a registered legal cabin. Domestic cutting permits can be obtained to allow the cutting of timber on valid "license to occupy" by the license holder.

Raptor Nest: No forestry activity is to occur within **800 meters** of a bald eagle or osprey nest during the nesting season (Mar 15 to July 31) and **200 meters** during the remainder of the year. **Protected Public Water Supply Areas**: There will be no cutting within protected water supplies in Forest Management District 03.



Operating Area Name: Petite Forte	Domestic Harvesting Area #: CC03512
NFS Inventory Map #:	NTS Map #:

Domestic activity will include sawlog and fuelwood harvesting by chainsaw with extraction by snowmobile or ATV. Some small scale commercial harvesting (<25m³/permit) may be permitted.

Harvest Block	Domestic DomesticVolume Commercial		Commercial Volume	
	Permits/year	5 years (m3)	Permits/year	5 years (m3)
CC03512	25	2000		

Silviculture Activities:

Reconnaissance surveys will be carried out on existing and new cutovers and regenerating stands to determine the need for planting and/or thinning. Suitable cutovers that are not satisfactorily regenerated will be candidates for site preparation and planting and/or gap planting and suitable regenerating stands will be candidates for thinning. All potential silviculture areas are identified on the operating area maps as proposed harvest areas, recent cuts and immature stands.

Primary Forest Access Road Construction:

Non Timber Considerations and Mitigations: Petite Forte Mapsheet

Deadwood and Blowdowns: The cutting of deadwood and blowdown is permitted in areas outside of designated domestic harvest blocks, but not within areas designated for no harvest.


Scheduled Salmon Rivers: 100 meter no cut buffer

Water bodies: A minimum **20 metre** buffer will be maintained on both sides of all rivers, brooks, ponds or other water bodies that are shown on 1:50,000 Topographic maps.

Trails: There will be no cutting within **100 meters** of Newfoundland Trailway. There will be no cutting within **30 meters** of a recreational trail identified on the domestic area map.

Cottage Areas: There will be no cutting within 100 meters of a cabin development area and 20 meters of a registered legal cabin. Domestic cutting permits can be obtained to allow the cutting of timber on valid "license to occupy" by the license holder.

Raptor Nest: No forestry activity is to occur within **800 meters** of a bald eagle or osprey nest during the nesting season (Mar 15 to July 31) and **200 meters** during the remainder of the year. **Protected Public Water Supply Areas**: There will be no cutting within protected water supplies in Forest Management District 03.



Operating Area Name:	Domestic Harvesting Area #:
Terrenceville	CC03516
English Harbour East	CC03517
Grand LePierre	CC03518
NFS Inventory Map #:	NTS Map #:
	·

Domestic activity will include sawlog and fuelwood harvesting by chainsaw with extraction by snowmobile or ATV. Some small scale commercial harvesting ($<25m^3/permit$) may be permitted.

Harvest Block	Domestic	DomesticVolume	Commercial	Commercial Volume
	Permits/year	5 years (m3)	Permits/year	5 years (m3)
CC03516	29	2320	1	150
CC03517	3	240		
CC03518	17	1360	1	150

Silviculture Activities:

Reconnaissance surveys will be carried out on existing and new cutovers and regenerating stands to determine the need for planting and/or thinning. Suitable cutovers that are not satisfactorily regenerated will be candidates for site preparation and planting and/or gap planting and suitable regenerating stands will be candidates for thinning. All potential silviculture areas are identified on the operating area maps as proposed harvest areas, recent cuts and immature stands.

Primary Forest Access Road Construction:

Non Timber Considerations and Mitigations: Terrenceville Mapsheet

Deadwood and Blowdowns: The cutting of deadwood and blowdown is permitted in areas outside of designated domestic harvest blocks, but not within areas designated for no harvest.

Scheduled Salmon Rivers: 100 meter no cut buffer


Water bodies: A minimum **20 metre** buffer will be maintained on both sides of all rivers, brooks, ponds or other water bodies that are shown on 1:50,000 Topographic maps.

Trails: There will be no cutting within **100 meters** of Newfoundland Trailway. There will be no cutting within **30 meters** of a recreational trail identified on the domestic area map.

Cottage Areas: There will be no cutting within 100 meters of a cabin development area and 20 meters of a registered legal cabin. Domestic cutting permits can be obtained to allow the cutting of timber on valid "license to occupy" by the license holder.

Raptor Nest: No forestry activity is to occur within **800 meters** of a bald eagle or osprey nest during the nesting season (Mar 15 to July 31) and **200 meters** during the remainder of the year. **Protected Public Water Supply Areas**: There will be no cutting within protected water supplies in Forest Management District 03.

Municipality Concerns: CC03516 - No cutting within Town Water Reservoir on slopes between Pardy's Point and Big Southeast Brook



Operating Area Name:	Domestic Harvesting Area #:
Monkstown Road	CC03519
Monkstown	CC03520
Sandy Harbour River	CC03521
NFS Inventory Map #:	NTS Map #:

Domestic activity will include sawlog and fuelwood harvesting by chainsaw with extraction by snowmobile or ATV. Some small scale commercial harvesting (<25m³/permit) may be permitted.

Harvest Block	Domestic	DomesticVolume	Commercial	Commercial Volume
	Permits/year	5 years (m3)	Permits/year	5 years (m3)
CC03519	5	400		
CC03520	18	1440	1	125
CC03521	1	80		

Silviculture Activities:

Reconnaissance surveys will be carried out on existing and new cutovers and regenerating stands to determine the need for planting and/or thinning. Suitable cutovers that are not satisfactorily regenerated will be candidates for site preparation and planting and/or gap planting and suitable regenerating stands will be candidates for thinning. All potential silviculture areas are identified on the operating area maps as proposed harvest areas, recent cuts and immature stands.

Primary Forest Access Road Construction:		
None.		

Non Timber Considerations and Mitigations: Monkstown Mapsheet

Deadwood and Blowdowns: The cutting of deadwood and blowdown is permitted in areas outside of designated domestic harvest blocks, but not within areas designated for no harvest.

Scheduled Salmon Rivers: 100 meter no cut buffer

Water bodies: A minimum **20 metre** buffer will be maintained on both sides of all rivers, brooks, ponds or other water bodies that are shown on 1:50,000 Topographic maps.

Trails: There will be no cutting within **100 meters** of Newfoundland Trailway. There will be no cutting within **30 meters** of a recreational trail identified on the domestic area map.

Cottage Areas: There will be no cutting within 100 meters of a cabin development area and 20 meters of a registered legal cabin. Domestic cutting permits can be obtained to allow the cutting of timber on valid "license to occupy" by the license holder.

Raptor Nest: No forestry activity is to occur within **800 meters** of a bald eagle or osprey nest during the nesting season (Mar 15 to July 31) and **200 meters** during the remainder of the year. **Protected Public Water Supply Areas**: There will be no cutting within protected water supplies in Forest Management District 03.

