# TOWN OF ST. LAWRENCE DEVELOPMENT REGULATIONS

In Effect: December 27, 2013 (published in Newfoundland and Labrador Gazette)

# URBAN AND RURAL PLANNING ACT RESOLUTION TO ADOPT TOWN OF ST. LAWRENCE DEVELOPMENT REGULATIONS 2012

Under the authority of Section 16 of the Urban and Rural Planning Act 2000, the Town Council of St. Lawrence adopts the Town of St. Lawrence Development Regulations 2012.

Adopted by the Town Council of St. Lawrence on the 8th day of October, 2013.

Signed and sealed this 5th day of November, 2013.

Mayor:

Paul Pike

Greg Quirke

Clerk:

CANADIAN INSTITUTE OF PLANNERS CERTIFICATION

I certify that the attached Development Regulations have been prepared in accordance with the web free entry of the Urban and Rural Planning Act 2000.

MCIP:

# URBAN AND RURAL PLANNING ACT RESOLUTION TO APPROVE TOWN OF ST. LAWRENCE DEVELOPMENT REGULATIONS 2012

Under the authority of Section 16, Section 17 and Section 18 of the Urban and Rural Planning Act 2000, the Town Council of St. Lawrence

- adopted the Town of St. Lawrence Development Regulations 2012 on the 8<sup>th</sup> day of October, 2013.
- b) gave notice of the adoption of the Town of St. Lawrence Development Regulations 2012 by advertisement inserted on the 22<sup>nd</sup> day of October, 2013 and the 29<sup>th</sup> day of October, 2013 in the Southern Gazette newspaper.
- c) set the 6<sup>th</sup> day of November, 2013 at 7:30 p.m. at the Town Hall, St. Lawrence for the holding of a public hearing to consider objections and submissions.

Now under the authority of Section 23 of the *Urban and Rural Planning Act 2000*, on the 5<sup>th</sup> day of November, 2013 the Town Council of St. Lawrence approves the Town of St. Lawrence Development Regulations 2012.

SIGNED AND SEALED this 5th day of November, 2013	
SIGNED AND SHALED this 5" day of November, 2013	
Mayor: Paul Pike	
Clerk: Greg Quirke	
Descopment Regulation/Amendment REGISTERED	
Sante H435 2013 - 612 Sate December 6 203	

# **TABLE OF CONTENTS – Page** 1

1.	Short Title	1
2.	Interpretation	1
3.	Commencement	1
4.	Urban and Rural Planning Act 2000 - Ministerial Development Regulations	1
5.	Municipal Code and Regulations	1
6.	Town	
PART I	- GENERAL REGULATIONS	
7.	Compliance with Regulations	
8.	Permit Required	
9.	Permit to be Issued	
10.	Permit not to be Issued in Certain Cases	2
11.	Discretionary Powers of Town	
12.	Variances by Town	
13.	Service Levy	
14.	Financial Guarantees by Developer	
15.	Dedication of Land for Park Land or Public Use	
16.	Reinstatement of Land	
17.	Form of Application	
18.	Register of Application	
19.	Deferment of Application	
20.	Approval in Principle	
21.	Development Permit	
22.	Development Permit – Temporary Use	
23.	Reasons for Refusing Permit	
24.	Notice of Application	
25.	Right of Entry	
26.	Record of Violations	
27.	Stop Work Order and Prosecution	
28.	Appeals	
	- GENERAL DEVELOPMENT STANDARDS	
29.	Access to Adjoining Properties	
30.	Accesses and Driveways	
31.	Accessory Buildings – Dwellings	
32.	Accessory Buildings – Non-Dwelling and Non-Apartment Building Uses	
33.	Accessory Uses	
34.	Advertisements	
35.	Archaeological and Heritage Sites	
36.	Building Line and Setback	
37.	Building Near Highways Regulation – Highway 220	
38.	Buildings on a Lot	
39.	Comprehensive Development	
40.	Family and Group Care Centres	
41.	Forestry Development	15

# **TABLE OF CONTENTS – Page** 2

42.	Groundwater Supply Assessment – New and Existing Subdivisions	16
43.	Height Exceptions – Structures	16
44.	Home Business Accessory Use	16
45.	Livestock and Agriculture	17
46.	Lot Area	
47.	Lot Area and Size Exceptions	
48.	Lot Frontage	
49.	Mineral Exploration	
50.	Non-Conforming Uses	
51.	Offensive and Dangerous Uses	
52.	Protected Road Zoning Plan – Highway 220 – Burin Peninsula Highway	
53.	Recreational Trails	
54.	Residential Buffer	
55.	Screening and Landscaping	
56.	Site Development, Hazard Areas and Development Along Marine Coastline.	
57.	Site Development – Fill and Landscaping Permit Requirements	
58.	Site Development – Quarry and Soil Removal	
59.	Street Construction Standards	
60.	Subsidiary Apartment	
61.	Unsubdivided Land	
62.	Uses Permitted In All Zones	
63.	Utilities – Wind Mills, Wind Farms, Other Energy Sources	
64.	Water Bodies	
	III – ADVERTISEMENTS	
65.	<b>5</b>	
	(1) Permit Required	
	(2) Form of Application	
	<ul><li>(3) Advertisements in Street Reservation</li><li>(4) Permit Valid for Limited Period</li></ul>	
		_
	<ul><li>(5) Advertisements, Non-Compliant</li><li>(6) Removal of Hazardous Advertisements</li></ul>	
		_
	· '	
66.	(9) Signs or Advertisements Not Specifically Covered	
67.	Advertisements and Signs near Highways	
_	IV - SUBDIVISION OF LAND	
68.	Permit Required and Sureties	
69.	Services to be Provided	
70.	Payment of Service Levies and Other Charges	
70. 71.	Issue of Permit Subject to Considerations	
72.	Groundwater Supply Assessment – New and Existing Subdivisions	33
73.	Building Permits Required	
74.	Form of Application	

# **TABLE OF CONTENTS - Page** 3

75. Subdivision Subject to Zoning	33
76. Building Lines	33
77. Land for Park Land or Other Public Use	33
78. Structure in Street Reservation	34
79. Subdivision Design Standards	35
80. Engineer to Design Works and Certify Construction Layout	37
81. Developer to Pay Engineer's Fees and Charges	37
82. Street Works May Be Deferred	
83. Transfer of Streets and Utilities to Town	38
84. Restriction on Sale of Lots	38
PART V - USE ZONES	40
85. Use Zones	40
86. Use Classes	
87. Permitted Uses	
88. Discretionary Uses	
89. Uses Not Permitted	
SCHEDULE A – DEFINITIONS	
SCHEDULE B - CLASSIFICATION OF USES OF LAND AND BUILDINGS	
SCHEDULE C – USE ZONE SCHEDULES	
RESIDENTIAL (RES) ZONE	
MIXED DEVELOPMENT (MD) ZONE	
PUBLIC (PU) ZONE	
INDUSTRIAL (IND) ZONE	
MINING (MIN) ZONE	
RURAL (RU) ZONE	
SEASONAL RESIDENCES (SR) ZONE	
SOLID WASTE DISPOSAL (SWD) ZONE	
WATERSHED CONSERVATION (WC) ZONE	80
PROTECTED PUBLIC WATER SUPPLY (PPWS) ZONE	
ENVIRONMENTAL PROTECTION (EP) ZONE	
ENVIRONMENTAL PROTECTION – MANAGEMENT UNIT (EP-MU) ZONE	
SCHEDULE D	87
OFF-STREET PARKING REQUIREMENTS	
SCHEDULE E - WATERWAYS AND WETLANDS - W.R. 97-1 AND W.R. 97-2	90

Maps – Land Use Zoning Maps 1and 2

# TOWN OF ST. LAWRENCE MUNICIPAL PLAN DEVELOPMENT REGULATIONS APPLICATION

#### 1. Short Title

These Regulations may be cited as the St. Lawrence Development Regulations.

#### 2. Interpretation

- (1) Words and phrases used in these Regulations shall have the meanings ascribed to them in Words and phrases not defined in Schedule A shall have the meanings that are commonly assigned to them in the context in which they are used in the Regulations.
- (2) Schedule A.

#### 3. Commencement

These Regulations come into effect throughout the St. Lawrence Municipal Planning Area, hereinafter referred to as the Planning Area, on the date of publication of a notice to that effect in the Newfoundland and Labrador Gazette.

## 4. Urban and Rural Planning Act 2000 - Ministerial Development Regulations

Newfoundland Regulation 3/01, Development Regulations under the Urban and Rural Planning Act 2000 (Ministerial Development Regulations), enacted under Section 36 of the Act, shall apply to development within the Planning Area. Where there is a conflict between the Ministerial and the Town's Development Regulations, the Ministerial Development Regulations shall prevail. The Ministerial Development Regulations are included with the St. Lawrence Development Regulations.

#### 5. Municipal Code and Regulations

The Building Code including the Plumbing Code, the Fire Code, the Electrical Code, and any other ancillary code and any Building Regulations, Waste Disposal Regulation and/or any other municipal regulations regulating or controlling the development, conservation and use of land in force in the Town of St. Lawrence, shall, under these Regulations apply to the entire Planning Area.

#### 6. Town

In these Regulations, "Town" means the Council of the Town of St. Lawrence.

#### **PART I – GENERAL REGULATIONS**

# 7. Compliance with Regulations

No development shall be carried out within the Planning Area except in accordance with these Regulations.

# 8. Permit Required

No person shall carry out any development within the Planning Area except where otherwise provided in these Regulations unless a permit for the development has been issued by the Town.

#### 9. Permit to be Issued

Subject to Regulations 10 and 11, a permit shall be issued for development within the Planning Area which conforms to the requirements of these Regulations.

#### 10. Permit not to be Issued in Certain Cases

Unless the applicant contracts to pay the full cost of construction of the services deemed necessary by the Town and such cost shall attach to and upon the property in respect of which it is imposed, neither a permit nor approval in principle shall be issued for development within the Planning Area when, in the opinion of the Town it is premature by reason of the site:

- a) lacking adequate road access, power, drainage, sanitary facilities, or domestic water supply;
- b) or being beyond the natural development of the area at the time of application.

# 11. Discretionary Powers of Town

In considering an application for a permit or for approval in principle to carry out development, the Town shall:

- a) Take into account the policies expressed in the Municipal Plan and any further scheme, plan or regulations pursuant thereto; and,
- b) Assess the general appearance of the development of the area, the amenity of the surroundings, availability of utilities, public safety and convenience, and any other considerations which are, in its opinion,

material; and,

Notwithstanding the conformity of the application with the requirements of these Regulations, the Town may, in its discretion, and as a result of its consideration of the matters set out in this Regulation, conditionally approve or refuse the application.

However, the exercise of this discretionary power does not enable the Town to allow a permitted use or discretionary use which is not permitted under Schedule C or other Regulation.

# 12. Variances by Town

- (1) See Ministerial Development Regulations, Section 12.
- (2) Where an approval or a permit cannot be given by the Town because a proposed development does not comply with development standards set out in these Regulations, the Town may, in its discretion, vary the applicable development standards to a maximum of 10%, if, in the Town's opinion, compliance with the development standards would prejudice the proper development of the land, building or structure in question or would be contrary to the public interest.
- (3) The Town shall not allow a variance from development standards set out in these Regulations if that variance, when considered together with other variances made or to be made with respect to the same land, building or structure, would have a cumulative effect that is greater than a 10% variance even though the individual variances are separately not greater than 10%.
- (4) The Town shall not permit a variance from the development standards where the proposed development would increase the non conformity of an existing development.
- (5) Public Notice When a variance is necessary under this Regulation, the Town shall, at the expense of the applicant, give written notice to the property owners in the immediate vicinity of the proposed variance.

#### 13. Service Levy

The Town may require a developer to pay a service levy where development is made possible or where the density of potential development is increased, or where the value of property is enhanced by the carrying out of public works either on or off the site of the

# development.

- (1) A service levy shall not exceed the cost, or estimated cost, including finance charges to the Town of constructing or improving the public works referred to in Regulation 13(1) that are necessary for the real property to be developed in accordance with the standards required by the Town and for uses that are permitted on that real property.
- (2) A service levy shall be assessed on the real property based on:
  - a) the amount of real property benefited by the public works related to all the real property so benefited; and,
  - b) the density of development made capable or increased by the public work.
- (3) The Town may require a service levy to be paid by the owner of the real property at:
  - a) the time the levy is imposed;
  - b) the time development of the real property commences;
  - c) the time development of the real property is completed; or,
  - d) such other time as the Town may decide.

#### 14. Financial Guarantees by Developer

- (1) The Town may require a developer before commencing a development to make such financial provisions and/or enter into such agreements as may be required to guarantee the payment of service levies, ensure site reinstatement, and to enforce the carrying out of any other condition attached to a permit or licence.
- (2) The financial provisions pursuant to Regulation 14(1) may be made in the form of:
  - a) a cash deposit from the developer, to be held by the Town, or:
  - b) a guarantee by a bank, or other institution acceptable to the Town, for expenditures by the developer, or;
  - c) a performance bond provided by an insurance company or a bank, or;
  - d) an annual contribution to a sinking fund held by the Town.
- (3) Financial Guarantees Mineral Workings
  - a) The developer shall provide a financial guarantee in the form of a performance bond or unconditional and irrevocable letter of credit or other

form acceptable to the Town for an amount to cover the cost of restoring or landscaping the site after the quarry operations have ended or the site is abandoned by the applicant.

b) The financial guarantee shall be returned when the Reclamation Plan has been carried out or the development terminated and any conditions attached to the development permit have been met to the satisfaction of the Town.

#### 15. Dedication of Land for Park Land or Public Use

In addition to the requirements for dedication of land under Part IV (Subdivisions), the Town may require the dedication of a percentage of the land area of any subdivision or other development for park land or other public use, and such land shall be conveyed to the Town in accordance with Section 37 of the Act.

Unless the Town decides otherwise, land that is dedicated for park land or other public use will not include land that the Town requires to be set aside for storm water management, roads, public services, public utilities or environmental protection and that this shall be in addition to whatever land the Town may require under Section 37 of the Act.

#### 16. Reinstatement of Land

Where the use of land is discontinued or the intensity of its use is decreased, the Town may order the developer, the occupier of the site, or the owner or all of them to reinstate the site, to remove all or any buildings or erections, to cover or fill all wells or excavations, and to close all or any accesses, or to do any of these things or all of them, as the case may be, and the developer, occupier or owner shall carry out the order of the Town and shall put the site in a clean and sanitary condition to the satisfaction of the Town.

# 17. Form of Application

(1) An application for a development permit or for Approval in Principle shall be made only by the owner or by a person authorized by the owner to the Town on such form as may be prescribed by the Town, and every application shall include such plans, specifications and drawings as the Town may require, and be accompanied by the permit fee required by the Town. (2) The Town shall, on request, supply to every applicant a copy of the application forms referred to in Regulation 17(1) and a description of the plans, specifications and drawings required to be provided with the application

## 18. Register of Application

The Town shall keep a public register of all applications for development, and shall enter therein the Town's decision upon each application and the result of any appeal from that decision.

# 19. Deferment of Application

- (1) The Town may, with the written agreement of the applicant, defer consideration of an application.
- (2) Applications properly submitted in accordance with these Regulations which have not been determined by the Town and on which a decision has not been communicated to the applicant within eight weeks of the receipt thereof by the Town, and on which consideration has not been deferred in accordance with Regulation 19(1), shall be deemed to be refused.

# 20. Approval in Principle

- (1) The Town may grant Approval in Principle for subdivision or any other development, if, after considering an application for Approval in Principle made under these Regulations, it is satisfied that the proposed development is, subject to the approval of detailed plans, in compliance with these Regulations.
- (2) Where Approval in Principle is granted under this Regulation, it shall be subject to the subsequent approval by the Town of such details as may be listed in the Approval in Principle, which shall also specify that further application for approval of these details shall be received not later than two years from the grant of Approval in Principle.
- (3) An Approval in Principle or conditions attached thereto is subject to appeal under the Act.
- (4) Notwithstanding an Approval in Principle, no work shall commence until a Development Permit or other permit has been issued by the Town.

## 21. Development Permit

- (1) A plan or drawing which has been approved by the Town and which bears a mark and/or signature indicating such approval together with a permit shall be deemed to be permission to develop land in accordance with these Regulations but such permission shall not relieve the applicant from full responsibility for obtaining permits or approvals under any other regulation or statute prior to commencing the development; from having the work carried out in accordance with these Regulations or any other regulations or statutes and from compliance with all conditions imposed thereunder.
- (2) The Town may attach to a permit such conditions as it deems fit in order to ensure that the proposed development will be in accordance with the purposes and intent of these Regulations.
- (3) A permit is valid for a specified period, not to exceed two years. If the development has not commenced, the permit may be renewed for a further period not in excess of one year, but a permit shall not be renewed more than once, except in the case of a permit for an advertisement, which may be renewed in accordance with Part III of these Regulations.
- (4) The approval of any application and plans or drawings or the issue of a permit shall not prevent the Town from thereafter requiring the correction of errors, or from ordering the cessation, removal of, or remedial work on any development being carried out in the event that the same is in violation of this or any other regulations or statute.
- (5) The Town may revoke a permit for failure by the holder of it to comply with these Regulations or any condition attached to the permit or where the permit was issued in error or was issued on the basis of incorrect information.
- (6) No person shall erase, alter or modify any drawing or specifications upon which a permit to develop has been issued by the Town.
- (7) There shall be kept available on the premises where any work, matter or thing in being done for which a permit has been issued, a copy of the permit and any plans, drawings or specifications on which the issue of the permit was based during the whole progress of the work, or the doing of the matter or thing until completion.
- (8) A Development Permit or permit or conditions attached thereto is subject to appeal.

# 22. Development Permit – Temporary Use

The Town may in its discretion issue a permit for a temporary use such as an outdoor market, a temporary shelter for a vehicle or a boat, and other permissible uses which have a limited and fixed term. The permit shall specify its duration, and upon expiry of the permit, the use shall be removed. In no case shall the term of a temporary permit exceed two years, which may be extended in writing by the Town for a further period as specified not exceeding two years. This clause does not apply to advertisements which are covered under Part III of the Development Regulations.

# 23. Reasons for Refusing Permit

The Town shall, when refusing to issue a permit or attaching conditions to a permit, state the reasons for so doing.

#### 24. Notice of Application

When a change in nonconforming use is to be considered (see also Ministerial Development Regulations), when the development proposed is listed as a discretionary use in Schedule C of the Regulations or where otherwise the Town is exercising its discretion under these Regulations, the Town shall, at the expense of the applicant, or at its own expense where necessary, give notice of an application for a permit or for Approval in Principle, by public advertisement in a newspaper circulating in the area or by any other means deemed necessary.

When a variance is necessary under Regulation 12 (see also Ministerial Development Regulations), the Town shall, at the expense of the applicant, give written notice to the property owners in the immediate vicinity of the proposed variance.

## 25. Right of Entry

Any official authorized by the Town may enter upon any public or private land and may at all reasonable times enter any development or building upon the land for the purpose of making surveys or examinations or obtaining information relative to the carrying out of any development, construction, alteration, repair, or any other works whatsoever which the Town is empowered to regulate.

#### 26. Record of Violations

Every inspector shall keep a record of any violation of these Regulations, which comes to his knowledge, and report that violation to the Town.

# 27. Stop Work Order and Prosecution

- (1) Where a person begins a development contrary or apparently contrary to these Regulations, the Town may order that person to stop the development or work connected therewith pending final adjudication in any prosecution arising out of the development.
- (2) A person who does not comply with an order made under Regulation 27(1) is guilty of an offence under the provisions of the Act.

## 28. Appeals

See Ministerial Development Regulations- Sections 5 to 11.

Where an appeal lodged under Section 42 of the Urban and Rural Planning Act 2000 has been successful, the fee paid by the appellant shall be reimbursed by the Town.

#### PART II - GENERAL DEVELOPMENT STANDARDS

#### 29. Access to Adjoining Properties

- (1) In order to facilitate the development of the Town and Planning Area and to provide improved access throughout the community, as a condition of approval of a development and/or a subdivision the Town may require that the developer provide suitable public access to adjoining properties.
- (2) The minimum right of way for such access shall be 15 metres.
- (3) The right of way shall be deeded to the Town, although this right of way shall not be developed or maintained by the Town until such time as the Town deems necessary.
- (4) See also Part IV Subdivision of Land.

#### 30. Accesses and Driveways

- (1) An access or driveway to a street from a property shall be located to the specification of the Town so as to ensure the greatest possible convenience and safety of the street system.
- (2) No vehicular access or driveway shall be closer than 10 metres to the street line of any street intersection.
- (3) An access to a Provincial highway shall be approved by the Department of Transportation and Works before a permit is issued by the Town.

#### 31. Accessory Buildings – Dwellings

#### (1) General

Accessory buildings shall be clearly incidental and complementary to the use of the dwelling in character, use and size, and shall be contained on the same lot as the dwelling.

Accessory Buildings shall be compatible in terms of design and appearance with the dwelling on the lot. Furthermore, the appearance and use of the accessory building shall be compatible with the neighbouring residential development.

- No utility trailer, trailer, vehicle or similar entity shall be used as an accessory building.
- (2) Minimum Building Line Setback Unless otherwise determined by the Town under Clause (3) below, no accessory building or part thereof shall project in front of any dwelling or the building line setback, whichever is the greater distance from the front or flanking road lot line.
- (3) Minimum Building Line Setback in Front of Dwelling Where the dwelling is set well back of the minimum building line, and provided that the Town is satisfied that erecting an accessory building in front of the dwelling is in keeping with the general appearance of the area, the Town may permit an accessory building to be erected between the dwelling and the minimum building line as set out in Schedule C.
- (4) <u>Maximum Lot Coverage</u> The lot coverage of all accessory buildings combined shall not exceed 10%.
- (5) <u>Maximum Height</u> The maximum height of an accessory building shall not exceed 5 metres.
- (6) Minimum Side Yard The minimum side yard for an accessory building is 1 metre or the side yard of the dwelling, whichever is greater.
- (7) <u>Minimum Side Yard Flanking Road Corner Lot</u> The minimum side yard for an accessory building located on the flanking road side of a dwelling shall be the same as set out for the dwelling under Schedule C.
- (8) Minimum Rear Yard The minimum rear yard for an accessory building shall be 1 metre.
- (9) Minimum Separation Distance from Principal Building The minimum separation distance from a principal building shall be 1 metre.

# 32. Accessory Buildings – Non-Dwelling and Non-Apartment Building Uses

- (1) This Regulation sets out the requirements for accessory buildings for non-dwelling uses, that is, uses not included under Regulation 31.
- (2) <u>General</u> Accessory buildings shall be clearly incidental and complementary to the use of the principal buildings in character, use and size, and shall be contained on the same lot as the principal building or buildings.

- (3) <u>Utility Trailer, Etc.</u> No utility trailer, trailer, vehicle or similar entity shall be used as an accessory building except at the discretion of the Town when the Town is satisfied that such structure does not abut a residential property and that it is compatible with the use and appearance of nearby properties.
- (4) Minimum Building Line The minimum building line (distance from the front lot line) for an accessory building shall be as that set out in the Schedule C Use Zone for principal and other buildings.
- (5) Minimum Side Yard The minimum side yard for an accessory building shall be 1metre or the minimum side yard under Schedule C for the principal building, whichever is greater. The accessory building shall not be closer to a flanking road on corner lot than that set out for the principal building under Schedule C.
- (6) Minimum Rear Yard The minimum rear yard for an accessory building shall be 1 metre, or, at the discretion of the Town, greater where the maximum height under Clause (9) of this Regulation has been increased.
- (7) <u>Maximum Lot Coverage</u> Provided that the total lot coverage of all buildings on the property does not exceed 33%, no lot coverage requirements are set out for an accessory building or buildings.
- (8) <u>Minimum Separation Distance from Principal Building</u> Accessory buildings shall maintain the minimum separation distance from a principal building required by the Building Code or 3 metres, whichever is greater.
- (9) Maximum Height The maximum height of an accessory building shall be 5 metres unless otherwise determined at the discretion of the Town, and provided that the Town is satisfied that the taller structure is compatible with use and appearance of nearby properties.

# 33. Accessory Uses

See also Schedule A.

Subject to Schedule C, uses accessory to a permitted or discretionary use can be permitted in any zone, for example:

- a) facilities for the serving of food and alcoholic beverages in an arena or other place of assembly, museum, marina, or hotel ('commercial – residential' under Schedule B);
- b) vehicle repair facilities within a shop, such as a major retail outlet, or

automobile dealership;

- c) a gift or souvenir shop in a museum, hotel or other establishment;
- d) office and/or a small convenience store or catering establishment in a campground;
- e) a dock or wharf or stage associated with a permitted or discretionary use;
- f) an accessory dwelling or accessory dwelling unit, such as a caretaker's dwelling or dwelling unit;
- g) a subsidiary apartment in a single dwelling;
- h) a business conducted in a dwelling or a building accessory to a dwelling conducted by a resident of a dwelling and compatible with the primary residential use of the property (home business);
- i) a solar panel, satellite dish or similar device attached to a building.

These accessory uses shall be clearly subsidiary to and controlled so as to be compatible with the primary use and the use of nearby properties.

#### 34. Advertisements

Advertisements shall not be erected or displayed except in accordance with Part III of these Regulations.

## 35. Archaeological and Heritage Sites

- (1) If an archaeological site or historical artefacts are discovered during construction, development shall stop and the Provincial Archaeology Office of the Department of Tourism, Culture and Recreation consulted. Development shall not proceed until the Provincial Archaeology Office has evaluated the site.
- (2) Before approval is granted for a major development, such as a subdivision, or a new commercial or public building, the application shall be referred to the Provincial Archaeology Office for investigation.
- (3) The Provincial Archaeology Office has identified three archaeological sites which are located around Little St. Lawrence Harbour and that are protected under the Historic Resources Act RSNL 1990 CHAPTER H-4. One of these which is located in the Town off Highway 220 is a former whaling station, and the other two which are located on a peninsula ('The Peninsula' on the maps) jutting into the Little St. Lawrence Harbour are the remnants of the Newman Company fishing premises, and the other is a cannon.

- (4) These sites are protected by buffers as shown on Land Use Zoning Map 2 wherein all development must be referred to the Provincial Archaeology Office for review and approval before a permit is issued by the Town. Furthermore, any development on the peninsula is to be referred to the Provincial Archaeology Office for review and approval before it is approved by the Town.
- (5) The Town may from time to time designate other heritage sites and areas under the Municipalities Act.

#### 36. Building Line and Setback

- (1) The Town, by resolution, may establish building lines on an existing or proposed street and may require any new buildings to be located on those building lines, whether or not such building lines conform to the standards set out in the tables under Schedule C of these Regulations.
- (2) The building line setback is measured from the property line along a road.
- (3) The building line along Provincial highways shall not be less than that specified under the Provincial Building Near Highways Regulations.

#### 37. Building Near Highways Regulation – Highway 220

No development within 20 metres of the centre-line of Highway 220 shall be allowed unless permission is obtained from the Department of Transportation and Works.

Access to Highway 220 must be approved by the Department of Transportation and Works before a permit is issued by the Town.

# 38. Buildings on a Lot

- (1) Except for single dwellings, more than one principal or main building may be permitted on a lot provided that the requirements of Schedule C are satisfied. However, more than one single dwelling can be permitted on lot where it forms part of a comprehensive development.
- (2) Sufficient area shall be reserved to satisfy the yard and other allowances called for in the Use Zone in which the lot is located and the allowances shall be retained when the adjacent land is developed.

## 39. Comprehensive Development

The Town may in its discretion permit a large scale private or public comprehensive development that does not meet the requirements of these Development Regulations for frontage on a publicly owned and maintained road ('public road'), lot size, lot frontage, minimum or maximum building line setback, side yard width and rear yard depth, provided that:

- a) the Town is satisfied that either the site conditions are such that the standard requirements could not be met, or, the quality of the development would be greater than could otherwise occur through the application of the standard requirements;
- b) a comprehensive development plan of the property has been granted Approval in Principle by the Town, along with other approvals before permits are issued for development;
- c) the comprehensive development itself has frontage on a public road and the development is connected to the municipal water and sewer system;
- d) the development is compatible with adjacent development;
- e) there are at least two (2) developments within the comprehensive development and the land area of the development is at least one (1) hectare;
- f) the property is situated within the town or municipal boundary as opposed to being outside the Town, but within, the Municipal Planning Area Boundary;
- g) where roads and services are to be installed, the developer supplies sureties to the Town as required under these Regulations or a policy adopted by the Town.

#### 40. Family and Group Care Centres

Family group care centre use is permitted in any dwelling that is adequate in size to accommodate the number of persons living in the group, inclusive of staff, provided that in the opinion of the Town, the use of the dwelling does not materially differ from, nor adversely affect, the amenities of the adjacent residences, or the neighbourhood in which it is located. The Town may require special access and safety features to be provided for the occupants before occupancy is permitted.

# 41. Forestry Development

Forestry development, including timber cutting, is subject to the approval of the Forestry Division of the Department of Natural Resources and the Town.

## 42. Groundwater Supply Assessment – New and Existing Subdivisions

The approval of new unserviced subdivisions or the addition of unserviced lots to existing unserviced subdivisions require that a groundwater assessment be done to determine with high probability that acceptable quality and quantity drinking water will be available to homeowners for both the short and long term. This shall be done in accordance with the Provincial Land Use Policy – 'Groundwater Supply Assessment and Reporting Guidelines for Subdivisions Serviced by Individual Private Wells' as from time to time amended and administered by the Department of Environment and Conservation, Water Resources Management Division.

No approval shall be granted by the Town for a new unserviced subdivision or the addition of unserviced lots to an existing unserviced subdivision until such time as a groundwater assessment has been carried out in accordance with the provincial land use policy referred to in the preceding paragraph and which assessment has been approved by the Department of Environment and Conservation, Water Resources Management Division.

# 43. Height Exceptions – Structures

The height requirements prescribed under Schedule C of these Regulations may be waived in the case of communications masts and antennae, flagpoles, water towers, spires, belfries, or chimneys, but any such waiver which results in an increase of more than 20% in the permitted height of the structure shall only be authorized under the provisions of Regulation 12.

## 44. Home Business Accessory Use

A Home Business shall or may only be permitted as an accessory use in a dwelling if:

- a) the primary use of the property remains residential and the scope and intensity of the use classes is compatible with the residential uses of the property and neighbourhood, and the business is operated by a resident of the dwelling;
- b) the use does not alter the residential appearance or require the external modification of the dwelling;
- c) the total floor area does not exceed 25% of the floor area of the dwelling or 45 square metres, whichever is less;
- d) sufficient off-street parking space is provided in accordance with Schedule D;
- e) no mechanical equipment is used except that reasonably compatible with the

- use of a dwelling;
- f) no wholesale or retail sale of goods is externally apparent for example, if sale of crafts occurs it does not occur through walk-in or drive-in trade;
- g) there is no outdoor storage or display;
- h) a non-illuminated identification sign not exceeding 0.28 m<sup>2</sup> in area shall be permitted on the dwelling provided that the sign is consistent with residential character of the neighbourhood;
- i) no regular parking of commercial vehicles except for one vehicle with a gross weight of no greater than one tonne will be permitted on the lot or on the road reservation adjacent to the lot;
- j) the Town may require fencing or other screening to protect the amenity of adjacent uses; and
- k) no change in type, class or extent of the use shall be permitted except in accordance with a permit issued by the Town.

# 45. Livestock and Agriculture

Livestock operations and other agricultural uses shall be approved by both the Agrifoods Development Branch of the Department of Natural Resources and the Town, together with other appropriate agencies.

#### 46. Lot Area

- (1) No lot shall be reduced in area, either by the conveyance or alienation of any portion thereof or otherwise, so that any building or structure on such lot shall have a lot coverage that exceeds, or a front yard, rear yard, side yard, frontage or lot area that is less than that permitted by these Regulations for the zone in which such lot is located.
- (2) Where any part of a lot is required by these Regulations to be reserved as a yard, it shall continue to be so used regardless of any change in the ownership of the lot or any part thereof, and shall not be deemed to form part of an adjacent lot for the purpose of computing the area thereof available for building purposes.

#### 47. Lot Area and Size Exceptions

Where, at the time of coming into effect of these Regulations, one or more lots already exist in any zone, with insufficient frontage or area to permit the owner or purchaser of such a lot or lots to comply with the provisions of these Regulations, then these Regulations shall not prevent the issuing of a permit by the Town for the erection of a building thereon, provided that the lot coverage and height are

not greater than, and the yards and floor area are not less than the standards set out in these Regulations, and that where the development lacks either or both municipal water supply or municipal sewage systems that the development is approved by Service NL.

## 48. Lot Frontage

Except where specifically provided for in the Use Zone Tables in Schedule C of these Regulations, no residential or commercial building shall be erected unless the lot on which it is situated fronts directly onto a publicly owned and maintained street. See also Regulation 39 – Comprehensive Development.

# 49. Mineral Exploration

- (1) No permit shall be issued by the Town for mineral exploration until the necessary permits and approvals have been obtained from the Department of Natural Resources and other relevant Provincial and Federal agencies.
- (2) Subject to the other provisions of the Development Regulations, mineral exploration which is not classed as development by virtue of significant or appreciable ground disturbance, construction of access roads, noise, odour and appearance can be permitted anywhere in the Planning Area, provided that adequate notification is provided to the Town.
- (3) Mineral exploration which is classed as development can be allowed in certain zones provided that adequate provision is made for buffering/and or other mitigations, including retention of trees, of impacts on existing or future urban residential, commercial, industrial, institutional and recreational areas and provided that all necessary approvals are obtained.
- (4) Higher impact mineral exploration classed as development shall be subject to conditions that control noise, appearance, duration of the drilling or excavating program and the control of other impacts that may arise. The precise nature of these controls will depend upon the location of the mineral exploration in respect to built-up areas and uses sensitive noise and ground disturbance.
- (5) Where there is to be ground disturbance, the developer shall provide a site restoration surety and/or other satisfactory guarantees of site landscaping to the Town.

#### 50. Non-Conforming Uses

- (1) This Regulation is derived from Section 108 (2) of the Urban and Rural Planning Act 2000, and Sections 14, 15, and 16 of the Ministerial Development Regulations.
- (2) Notwithstanding a plan, scheme or regulations made under the Urban and Rural Planning Act 2000, the Authority shall, in accordance with regulations made under this Act, allow a development or use of land to continue in a manner that does not conform with a regulation, scheme, or plan that applies to that land provided that the non-conforming use legally existed before the registration under Section 24 of the Act of the plan, scheme or regulations made with respect to that kind of development or use.
- (3) Notwithstanding subsection (1), a right to resume a discontinued nonconforming use of land shall not exceed one year. For the purpose of this Regulation, discontinuance of a non-conforming use begins when any one of the following conditions is met:
  - a) the building or use of land is clearly vacated or the building is demolished;
  - b) the owner or tenant has ceased paying business occupancy taxes for that use;
  - c) the owner or tenant has stated in writing that the use has ceased.
- (4) A building, structure or development that does not conform to a scheme, plan or regulations made under this Act that is allowed to continue under subsection (2):
  - a) shall not be internally or externally varied, extended or expanded unless otherwise approved by the Authority;
  - b) shall not be structurally modified except as required for the safety of the building, structure or development;
  - c) shall not be reconstructed or repaired for use in the same non-conforming manner where 50% or more of the value of that building, structure or development has been destroyed;
  - d) may have the existing use for that building, structure or development varied by the Authority to a use that is, in their opinion more compatible with a plan and regulations applicable to it;
  - e) may have the existing building extended by the Authority where, in its opinion that extension is not more than 50% of the existing building;
  - f) where the non-conformance is with respect to the standards included in development regulations, the building, structure or development shall not be expanded if the expansion would increase the non-conformity – and an expansion must comply with the development standards applicable to that building, structure or development;

- g) where the building or structure is primarily zoned and used for residential purposes, may, in accordance with the appropriate plan and regulations, be repaired or rebuilt where 50% or more of the value of that building or structure is destroyed; and
- h) a residential building or structure referred to in the above paragraph must, where being repaired or rebuilt, be repaired or rebuilt in accordance with the plan and development regulations applicable to that building or structure.
- (5) Notice and hearings on change of use Where considering a non conforming building, structure or development under clause 4 (d) of this Regulation and before making a decision to vary an existing use of that non-conforming building, structure or development, an Authority, at the applicant's expense, shall publish a notice in a newspaper circulating in the area or by other means give public notice of an application to vary the existing use of a non-conforming building, structure or development and shall consider any representations or submissions received in response to that advertisement.

#### 51. Offensive and Dangerous Uses

No building or land shall be used for any purpose which may be dangerous by causing or promoting fires or other hazards or which may emit noxious, offensive or dangerous fumes, smoke, gases, radiation, smells, ash, dust or grit, excessive noise or vibration, or create any nuisance that has an unpleasant effect on the senses unless its use is authorized by the Town and any other Authority having jurisdiction.

# 52. Protected Road Zoning Plan – Highway 220 – Burin Peninsula Highway

Highway 220, Burin Peninsula Highway, is a Protected Road under the Urban and Rural Planning Act 2000. Within the Town boundary any development within 100 metres of either side of either highway within the Town requires the approval of Service NL. Outside the Town boundary, but within the Municipal Planning Area, namely Little St. Lawrence approval of Service NL is required for any development within 150 metres of either side of Highway 220.

Signage within these Protected Road corridors is subject to the approval of Service NL.

Any building, fence, shrub or hedge within 20 metres of the centre-line of Highway 220 cannot be approved until permission is given by the Department of Transportation and Works.

#### 53. Recreational Trails

- (1) As a condition of an Approval in Principle and/or a Development Permit the Town may require that a trail corridor be deeded to the Town or a non-profit group approved by the Town, and where applicable, this may be considered part of the open space requirement set out in Regulations 15 and 77.
- (2) Wherever space and terrain characteristics allow, the appearance and use of a trail under Clause (5) of this Regulation shall be protected by natural vegetation buffers that separate the trail and other forms of development and from hazard areas and areas subject to erosion, such as the coastline or riverbanks.
- (3) The buffer is included within the trail corridor that includes the trail and the buffer.
- (4) The minimum width of a trail corridor shall be 30 metres -15 metres either direction from the centre of the trail. However, the trail corridor may be reduced where the area adjacent the trail is already developed or in the opinion of the Town it is necessary to reduce the corridor width due to reasons of site conditions, ownership, or other pertinent factors.
- (5) Unless it is a well known historic trail, for a trail to be eligible for protection it must be shown on the Land Use Zoning Maps, and/or on a plan of trails adopted by the Town and/or, as indicated on a plan of a trail which has been accepted by the Town.
- (6) Unless it is already shown the Land Use Zoning Maps or other plan approved by the Town as a trail, the designation of a trail or trails for protection shall be advertised in accordance with the provisions of Regulation 24 and an opportunity provided for persons to comment before a trail or plan of trails is adopted by the Town.
- (7) Within the trail corridor, only appropriate recreational uses, conservation, public utilities and roads can be allowed. No other development is permitted

on or near the trail.

#### 54. Residential Buffer

- (1) Where any proposed non-residential use is to abut an existing or proposed residential use or a residential zone, the proponent of the non-residential development may be required to provide a buffer. Conversely, in the case of a residential development locating adjacent to an existing or proposed non-residential use or zone, the Town may require the developer of the residential use to provide a buffer. Any such buffer shall be made up of hedges, trees, shrubs, earthen berms or structural barriers that will sufficiently mitigate noise, visual unpleasantness and other undesirable effects. Trees and shrubs existing on the site prior to development which could form all or part of a buffer shall not be removed.
- (2) Before approving any non-residential development near existing or proposed residential development or Residential zones, the Town must be satisfied that the proposed non-residential development:
  - a) will not give rise to excessive noise or other forms or pollution;
  - b) will not generate vehicle traffic which is above the level acceptable to adjacent residential amenities:
  - c) will not cause an unacceptable nuisance or hazard to adjacent residential uses; and:
  - d) in general, can be considered acceptable to the amenity of residential uses.

#### 55. Screening and Landscaping

- (1) The Town may, in the case of existing unsightly development, order the owner or occupier to provide adequate and suitable landscaping or screening; and for this purpose may require the submission of an application giving details of the landscaping or screening, and these Regulations shall then apply to that application.
- (2) The provision of adequate and suitable landscaping or screening may be made a condition of any development permit where, in the opinion of the Town, the landscaping or screening is desirable to preserve amenity, or protect the environment.

#### 56. Site Development, Hazard Areas and Development Along Marine Coastline

- (1) The Town shall consider the suitability of the site in terms of steepness of grades, soils and geology, potential land and marine based hazards, and environmentally sensitive areas, including waterways and wetlands, when reviewing a development application.
- (2) The Town shall ensure that the proposed development is not inappropriate by reason of:
  - a) precipitating or contributing to pollution in the area;
  - b) causing erosion and/or sedimentation;
  - c) causing damage to nearby properties;
  - d) contributing to shoreline erosion marine and freshwater water bodies;
  - e) the likelihood of being affected by landslides, avalanches and rockfalls;
  - f) the likelihood of being affected by flood and storm events.
- (3) Wherever possible, natural features such as shoreline vegetation that can mitigate or prevent potential marine and land based hazards shall be maintained and other mitigative measures undertaken.
- (4) When a subdivision or any development is being approved a portion of the development site may be set aside for drainage control and this may include retention ponds, swales and similar facilities.
- (5) The Town may require that a plan of an entire area be approved before a subdivision or development occupying a portion of the area is approved.
- (6) Along and within the vicinity of the marine coastline, except for marine related activities and temporary or minor structures, new development shall not be permitted at or below 4 metres above mean sea level, unless it can be demonstrated to the satisfaction of the Town and other relevant authorities that the risk is low and/or that the development can withstand the damage that could be incurred by a flood or storm event.

However, multi-family residential developments, emergency services and medical facilities, schools, arenas and developments containing vulnerable populations (hospitals, special care homes, seniors' complexes, etc.) shall be located above the 4 metres above mean sea level. Existing uses that are allowed under Schedule C may be allowed to expand provided that the risk level is deemed acceptable.

#### 57. Site Development – Fill and Landscaping Permit Requirements

(1) A permit shall not be required for ordinary landscaping of a property or the creation of a garden and similar activity unless such activity is likely to affect

- adjacent properties or a water body.
- (2) A permit shall be obtained from the Town before any filling-in or excavation of land takes place. This permit may be the same as the one obtained for the construction of a dwelling or other use.
- (3) Where such filling-in or excavation can affect the buffer of water body or the water body, then a permit shall also be obtained from the Department of Environment and Conservation, and where applicable, the Department of Transportation and/or Fisheries and Oceans Canada.
- (4) A landscaping and site grading plan for any new development shall form part of the application for a development permit for a development which entails the development of the entire site or significant portion thereof and to this application shall be attached a plan showing vegetation particularly trees, water-bodies, rock outcrops and other natural features.

#### 58. Site Development – Quarry and Soil Removal

- (1) If, as part of another development, quarry material is to be removed and sold or otherwise disposed of, then a separate permit shall be obtained from the Department of Natural Resources, Mineral Lands Division, for the removal of quarry materials. A copy of the Town's permit must be forwarded to the Mineral Lands Division.
- (2) A site development quarry under this section is permitted wherever the use that this quarry is associated with is permitted.
- (3) A quarry permit issued under this Regulation shall only be valid for a period of one year or the term of the site development, whichever is the lesser. However, subject to the approval of the Mineral Lands Division and the Town, the permit may be renewed for additional one-year periods up to a maximum of three years from the date of the issuance of the first permit.
- (4) When the work is completed, the area affected shall be suitably landscaped and drained in accordance with a plan approved by the Town.
- (5) If the site work is extensive, the Town may require the deposit of surety in accordance with Regulation 14(3) that shall be returned to the developer upon satisfactory completion of the work.

#### 59. Street Construction Standards

A new street may not be constructed except in accordance with and to the design and specifications laid down by the Town.

#### 60. Subsidiary Apartment

A subsidiary apartment can be permitted in a single dwelling only, and for the purposes of calculating lot area and yard requirements, shall be considered part of the single dwelling.

#### 61. Unsubdivided Land

Development is not permitted on unsubdivided land unless sufficient area is reserved to satisfy the yard and other allowances called for in the Use Zone in which it is located and the allowances shall be retained when the adjacent land is developed.

#### 62. Uses Permitted In All Zones

In addition to conservation, which includes architectural, historical and scenic sites under Schedule B, accessory buildings and uses, public services and public utilities, recreational open space, trails, roads, accesses and driveways are allowed in all zones subject to the necessary reviews and compliance with these Regulations and the Municipal Plan.

# 63. Utilities – Wind Mills, Wind Farms, Other Energy Sources

Wind mills, wind turbines, wind farms and other energy forms, including solar based and small hydro generating facilities – "Utilities" in Schedule B – and associated facilities and services are subject to the approval of the Town and the conditions set out below.

Utilities are subject to the approval of or exemption by relevant provincial and federal departments and agencies and public utilities, including the Mines and Energy Branches of the Department of Natural Resources and Transport Canada. The design and location of such utilities shall take into consideration their impact on nearby land uses and persons, the environment and archaeological resources within the Town, along with other matters that the Town may deem to be significant.

To prevent damage to persons and properties due to the failure of a wind turbine or any of its components or the shedding of ice, the Town shall ensure that there is adequate separation distance between the windmill and nearby structures and properties.

The minimum distance between a wind turbine and a residence shall be one (1) kilometre.

#### 64. Water Bodies

- (1) Development within water bodies ('Water Body' Schedule A) and water body buffers is subject to this Regulation and all relevant provincial and federal policies and statutes, including Department of Environment and Conservation Policy Directives W.R. 97-1, Development in Shorewater Zones and 97-2, Development in Wetlands which are set out in Schedule E. Where there is a conflict between standards, the more restrictive standards shall apply.
- (2) The minimum width of a buffer along a water body shall be 15 metres from the highwater mark, or 1 in 100 year flood zone of the water body.
- (3) If the toe of an embankment with an average slope of 30% or more lies within 15 metres of the highwater mark or 1 in 100 year flood zone of the water body, then the buffer shall be measured from the top of the embankment.
- (4) Development within a water body and a water body buffer, and this includes fording and the placing of fill or other materials, within a water body and the buffer area of a waterway is subject to the approval of the Town and where necessary the Provincial Government and the Government of Canada.
- (5) Subject to the approval of the Department of Environment and Conservation and Government of Canada (where necessary) and the Town, the only uses that can be permitted in the buffer area of a water body are conservation, roads, driveways, public utilities, recreational open space and trails and uses requiring direct access to a body of water, such as wharves and docks and other marine related uses. However in a particularly sensitive area, such as a Management Unit under the Municipal Stewardship Agreement, the Town may zone to restrict the array of permissible uses in the buffer area.
- (6) The Town or the Provincial Government may subject development within a water body and/or the buffer area of a water body to an environmental review, and may approve, approve subject to conditions, or refuse such development. The matter of adequate and usable legal public access to the waterway shall be a consideration in the review of an application for a structure within a water body and/or buffer.
- (7) Any activity that has the potential to affect fish habitat shall be forwarded to Fisheries and Oceans Canada for review.

- (8) Wetlands can only be developed in such a way as to minimize damage and impacts on the hydrology and environment of the area.
- (9) Any development within a wetland or the buffer of a wetland shall require the approval of the Minister of Environment and Conservation where required as well as the Town whether or not that wetland is zoned Environmental Protection or Environmental Protection – Management Unit. Development within the Environmental Protection – Management Unit is subject to the approval of the Wildlife Division of the Department.
- (10) If a water body is deemed to be minor, such as a drainage course or intermittent stream which does not carry significant storm flows or a small wetland which is not associated with a waterway and not deemed to have a role in water management, wildlife habitat or the conservation of an environmentally sensitive area, then the buffer may be waived or modified and the waterbody may be developed. However, wherever possible such waterways and wetlands shall remain undeveloped and protected by a buffer. If a site is to be developed, alternatives to covering over or eliminating such waterways and wetlands shall be explored, including relocation of the waterway or wetland and/or redesign of the development.

#### PART III - ADVERTISEMENTS

# 65. Advertisements and Signs

Note: The terms "advertisement" and "sign" are interchangeable.

#### (1) Permit Required

Unless specifically exempted, no advertisement shall be erected or displayed in the Planning Area unless a permit for the advertisement is first obtained from the Town, and, where necessary, from Service NL.

#### (2) Form of Application

Application for a permit to erect or display an advertisement shall be made to the Town in accordance with Regulation 17.

#### (3) Advertisements in Street Reservation

No advertisement shall be permitted to be erected or displayed within, on or over any highway or street reservation unless it is a premises sign (advertisement relating to onsite uses) and unless this sign has been approved by the Town and where necessary, Service NL and/or other relevant agency.

#### (4) Permit Valid for Limited Period

A permit granted under these Regulations for the erection or display an advertisement shall be for a limited period, not exceeding two years, but may be renewed at the discretion of the Town for similar periods.

#### (5) Advertisements, Non-Compliant

An advertisement presently not in compliance with the Regulations shall be removed or brought into compliance within one year of the date of written notification by the Town.

#### (6) Removal of Hazardous Advertisements

Notwithstanding the other provisions of these Regulations, the Town may require the removal of any advertisement which, in its opinion, is hazardous to road traffic by reason of its siting, colour, illumination, maintenance or structural condition.

# (7) Advertisements - Non-Conforming Uses

A permit may be used for the erection or display of advertisements on a building or within the courtyard of a building or on a parcel of land, the use of which is a non conforming use, provided that the advertisement does not exceed the size and type of advertisement which could be permitted if the development was in a Use Zone appropriate to its use, and subject to any other conditions deemed appropriate by the Town.

# (8) Prohibition

A sign shall not be erected, posted or placed:

- a) where, in the opinion of the Town, that sign would be hazardous to road traffic by reason of its siting, illumination or structural condition;
- b) where, in the opinion of the Town that sign would be detrimental to the amenities of surrounding areas or length of highway or road;
- c) where that sign is not maintained to the satisfaction of the Town;
- d) within or over a highway or street intersection unless otherwise approved by the Town for Town roads, or by the Department of Transportation and Works for roads under Provincial jurisdiction;
- e) with the exception of premises advertisements, within 300 metres, or a distance specified by the Department Transportation and Works, or the Town of the intersection of two or more highways and/or for Town roads, or from the crossing of a public road; and
- f) on a sign erected by the Department Transportation and Works.

# (9) Signs or Advertisements Not Specifically Covered

If an application is received for a sign or advertisement that does not fall into one of the categories set out under these Regulations, subject to the other applicable requirements of these Regulations, the Town may approve, approve with conditions, or refuse to approve the sign or advertisement.

## 66. Advertisements Exempt from Control

The following advertisements may be erected or displayed in the Planning Area without application to the Town:

- a) a posting of a candidate in a federal, provincial or municipal election or a regional school board election;
- b) a temporary sign relating to federal, provincial or municipal public works;
- c) a notice required by law to be posted;
- d) a regulatory, warning, directional, guide or informational sign erected by the Department of Transportation and Works;
- e) a sign placed by a telephone, telegraph or electric power company to indicate danger;
- f) a sign, not exceeding 0.5 m<sup>2</sup> in area, advertising the sale or rental of a building or lot upon which the sign is located;
- g) a flag, emblem or insignia of a nation, country or province;
- h) one temporary sign related to building construction located on a site on which the work is being carried out;
- i) on a dwelling or within the courtyard of a dwelling, one nameplate not exceeding 0.2 m<sup>2</sup> in area;
- j) on an agricultural holding or farm, a notice board not exceeding 1.5 m<sup>2</sup> in area and relating to the operations being conducted on the land;
- k) on land used for forestry purposes, signs or notices not exceeding 1 m<sup>2</sup> in area and relating to forestry operations or the location of logging operations conducted on the land;
- I) on land used for mining or quarrying operations, a notice board not exceeding 1 m<sup>2</sup> in area relating to the operation conducted on the land;
- m) on a dwelling or within the courtyard of a dwelling, one nameplate not exceeding 0.2 m<sup>2</sup> in area in connection with the practice of a business carried on in the premises;
- n) on any site occupied by a church, school, library, art gallery, museum, institution or cemetery, one notice board placed no closer than 3 metres from a street line;
- o) on the principal facade of any commercial, industrial or public building, the name of the building or the name of the occupants of the building, in letters not exceeding one-tenth of the height of that facade or 3 m, whichever is the lesser:
- p) on any parking lot directional signs and one sign not exceeding 1 m<sup>2</sup> in size, identifying the parking lot; and,
- q) a sign indicating the location of a municipal or municipal planning area boundary, located beyond the back slope of a highway ditching.

#### 67. Advertisements and Signs near Highways

Pursuant to Newfoundland Regulation 85/99 as amended, the Provincial Government has designated "control lines" alongside each provincially maintained route. These lines extend 400 metres from the highway centrelines, except that the control area is reduced within Municipal Boundaries to 100 metres from the centreline of a provincial highway.

Advertisements and signs falling within the designated control lines of any highway must be referred to and approved or exempted by the Government Services office serving the area.

#### **PART IV - SUBDIVISION OF LAND**

# 68. Permit Required and Sureties

- (1) No land in the Planning Area shall be subdivided into two or more lots unless a permit for the development of the subdivision is first obtained from the Town.
- (2) Before an Approval in Principle or permit is issued for a subdivision requiring the construction and/or upgrading of roads and municipal water and/or sewer services the Town shall require the deposit of surety in a form satisfactory to the Town to ensure the completion of the work in accordance with the approval. The requirements for a surety, along with other matters, shall be set out in the Subdivision Policy adopted by the Town and any agreements pursuant to that policy.

#### 69. Services to be Provided

No permit shall be issued for the development of a subdivision unless provisions satisfactory to the Town have been made in the application for a supply of drinking water, a properly designed sewage disposal system, and a properly designed storm drainage system.

#### 70. Payment of Service Levies and Other Charges

No permit shall be issued for the development of a subdivision until agreement has been reached for the payment of all fees levied by the Town for connection to services, utilities and streets deemed necessary for the proper development of the subdivision, and all service levies and other charges imposed under the Development Regulations. This Regulation does not apply to subdivisions outside the Town or Municipal Boundary.

# 71. Issue of Permit Subject to Considerations

A permit shall not be issued when, in the opinion of the Town, the development of a subdivision does not contribute to the orderly growth of the municipality and does not demonstrate sound design principles. In considering an application, the Town shall, without limiting the generality of the foregoing, consider:

- a) the location of the land:
- b) the availability of and the demand created for schools, services, and utilities;
- c) the provisions of the Plan and Regulations affecting the site;

- d) the land use, physical form and character of adjacent developments;
- e) the transportation network and traffic densities affecting the site;
- f) the relationship of the project to existing or potential sources of nuisance;
- g) soil and subsoil characteristics;
- h) the topography of the site and its drainage:
- i) natural features such as lakes, streams, topsoil, trees and shrubs;
- j) prevailing winds;
- k) visual quality;
- I) community facilities;
- m) energy conservation;
- n) such other matters as may affect the proposed development.

# 72. Groundwater Supply Assessment – New and Existing Subdivisions

See Regulation 42.

# 73. Building Permits Required

Notwithstanding the approval of a subdivision by the Town, a separate building permit shall be obtained for each building proposed to be erected in the area of the subdivision, and no building permit for any building in the area shall be issued until the developer has complied with all the provisions of these Regulations with respect to the development of the subdivision.

#### 74. Form of Application

Application for a permit to develop a subdivision shall be made to the Town in accordance with Regulation 17.

# 75. Subdivision Subject to Zoning

The subdivision of land shall be permitted only in conformity with the Use Zones delineated on the Zoning Maps.

#### 76. Building Lines

The Town may establish building lines for any subdivision street and require any new building to be located on such building lines.

#### 77. Land for Park Land or Other Public Use

(1) Before a development commences, the developer shall, if required, dedicate to the Town, at no cost to the Town, an area of land equivalent to 10% of the gross area of the subdivision for park land or other public use, provided that:

- a) where land is subdivided for any purpose other than residential use, the Town shall determine the percentage of land to be dedicated;
- b) if, in the opinion of the Town, no public open space is required, the land may be used for such other public use as the Town may determine;
- c) the location and suitability of any land dedicated under the provisions of this Regulation shall be subject to the approval of the Town but in any case, the Town shall not accept land which, in its opinion is incapable of development for any purpose;
- d) the Town may accept from the developer in lieu of such area or areas of land the payment of a sum of money equal to the value of the land which would otherwise be required to be dedicated;
- e) money received by the Town in accordance with clause (1) d) above, shall be reserved by the Town for the purpose of the acquisition or development of land for public open space or other public purpose.
- (2) Land dedicated for park land or other public use in accordance with this Regulation shall be conveyed to the Town and may be sold or leased by the Town for the purposes of any development that conforms with the requirements of these Regulations, and the proceeds of any sale or other disposition of land shall be applied against the cost of acquisition or development of any other land for the purposes of park land or other public uses.
- (3) The Town may require a strip of land to be reserved and remain undeveloped along the banks of any river, brook or pond, and this land may, at the discretion of the Town, constitute the requirement of land for park land under Clause (1) of this Regulation.
- (4) Land that the Town requires to be set aside for storm water management, roads, public services, public utilities and/or environmental protection shall be in addition to whatever land the Town may require under Regulation 15 and Clause (1) of this Regulation.
- (5) Where a subdivision lies outside the Town or Municipal Boundary the Town cannot accept any conveyances of land or cash substitutions therefor.

#### 78. Structure in Street Reservation

The placing within any street reservation of any structure (for example, a hydro pole, telegraph or telephone pole, fire hydrant, mail box, fire alarm, sign post) shall receive the prior approval of the Town which shall be satisfied on the question of safe construction and relationship to the adjoining buildings and other

structures within the street reservation.

# 79. Subdivision Design Standards

- (1) The standard for the design and construction of all work related to Subdivision development shall be the Government of Newfoundland and Labrador Municipal Water, Sewer, and Roads Specifications, or other standard as specified by the Town in a subdivision policy adopted by the Town.
- (2) No permit shall be issued for the development of a subdivision under these Regulations unless the design of the subdivision conforms to the standards below or as otherwise specified by the Town in a subdivision policy adopted by the Town.
  - a) The finished grade of streets shall be as determined by the Town.
  - b) Every cul-de-sac shall be provided with a turning circle of a diameter of not less than 30 m.
  - c) The maximum length of any cul-de-sac shall be:
    - 200 m in areas served by or planned to be served by municipal piped water and sewer services, as shown in the map and letter of agreement signed by the Municipality and the Minister of Municipal Affairs in connection with municipal five-year capital works program eligibility;
    - (ii) 300 m in areas not served by or planned to be served by municipal piped water and sewer services.
  - d) However, maximum length of a cul-de-sac may be increased by the Town where the increase is temporary and is part of the overall phasing plan of the subdivision and the Town is satisfied that emergency vehicle access and servicing issues are adequately dealt with.
  - e) No cul-de-sac shall be located so as to appear to terminate a collector street.
  - f) New subdivisions shall have street connections with an existing street or streets.

- g) All street intersections shall be constructed within 5 degrees of a right angle and this alignment shall be maintained for 30 m from the intersection.
- h) No street intersection shall be closer than 60 m to any other street intersection.
- i) No more than four streets shall join at any street intersection.
- j) No residential street block shall be longer than 490 m between street intersections.
- k) Streets in residential subdivisions shall be designed with the objective of achieving the minimum standards specified in the table below. However, in exceptional circumstances, the Town may vary these standards after considering public safety, future development, and the effect of the varied standards on the overall development of the area.

Type of Street	Street Reser- vation	Pavement Width	Sidewalk Width	Sidewalk Number
Arterial Streets	30 m	15 m	1.5 m	discretion of Council
Collector Streets	20 m	9 m	1.5 m	discretion of Council
Local Streets	15 m	6.5 m	1.5 m	discretion of Council

- I) No lot intended for residential purposes shall have a depth exceeding four times the frontage.
- m) Residential lots shall not be permitted which abut a local street at both front and rear lot lines.
- n) The Town may require any existing natural, historical or architectural feature or part thereof to be retained when a subdivision is developed.
- o) Land shall not be subdivided in such a manner as to prejudice the development of adjoining land.

p) Where there is potential for additional development, a road reserve of at least 15 metres shall be provided, and a reserve of at least 15 metres shall be provided along the entire length of a cul de sac.

#### 80. Engineer to Design Works and Certify Construction Layout

- (1) Plans and specifications for all water mains, hydrants, sanitary sewers, storm sewers and all appurtenances thereto and all streets, paving, curbs, gutters and catch basins and all other utilities deemed necessary by the Town to service the area proposed to be developed or subdivided shall be designed and prepared by or approved by the Engineer. Such designs and specifications shall, upon approval by the Town, be incorporated in the plan of subdivision.
- (2) Upon approval by the Town of the proposed subdivision, the Engineer shall certify all work of construction layout preliminary to the construction of the works and thereupon the developer shall proceed to the construction and installation, at his own cost and in accordance with the approved designs and specifications and the construction layout certified by the Engineer, of all such water mains, hydrants, sanitary sewers and all appurtenances and of all such streets and other works deemed necessary by the Town to service the said area.

#### 81. Developer to Pay Engineer's Fees and Charges

The developer shall pay to the Town all the Engineer's fees and charges for the preparation of designs and specifications and for the layout and supervision of construction; such fees and charges being percentages of the total cost of materials and labour for the construction and installation of all works calculated in accordance with the Schedule of Fees recommended by the Association of Professional Engineers and Geoscientists of Newfoundland and Labrador and in effect at the time the work is carried out.

# 82. Street Works May Be Deferred

The construction and installation of all curbs and gutters, catch basins, sidewalks and paving specified by the Town as being necessary, may, at the Town's discretion, be deferred until a later stage of the work on the development of the subdivision but the developer shall deposit with the Town before approval of his application, an amount estimated by the Engineer as reasonably sufficient to cover the cost of construction and installation of the works. In the later stage of the work of development, the Town shall call for tenders for the work of construction and installation of the works, and the amount so deposited by the

developer shall be applied towards payment of the contract cost. If the contract cost exceeds the deposit, the developer shall pay to the Town the amount of the excess. If the contract price is less than the deposit, the Town shall refund the amount by which the deposit exceeds the contract price. Any amount so deposited with the Town by the developer shall be placed in a separate savings account in a bank and all interest earned thereon shall be credited to the developer.

#### 83. Transfer of Streets and Utilities to Town

- (1) This Regulation only applies to subdivisions within the Town or Municipal Boundary.
- (2) The developer shall, following the approval of the subdivision of land and upon request of the Town, transfer to the Town, at no cost to the Town, and clear of all liens and encumbrances:
  - a) all lands in the area proposed to be developed or subdivided which are approved and designated by the Town for public uses as streets, or other rights-of-way, or for other public use;
  - b) all services or public works including streets, water supply and distribution and sanitary an storm drainage systems installed in the subdivision that are normally owned and operated by the Town.
- (3) Before the Town shall accept the transfer of lands, services or public works of any subdivision, the Engineer shall, at the cost to the developer, test the streets, services and public works installed in the subdivision and certify his satisfaction with their installation.
- (4) The Town shall not provide maintenance for any street, service or public work in any subdivision until such time as such street, service or public work has been transferred to and accepted by the Town.

#### 84. Restriction on Sale of Lots

The developer shall not develop or dispose of any lot within a subdivision for the purposes of development and no building permit shall be issued until the Town is satisfied that:

a) the lot can be served with satisfactory water supply and sewage disposal systems; and,

b) satisfactory access to a street is provided for the lots.

#### **PART V - USE ZONES**

#### 85. Use Zones

- (1) For the purpose of these Regulations, the Planning Area is divided into Use Zones which are shown on the Zoning Map attached to and forming part of these Regulations.
- (2) Subject to Regulation 85 (3), the permitted use classes, discretionary use classes, standards, requirements and conditions applicable to each Use Zone are set out in the Use Zone Tables in Schedule C of these Regulations.
- (3) Where standards, requirements and conditions applicable in a Use Zone are not set out in the Use Zone Tables in Schedule C, the Town may in its discretion, determine the standards, requirements and conditions which shall apply.

#### 86. Use Classes

The specific uses to be included in each Use Class set out in the Use Zone Tables in Schedule C shall be determined by the Town in accordance with the classification and examples set out in Schedule B.

#### 87. Permitted Uses

Subject to these Regulations, the uses that fall within the Permitted Use Classes set out in the appropriate Use Zone Table in Schedule C shall be permitted by the Town in that Use Zone.

## 88. Discretionary Uses

Subject to these Regulations, the uses that fall within the Discretionary Use Classes set out in the appropriate Use Zone Table in Schedule C may be permitted in that Use Zone if the Town is satisfied that the development would not be contrary to the general intent and purpose of these Regulations, the Municipal Plan, or any further scheme or plan or regulation pursuant thereto, and to the public interest, and if the Town has given notice of the application in accordance with Regulation 24 and has considered any objections or representations which may have been received on the matter.

# 89. Uses Not Permitted

Uses that do not fall within the Permitted Use Classes or Discretionary Use Classes set out in the appropriate Use Zone Tables in Schedule C shall not be permitted in that Use Zone.

#### SCHEDULE A - DEFINITIONS

#### **GENERAL NOTE:**

A definition marked with an asterix is also included in the Ministerial Development Regulations or the Act. Where there is a conflict, the Ministerial Development Regulations or the Act prevail.

**ACCESS\*** means a way used or intended to be used by vehicles, pedestrians or animals in order to go from a street to adjacent or nearby land or to go from that land to the street.

#### **ACCESSORY BUILDING\*** includes:

- (i) a detached subordinate building not used as a dwelling, located on the same lot as the main building to which it is an accessory which has a use that is customarily incidental or complementary to the main use of the building or land,
- (ii) for residential uses, domestic garages, carports, ramps, sheds, swimming pools, greenhouses, cold frames, fuel sheds, vegetable storage cellars, shelters for domestic pets, or radio and television antennae,
- (iii) for commercial uses, workshops, or garages, and
- (iv) for industrial uses, garages, offices, raised ramps and docks.

**ACCESSORY USE\*** means the use that is subsidiary to a permitted or discretionary use and that is customarily expected to occur with the permitted or discretionary use.

**ACT\***, unless the context indicates otherwise, means the Urban and Rural Planning Act 2000.

**ADVERTISEMENT** means any word, letter, model, sign, placard, board, notice, device or representation, whether illuminated or not, in the nature of and employed wholly or in part for the purposes of advertisement, announcement or direction; excluding such things employed wholly as a memorial, or functional advertisement of Councils, or other local authorities, public utilities and public transport undertakers, and including any boarding or similar structure used or adapted for use for the display of advertisements.

**AGRICULTURE** means horticulture, fruit growing, grain growing, seed growing, dairy farming, the breeding or rearing of livestock, including any creature kept for the production of food, wool, skins, or fur, or for the purpose of its use in the farming of land, the use of land as grazing land, meadow land, osier land, market gardens and nursery

grounds and the use of land for woodlands where that use is ancillary to the farming of land for any other purpose. "Agricultural" shall be construed accordingly.

**AMUSEMENT USE** means the use of land or buildings equipped for the playing of electronic, mechanical, or other games and amusements including electronic games, pinball games and slot machine arcades and billiard and pool halls.

**ANIMAL UNIT** means any one of the following animals or groups of animals:

```
1 bull;
```

1000 broiler chickens or roosters (1.8 - 2.3 kg each);

1 cow (including calf);

100 female mink (including associated males and kits);

4 goats;

X hogs (based on 453.6 kg = 1 unit);

1 horse (including foal);

125 laying hens;

4 sheep (including lambs);

1 sow or breed sow (including weaners and growers based on 453.6 kg = 1 unit);

X turkeys, ducks, geese (based on 2,268 kg = 1 unit).

**APARTMENT** means a self-contained dwelling unit attached to a residential or non-residential use.

**APARTMENT BUILDING** means a building containing three or more dwelling units, but does not include a row dwelling.

**APPEAL BOARD** means the appropriate Appeal Board established under the Act.

**APPLICANT** means a person who has applied to a Town for an approval or permit to carry out a development.

**ARTERIAL STREET** means the streets in the Planning Area constituting the main traffic arteries of the area and defined as arterial streets or highways.

**AUTHORITY\*** means a council, authorized administrator or regional authority.

**BED AND BREAKFAST** means an owner-occupied or owner-managed establishment for paid temporary accommodation for up to sixteen (16) overnight guests that may include a dining room for the use of overnight guests and their invitees. The establishment must be registered with and receive a rating from Canada Select and also must be approved by the Provincial Department of Tourism, Culture and Recreation as a Bed and Breakfast operation.


**BOARDING HOUSE** means a dwelling in which at least 2 rooms are regularly rented to persons other than the immediate family of the owner or tenant.

#### **BUILDING\*** means


- (i) a structure, erection, alteration or improvement placed on, over or under land or attached, anchored or moored to land,
- (ii) mobile structures, vehicles and marine vessels adapted or constructed for residential, commercial, industrial and other similar uses,
- (iii) a part of and fixtures on buildings referred to in subparagraphs (i) and (ii),
- (iv) an excavation of land whether or not that excavation is associated with the intended or actual construction of a building or thing referred to in subparagraphs (i) to (iii).

**BUILDING HEIGHT\*** means the vertical distance, measured in metres, from the established grade to:

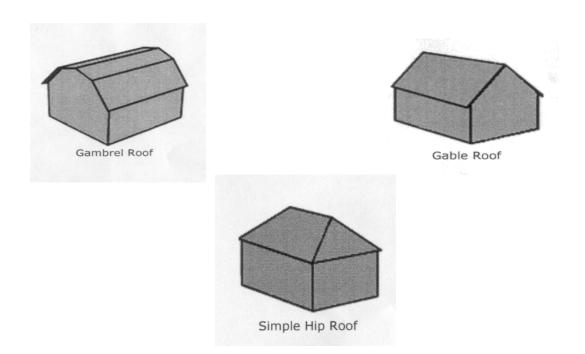
(i) the highest point of the roof surface of a flat roof



(ii) the deck line of a mansard roof



(iii) the mean height level between eave and ridge of a gable, hip or gambrel roof,



and in any case, a building height shall not include mechanical structure, smokestacks, steeples and purely ornamental structures above a roof.

**BUILDING LINE\*** means a line established by an authority that runs parallel to a street line and is set at the closest point to a street that a building may be placed.

**CAMPGROUND** means the use of land for the accommodation of travel trailers, recreational vehicles, and/or tents.

**COLLECTOR STREET** means a street that is designed to link local streets with arterial streets.

**DAYCARE CENTRE** or **DAY NURSERY** means a building or part of a building in which services and activities are regularly provided to children of pre-school age during the full daytime period as defined under the Day Nurseries Act, but does not include a school as defined by the Schools Act.

**DECK** means a raised structure that has a walking surface within one storey of the

established grade at the ground level of that face of the building that may or may not be attached to a main or principal building, and does not have a permanent roof.

**DEVELOPMENT\*** means the carrying out of any building, engineering, mining or other operations in, on, over, or under land, or the making of any material change in the use, or the intensity of use of any land, buildings, or premise and the

- (i) making of an access onto a highway, road or way,
- (ii) erection of an advertisement or sign,
- (iii) construction of a building,
- (iv) parking of a trailer, or vehicle of any description used for the sale of refreshments or merchandise, or as an office, or for living accommodation, for any period of time;

#### And excludes the

- (v) carrying out of works for the maintenance, improvement or other alteration of any building, being works which affect only the interior of the building or which do not materially affect the external appearance or use of the building,
- (vi) carrying out by a highway authority of any works required for the maintenance or improvement of a road, being works carried out on land within the boundaries of the road reservation,
- (vii) carrying out by any local authority or statutory undertakers of any works for the purpose of inspecting, repairing or renewing any sewers, mains, pipes, cables or other apparatus, including the breaking open of street or other land for that purpose, and
- (viii) use of any building or land within the courtyard of a dwelling house for any purpose incidental to the enjoyment of the dwelling house as a dwelling.

**DEVELOPMENT REGULATIONS\*** means regulations made under sections 34 to 38 (of the Urban and Rural Act 2000).

**DISCRETIONARY USE\*** means a use that is listed within the discretionary use classes established in the use zone tables of an authority's development regulations.

**DOUBLE DWELLING** means a building containing two dwelling units, placed one above the other, or side by side, but does not include a self-contained dwelling containing a subsidiary apartment.

**DWELLING UNIT** means a self-contained unit consisting of one or more habitable rooms used or designed as the living quarters for one household.

**ENGINEER** means a professional engineer employed or retained by the Town.

#### **ESTABLISHED GRADE\*** means.

- (i) where used in reference to a building, the average elevation of the finished surface of the ground where it meets the exterior or the front of that building exclusive of any artificial embankment or entrenchment, or
- (ii) where used in reference to a structure that is not a building, the average elevation of the finished grade of the ground immediately surrounding the structure exclusive of any artificial embankment or entrenchment.

**FAMILY AND GROUP CARE CENTRE** means a dwelling accommodating up to but no more than six (6) persons exclusive of staff in a home-like setting. Subject to the size limitation, this definition includes, but is not limited to, the facilities called "Group Homes", "Halfway House", and "Foster Home".

**FLOOR AREA\*** means the total area of all floors in a building measured to the outside face of exterior walls.

**FRONTAGE\*** means the horizontal distance between side lot lines measured at the building line.

**FRONT YARD DEPTH** means the distance between the front lot line of a lot and the front wall of the main building on the lot.

**GARAGE** means a building erected for the storage of motor vehicles as an ancillary use to a main building on the lot.

**GENERAL INDUSTRY** means the use of land or buildings for the purpose of storing, assembling, altering, repairing, manufacturing, fabricating, packing, canning, preparing, breaking up, demolishing, or treating any article, commodity or substance. "Industry" shall be construed accordingly.

**GENERAL GARAGE** means land or buildings used exclusively for repair, maintenance and storage of motor vehicles and may include the sale of gasoline or diesel oil.

**HAZARDOUS INDUSTRY** means the use of land or buildings for industrial purposes involving the use of materials or processes which because of their inherent characteristics, constitute a special fire, explosion, radiation or other hazard.

**HOME BUSINESS** means a secondary use of a dwelling and/or its accessory building by at least one of the residents of the dwelling to conduct a gainful occupation or

business activity.

**INSPECTOR** means any person appointed and engaged as an Inspector by the Town or by any federal or provincial authority or the agent thereof.

**INSTITUTION** means a building or part thereof occupied or used by persons who:

- (a) are involuntarily detained, or detained for penal or correctional purposes, or whose liberty is restricted, or;
- (b) require special care or treatment because of age, mental or physical limitations or medical conditions.

**LAND\*** includes land covered by water and buildings and structures on, over, under the soil and fixtures that form part of those buildings and structures.

**LIGHT INDUSTRY** means the use of any land or buildings for any general industrial use that can be carried out without hazard or intrusion and without detriment to the amenity of the surrounding area by reason of noise, vibration, smell, fumes, smoke, grit, soot, ash, dust, glare or appearance.

**LOCAL STREET** means a street designed primarily to provide access to adjoining land and which is not designated as a collector street or arterial street.

**LODGING HOUSE** means a dwelling in which at least 2 rooms are regularly rented to persons other than the immediate family of the owner or tenant.

**LOT\*** means a plot, tract or parcel of land which can be considered as a unit of land for a particular use or building.

**LOT AREA**\* means the total horizontal area within the lines of the lot.

**LOT COVERAGE\*** means the combined area of all buildings on the lot measured at the level of the lowest floor above the established grade and expressed as a percentage of the total area of the lot.

**MAIN BUILDING** – See Principal Building.

**MARINA** means a dock or basin together with associated facilities where slips, moorings, supplies, repairs, and other services that are typically available for boats and other watercraft, including storage, sales and rentals, with or without a club house and catering facilities. It can also include a boat-house or shed associated with a dock or wharf.

**MINERAL EXPLORATION** means the activity of searching for minerals or mineral occurrences, including oil exploration, where, for the purposes of these Regulations it takes the form of development – that is, visible and appreciable disturbance to soil.

**MINERAL WORKING** means land or buildings used for the working or extraction of construction aggregates.

**MINI-HOME** means a prefabricated single dwelling unit that complies with the National Building Code, is designed to be used with or without a permanent foundation, has a width of less than six (6) metres throughout its entire length exclusive of steps or porches, is not fitted with facilities for towing or to which towing apparatus can be attached, and is capable of being transported by means of a single trailer from the site of its construction without significant alteration.

**MINING** means land or buildings used for the extraction of ores, salts, oil and/or natural gas.

MOBILE HOME means a transportable factory-built single family dwelling unit:

- (a) which complies with space standards substantially equal to those laid down in the Canadian Code for Residential Construction and is in accordance with the construction standards laid down and all other applicable Provincial and Municipal Codes and;
- (b) which is designed to be:
  - (i) transported on its own wheels and chassis to a mobile home lot, and subsequently supported on its own wheels, jacks, posts or piers, or on a permanent foundation and;
  - (ii) connected to exterior public utilities approved by the Town, namely, piped water, piped sewer, electricity and telephone, in order for such mobile home unit to be suitable for year round term occupancy.

**NON-CONFORMING USE\*** means a legally existing use that is not listed as a permitted or discretionary use for the use zone in which it is located or which does not meet the development standards for that use zone.

**OWNER\*** means a person or an organization of persons owning or having the legal right to use the land under consideration.

**PERMITTED USE\*** means a use that is listed within the permitted use classes set out in

the use zone tables of an authority's development regulations.

PIT AND QUARRY WORKING carries the same meaning as Mineral Working.

**PRINCIPAL BUILDING(S)** means the building or buildings in which the primary use of the lot on which the building is located is conducted. This term is interchangeable with the term Main Building.

**PROHIBITED USE\*** means a use that is not listed in a use zone within the permitted use classes or discretionary use classes or a use that an authority specifies as not permitted within a use zone.

**REAR YARD DEPTH\*** means the distance between the rear lot line and the rear wall of the main building on a lot.

**RESTAURANT** means a building or part thereof, designed or intended to be used or occupied for the purpose of serving the general public with meals or refreshments for consumption on the premises.

**ROW DWELLING** means a dwelling containing three or more dwelling units at ground level in one building, each unit separated vertically from the others.

**SEASONAL RESIDENCE** means a dwelling which is designed or intended for seasonal or recreational use, and is not intended for use as permanent living quarters.

**SEMI-SERVICED DEVELOPMENT** means development which is connected to the municipal water <u>or</u> municipal sewer system, whether or not the sewage is piped directly to a body of water.

**SERVICE STATION** means any land or building used exclusively for the sale of petroleum products, automotive parts and accessories, minor repairs, washing and polishing of motor vehicles.

**SERVICE STREET** means a street constructed parallel to or close to another street for the purpose of limiting direct access to that street.

**SHOP** means a building or part thereof used for retail trade wherein the primary purpose is the selling or offering for sale of goods, wares or merchandise by retail or the selling or offering for sale of retail services but does not include an establishment wherein the primary purpose is the serving of meals or refreshments, an amusement use, a general garage, or a service station.

**SHOPPING CENTRE** means a group of shops and complementary uses with integrated parking and which is planned, developed and designed as a unit containing a minimum of 5 retail establishments.

**SHOWROOM** means a building or part of a building in which samples or patterns are displayed and in which orders may be taken for goods, wares or merchandise, including vehicles and equipment, for later delivery.

**SIDE YARD DEPTH\*** means the distance between the side lot line and the nearest side wall of a building on the lot.

**SIGN\*** means a word, letter, model, placard, board, device or representation, whether illuminated or not, in the nature of or employed wholly or in part for the purpose of advertisement, announcement or direction and excludes those things employed wholly as a memorial, advertisements of local government, utilities and boarding or similar structures used for the display of advertisements.

**SINGLE DWELLING** means a single dwelling which is free standing, separate, and detached from other main buildings and consists of a constructed on site, prefabricated, or manufactured detached dwelling unit, but not including a mini-home or a mobile home.

**STREET\*** means a street, road or highway or other way designed for the passage of vehicles and pedestrians and which is accessible by fire department and other emergency vehicles.

**STREET LINE\*** means the edge of a street reservation as defined by the authority having jurisdiction.

**SUBDIVISION\*** means the dividing of any land, whether in single or joint ownership into 2 or more pieces for the purpose of development.

**SUBSIDIARY APARTMENT** means a separate dwelling unit constructed within and subsidiary to a self-contained dwelling.

**TAKE-OUT FOOD SERVICE** means a building in which the primary purpose is the preparation and sale of meals or refreshments for consumption off the premises.

**TAVERN** includes a nightclub and means a building licensed or licensable under the Liquor Control Act wherein meals and food may be served for consumption on the premises and in which entertainment may be provided.

**UNSERVICED DEVELOPMENT** means development which is not connected to the municipal water and sewer system, whether or not the sewage is piped directly to a body of water.

**USE\*** means a building or activity situated on a lot or a development permitted on a lot.

**USE ZONE** or **ZONE**\* means an area of land including buildings and water designated on the Zoning Map to which the uses, standards and conditions of a particular use zone table apply.

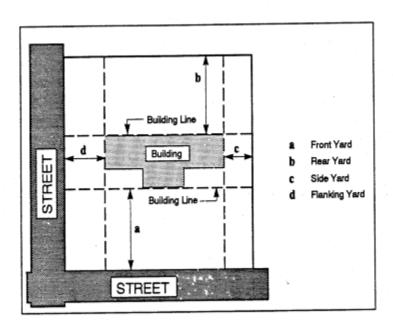
**VARIANCE\*** means a departure, to a maximum of 10% from the yard area, lot coverage, setback, size, height, frontage or any other numeric requirement of the applicable Use Zone Table of the authority's regulations.

**WATER BODY** – Means fresh or salt water and includes the sea, a river, stream, brook, creek, watercourse, lake, pond, spring, lagoon, ravine, gully, canal, wetland and other flowing or standing water and land occupied by that body of water.

**WATERWAY** – Means a flowing or still body of water, salt or fresh, which is not a Wetland.

**WETLAND** – Means land that has a water table at, near or above the land surface and includes bogs, fens, marshes, swamps and other shallow open water areas.

**ZONING MAP\*** means the map or maps attached to and forming part of the authority's regulations.



# SCHEDULE B - CLASSIFICATION OF USES OF LAND AND BUILDINGS

GROUP	CLASS	EXAMPLES
ASSEMBLY USES	Theatre	Motion Picture Theatres T.V. Studios admitting an audience.
ASSEMBLY USES	Cultural and Civic	Libraries, Museums, Art Galleries, Court Rooms, Meeting Rooms, Council Chambers
ASSEMBLY USES	Protection	Fire and Police Stations
ASSEMBLY USES	General Assembly	Community Halls, Lodge Halls, Dance Halls, Gymnasia, Auditoria, Bowling Alleys
ASSEMBLY USES	Educational	Schools, Colleges (non-residential)
ASSEMBLY USES	Place of Worship	Churches and similar places of worship, Church Halls
ASSEMBLY USES	Passenger Assembly	Passenger Terminals
ASSEMBLY USES	Club and Lodge	Private Clubs and Lodges (non-residential)
ASSEMBLY USES	Catering	Restaurants, Bars, Lounges
ASSEMBLY USES	Funeral Home	Funeral Homes and Chapels
ASSEMBLY USES	Child Care	Day Care Centres
ASSEMBLY USES	Amusement	Electronic Games Arcades, Pinball Parlours, Poolrooms
ASSEMBLY USES	Indoor Assembly	Arenas, Armouries, Ice Rinks, Indoor Swimming Pools

# SCHEDULE B - CLASSIFICATION OF USES OF LAND AND BUILDINGS...cont'd

GROUP	CLASS	EXAMPLES
ASSEMBLY USES	Outdoor Assembly	Bleachers, Grandstands, Outdoor Ice Rinks and Swimming Pools, Amusement Parks and Fair-grounds, Exhibition Grounds, Drive-in Theatres, Paint Ball
ASSEMBLY USES	Campground	Campgrounds, Recreational Vehicle and Travel Trailer, Campgrounds
INSTITUTIONAL USES	Penal and Correctional Detention	Jails, Penitentiaries, Police Stations (with detention quarters), Prisons, Psychiatric, Hospitals (with detention quarters), Reformatories
INSTITUTIONAL USES	Medical Treatment and Special Care	Children's Homes, Convalescent Homes Homes for Aged, Hospitals, Infirmaries
RESIDENTIAL USES	Single Dwelling	Single Detached Dwellings, Family & Group Homes
RESIDENTIAL USES	Mini-Home	Mini-Home
RESIDENTIAL USES	Double Dwelling	Semi-detached Dwelling, Duplex Dwellings, Family & Group Homes
RESIDENTIAL USES	Row Dwelling	Row Houses, Town Houses, Family & Group Homes
RESIDENTIAL USES	Apartment	Apartment
RESIDENTIAL USES	Apartment Building	Apartments, Family & Group Homes

SCHEDULE B - CLASSIFICATION OF USES OF LAND AND BUILDINGScont'd				
GROUP	CLASS	EXAMPLES		
RESIDENTIAL USES	Collective Residential	Educational Residences, Nurses and Hospital Residences, etc.		
RESIDENTIAL USES	Boarding House Residential and/or Bed and Breakfast	Boarding Houses, Lodging Houses, Bed and Breakfast		
RESIDENTIAL USES	Commercial Residential	Hotels & Motels, Hostels, Residential Clubs		
RESIDENTIAL USES	Seasonal Residential	Summer Homes & Cabins, Hunting & Fishing Cabins		
RESIDENTIAL USES	Mobile Homes	Mobile Homes		
RESIDENTIAL USES	Mobile Home Park or Subdivision	Mobile Home Park or Subdivision		
RESIDENTIAL USES	Seniors' Housing and Personal Care Facilities	Seniors' Housing and Personal Care Facilities		
BUSINESS & PERSONAL SERVICE USES	Office	Offices (including Government Offices), Banks		
BUSINESS & PERSONAL SERVICE USES	Medical and Professional	Medical Offices and Consulting Rooms, Dental Offices & Surgeries, Legal Offices & Similar Professional Offices		
BUSINESS & PERSONAL SERVICE USES	Personal Service	Barbers, Hairdressers, Beauty Parlours, Small Appliance Repairs		
BUSINESS & PERSONAL SERVICE USES	General Service	Self-service Laundries, Dry Cleaners (not using flammable or explosive substances), Small Tool and Appliance Rentals, Travel Agents		
BUSINESS & PERSONAL SERVICE USES	Communications	Radio Stations, Telephone Exchanges		

SCHEDULE B - CLASSIFICATION OF USES OF LAND AND BUILDINGScont'd			
GROUP	CLASS	EXAMPLES	
BUSINESS & PERSONAL SERVICE USES	Police Station	Police Stations without detention quarters	
BUSINESS & PERSONAL SERVICE USES	Taxi Stand	Taxi Stands	
BUSINESS & PERSONAL SERVICE USES	Take-out Food Service	Take-out Food Service	
BUSINESS & PERSONAL SERVICE USES	Veterinary	Veterinary Surgeries	
MERCANTILE USES	Shopping Centre	Shopping Centres	
MERCANTILE USES	Shop	Retail Shops and Stores and Showrooms, Department Stores	
MERCANTILE USES	Indoor Market	Market Halls, Auction Halls	
MERCANTILE USES	Outdoor Market	Market Grounds, Animal Markets, Produce and Fruit Stands, Fish Stalls	
MERCANTILE USES	Convenience Store	Confectionary Stores, Corner Stores, Gift Shops, Specialty Shops	
INDUSTRIAL USES	Hazardous Industry	Bulk Storage of hazardous liquids and substances, Chemical Plants, Distilleries, Feed Mills, & Lacquer, Mattress, Paint, Varnish, and Rubber Factories, Spray Painting	
INDUSTRIAL USES	General Industry	Factories, Cold Storage Plants, Freight Depots General Garages, Commercial Garages, Warehouses, Workshops, Laboratories, Laundries, Planing Mills, Printing Plants, Contractors' Yards	
INDUSTRIAL USES	Service Station	Gasoline Service Stations, Gas Bars, Car Wash	

SCHEDULE B - CLASSIFICATION OF USES OF LAND AND BUILDINGScont'd			
GROUP	CLASS	EXAMPLES	
INDUSTRIAL USES	Light Industry	Light Industry, Parking Garages, Indoor Storage, Warehouses, Workshops	
NON-BUILDING USES	Agriculture	Commercial Farms, Hobby Farms, Market Gardens & Nurseries	
NON-BUILDING USES	Forestry	Tree Nurseries, Silviculture	
NON-BUILDING USES	Mineral Exploration	Mineral Exploration	
NON-BUILDING USES	Mineral Working	Quarries, Pits	
NON-BUILDING USES	Mining	Mining, Oil Wells	
NON-BUILDING USES	Recreational Open Space	Playing Fields, Sports Grounds, Parks, Playgrounds, Recreational Trails	
NON-BUILDING USES	Conservation	Watersheds, Buffer Strips, Flood Plains, Architectural, Historical and Scenic Sites, Steep Slopes, Wildlife Sanctuaries	
NON-BUILDING USES	Cemetery	Cemeteries, Graveyards	
NON-BUILDING USES	Scrap Yard	Car Wrecking Yards, Junk Yards, Scrap Dealers	
NON-BUILDING USES	Solid Waste	Solid Waste Disposal, Sanitary Land Fill Incinerators	
NON-BUILDING USES	Animal	Animal Pounds, Kennels, Zoos	
NON-BUILDING USES	Antenna	TV, Radio and Communications Transmitting and Receiving Masts and Antennae	
SCHEDULE B - CLASSIFICATION OF USES OF LAND AND BUILDINGScont'd			

GROUP	CLASS	EXAMPLES
NON-BUILDING USES	Transportation	Airfields, Docks, Marina, Yacht Club, Boating Club, Boat House and Harbours
NON-BUILDING USES	Utilities	Windmills, Wind Turbines, Solar, and other energy sources not classed as a Public Utility under the Public Utilities Act.

#### SCHEDULE C - USE ZONE SCHEDULES

Schedule C contains tables showing the use classes which may be permitted or which may be treated as discretionary use classes for the purpose of these Regulations. The tables also indicate the required standards of development and may also include conditions affecting some or all of the use classes.

Before issuing an Approval in Principle or a permit for a development, the Town shall review the application to ensure that it is in compliance with Application, Parts I – General Regulations, II – General Development Standards, III – Advertisements, IV – Subdivision of Land; and Schedules A – Definitions, B – Classification of Uses of Land and Buildings and C – Use Zone Schedules.

Schedule C contains tables for the following Use Zones:

RES
MD
PU
IND
MIN
RU
SR
SWD
WC
<b>PPWS</b>
EP
EP-MU

# **USE ZONE TABLE**

# **RESIDENTIAL (RES) ZONE**

ZONE TITLE RESIDENTIAL (RES)

PERMITTED USE CLASSES - (see Regulation 87)

Conservation, Double Dwelling, Mini-Home, Recreational Open Space and Single Dwelling

DISCRETIONARY USE CLASSES - (see Regulations 24 and 88)

Antenna, Apartment Building, Child Care, Mobile Home, Row Dwelling, Seniors' Housing and Personal Care Facilities (Condition 4)

STANDARDS MUNICIPAL WATER AND SEWER	WHERE PERMITTED			
	Child Care, Mini-Home, Mobile Home Single Dwelling	Double Dwelling	Row Dwelling	Apartment Building
Lot area (m²) (min- imum	1125 m <sup>2</sup> or at the discretion of the Town subject to Regulation 24 may reduce down to 450 m <sup>2</sup>	1125 m <sup>2</sup> or at the discretion of the Town subject to Regulation 24 may reduce down to 750 m <sup>2</sup>	350* (average)	250*
Frontage (m) (mini- mum)	25 m or at the discretion of the Town subject to Regulation 24 down to 15 m per dwelling	25	12* (average)	36
Building Line Setback (m) (minimum)	6	6	8	8

Building Line Setback Highway 220 (m) (minimum)	10	10	10	10
Sideyard Width (m) (minimum)	1	1	1	5
Sideyard Width Flanking Road	Same as Building Line Setback	Same as Building Line Setback	Same as Building Line Setback	Same as Building Line Setback
Rearyard Depth (m) (minimum)	9	9	9	9
Lot Coverage (%) (maximum)	33	33	33	33
Height (m) (maximum)	8	8	10	10
NOTES:  * Per dwelling unit.				

#### **CONDITIONS**

# 1. Municipal Services, Unserviced and Semi-Serviced Lots

Development shall be connected to municipal water and sewer services where feasible.

Development on unserviced and semi-serviced lots is subject to the requirements set out "Private Sewage Disposal and Water Supply Standards", and/or other applicable requirements of Service NL and the Department of Environment and Conservation.

# 2. Discretionary Uses – Site Standards

Unless the requirements are already set out, the requirements for discretionary uses shall be as determined by the Town.

Discretionary uses shall be compatible with nearby residential uses.

# 3. Home Business Accessory Use

Home Business Accessory Use (Regulation 44) is a discretionary use in this zone.

## 4. Recreational Open Space

As determined by the Town.

#### 4. Seniors' Housing and Personal Care Facilities

Senior's Housing and Personal Care Facilities shall be compatible with nearby residential uses. Except that the minimum side yard shall be 5 metres, all other requirements for a single dwelling shall apply, and furthermore:

- (a) the development shall be planned as a single development with all of the necessary facilities and services;
- (b) the development shall be tailored to the needs of the persons occupying the development in accordance with their condition;
- (c) the overall design of the development including road layout, landscaping, building design and location, parking areas, and so forth is such that it is attractive, and compatible with other uses in the vicinity;
- (d) a single management authority shall be responsible for the maintenance of properties within the development;
- (e) building types can be those necessary to serve the purposes of the development, including a variety of dwelling types, special purpose structures, communal storage areas and workshops for the use of the residents, communal garages and care facilities;
- (f) the total lot coverage of all buildings does not exceed 33%;
- (g) the parking standards shall be tailored to the needs of the users of the facilities, provided that there is adequate provision for both residents an visitors, and provided that where independent living accommodation is provided in single, double or row dwelling types that at least one (1) parking space per dwelling unit is provided adjacent the dwelling unit;
- (h) the development is connected to the Town's municipal water and sewer services.

# 5. Subsidiary Apartment Accessory Use

Subsidiary Apartment Accessory Use (Regulation 60) is permitted in this zone.

#### **USE ZONE TABLE**

# MIXED DEVELOPMENT (MD) ZONE

# **ZONE TITLE**

MIXED DEVELOPMENT (MD)

PERMITTED USE CLASSES (see Regulation 87)

Antenna, Apartment, Apartment Building, Boarding House Residential and Bed and Breakfast, Catering (Restaurants only), Child Care, Commercial – Residential, Communications, Conservation, Convenience Store, Cultural and Civic, Double Dwelling, Educational, Funeral Home, General Service, Indoor Market, Medical and Professional, Mini Home, Office, Personal Service, Protection, Recreational Open Space, Seniors' Housing and Personal Care Facilities, Shop, Single Dwelling, Take-Out Food Service, Transportation, Veterinary

DISCRETIONARY USE CLASSES - (see Regulations 24 and 88)

Animal, Campground, Catering (bars and lounges), Club and Lodge, General Industry, Indoor Assembly, Light Industry, Mineral Exploration, Outdoor Assembly, Outdoor Market, Place of Worship, Service Station, Shopping Centre, Taxi Stand, Theatre

#### STANDARDS - RESIDENTIAL

The requirements for the following uses shall be as set out in the Residential Zone: Apartment Building, Boarding House Residential and Bed and Breakfast, Double Dwelling, Mini Home, Mobile Home, Row Dwelling, Seniors' Housing and Personal Care Facilities, and Single Dwelling.

Apartment attached to a non-residential use is deemed to form part of the non-residential use.

### STANDARDS - NON RESIDENTIAL

Excluding Antenna, Conservation and Recreational Open Space where the standards are as determined by the Town, the following standards shall apply to all non-residential and commercial-residential uses:

Lot Area (m<sup>2</sup>) (minimum) – as determined by the Town

Frontage (m) (minimum) – as determined by the Town

Building Line Setback (metres) (minimum) – 6 metres, except for Highway 220 where the minimum building line setback is 15 metres

Sideyard Width (metres) (minimum) – 5 metres

Sideyard Width Flanking Road – Same as Building Line Setback

Rearyard Depth (metres) (minimum) – 10 metres

Lot Coverage (%) (maximum) – as determined by the Town

Height (metres) (maximum) – 10 metres

#### CONDITIONS

# 1. Municipal Services, Unserviced and Semi-Serviced Lots

Development shall be connected to municipal water and sewer services where feasible.

Development on unserviced and semi-serviced lots is subject to the requirements set out "Private Sewage Disposal and Water Supply Standards", and/or other applicable requirements of Service NL and the Department of Environment and Conservation.

# 2. Home Business Accessory Use

Home Business Accessory Use (Regulation 44) is permitted in this zone.

### 3. Mineral Exploration

Mineral Exploration may only be permitted where there are established minerals leases or claims north of Highway 220, exclusive of areas which are already developed.

#### 4. Non Residential Uses

Non-residential uses shall be compatible with nearby existing and proposed residential and other uses. In general, and unless the area is already non-residential in nature, significant non-residential uses shall have frontage on a major road – such as Water Street East, Water Street West, Riverside Drive, Laurentian Avenue and Highway 220.

# 5. Open Storage – Non-Residential Uses

The Town will not permit non-residential uses open dry storage of materials, goods and machinery, on sites abutting a residential property. Where permitted, open storage shall meet the following requirements:

- a) open storage areas shall be enclosed by a wall or fence not less than 2 metres in height constructed of uniform materials approved by the Town;
- b) open storage areas shall be maintained with a stable surface to prevent raising or movement of dust, clay, mud, and loose particles.

### 6. Service Stations

The following requirements shall apply to all proposed service stations:

- a) all gasoline pumps shall be located on pump islands designed for such purpose, and to which automobiles may gain access from either side;
- b) pump islands shall be set back at least 4 metres from the front lot line;
- c) accesses shall not be less than 7 metres wide and shall be clearly marked, and where a service station is located on a corner lot, the minimum distance between an access and the intersection of street lines at the junction shall be 10 metres and the lot line between entrances shall be clearly indicated.

# 7. Subsidiary Apartment Accessory Use

Subsidiary Apartment Accessory Use (Regulation 60) is permitted in this zone.

# **PUBLIC (PU) ZONE**

**ZONE TITLE** 

PUBLIC (PU)

PERMITTED USE CLASSES - (see Regulation 87)

Antenna, Child Care, Collective Residential, Conservation, Cultural and Civic, Educational, General Assembly, Indoor Assembly, Medical and Professional, Medical Treatment and Special Care, Outdoor Assembly, Personal Service, Place of Worship, Protection, Recreational Open Space, Senior's Housing and Personal Care Facilities

DISCRETIONARY USE CLASSES - (see Regulations 24 and 88)

Catering, Club or Lodge

### **CONDITIONS**

# 1. Municipal Services, Unserviced and Semi-Serviced Lots

Development shall be connected to municipal water and sewer services where feasible.

Development on unserviced and semi-serviced lots is subject to the requirements set out "Private Sewage Disposal and Water Supply Standards", and/or other applicable requirements of Service NL and the Department of Environment and Conservation.

# 2. Development Standards

Minimum Building Line Setback.	10 metres
Minimum Sideyard Width	1 metre
Minimum Rearyard Depth	15 metres
Maximum Height	15 metres

# **INDUSTRIAL (IND) ZONE**

ZONE TITLE

INDUSTRIAL (IND)

PERMITTED USE CLASSES - (see Regulation 87)

Antenna, Conservation, General Industry, Light Industry, Transportation

DISCRETIONARY USE CLASSES - (see Regulations 23 and 88)

All use classes in the Business And Personal Service Uses Group, Hazardous Industry, Indoor Market, Mineral Exploration, Outdoor Market, Recreational Open Space and Shop

### CONDITIONS

# 1. Municipal Services, Unserviced and Semi-Serviced Lots

Development shall be connected to municipal water and sewer services where feasible.

Development on unserviced and semi-serviced lots is subject to the requirements set out "Private Sewage Disposal and Water Supply Standards", and/or other applicable requirements of Service NL and the Department of Environment and Conservation.

# 2. General Development Standards

Development standards are as determined by the Town and relevant Provincial and Federal agencies.

### 3. Hazardous and Other Industry – Residential Uses

Hazardous and other potentially hazardous or high impact industrial uses shall be suitably buffered from existing and proposed residential uses.

# MINING (MIN) ZONE

**ZONE TITLE** 

MINING (MIN)

PERMITTED USE CLASSES - (see Regulation 87)

Antenna, Conservation, General Industry, Hazardous Industry, Light Industry, Mineral Exploration, Mineral Working, Mining, Office, Transportation

DISCRETIONARY USE CLASSES - (see Regulations 24 and 88)

General Industry, Light Industry, Recreational Open Space, Utilities

### **CONDITIONS**

#### 1. General

All development in this zone is subject to the approval of the Town along with the Department of Natural Resources, and where applicable, the Department of Environment and Conservation and other relevant authorities. In addition, Mineral Workings are subject to Conditions 4 to 17 of this zone.

Development on unserviced and semi-serviced lots is subject to the requirements set out in "Private Sewage Disposal and Water Supply Standards", and/or other applicable requirements of Service NL and the Department of Environment and Conservation.

# 2. Permitted and Discretionary General, Hazardous and Light Industry Use Classes

Permitted industrial uses shall be related to mineral extraction and processing. Discretionary industrial uses shall be compatible with mineral extraction and processing activities.

# 3. Recreational Open Space

Recreational Open Space is limited to designated trails.

# 4. Separation from Adjacent Uses

50 metres

Unless the Town is satisfied that the mineral working will not create a nuisance and will not adversely affect the amenity of the specified development or natural feature, no mineral working shall be located closer than the minimum distances set out below to the specified development or natural feature:

Existing or Proposed Residential Development 300 metres

Any Other Existing or Proposed Development 150 metres

Public Highway or street 50 metres

Protected Road 90 metres

# 5. Screening

Waterbody or watercourse

A mineral working shall be screened in the manner described below where it is visible from a public street or highway, developed area, or area likely to be developed during the life of the use.

- (a) Where tree screens exist between the mineral working and adjacent public highways and streets or other land uses (excepting forestry and agriculture), the tree screens shall be retained in a 30-metre wide strip of vegetation so that visibility of any part of the use from the surrounding uses or streets will be prevented. The tree screens must be maintained by the owner or occupier of the use to retain 30 metres in a forested appearance. Where vegetation dies or is removed from the 30-metre strip, the Town may require new trees of a minimum height of 1 metre be planted to fill in the areas affected to the satisfaction of the Town or, at the discretion of the Town, Condition 5 (b) must be undertaken.
- (b) Where no tree screens exist of sufficient width and density to constitute a visual screen, earthen berms shall be constructed to a height sufficient to prevent visibility of any part of the mineral working from adjacent uses (excepting forestry and agriculture), or adjacent public highways and streets. The berms shall be landscaped to the Town's satisfaction.
- (c) Where natural topography creates a visual screen between mineral workings and adjacent public highways and streets or other land uses (excepting forestry and agriculture), additional screening may not be

required.

(d) Where effective screening for any mineral working or associated processing or manufacturing use cannot be installed or located as required in (a) - (c) above, the Town may refuse to permit the use or associated activity.

### 6. Fencing

The Town may require the mineral working site or excavated areas of a pit or quarry working to be enclosed by a fence designed and constructed to its specifications and no less than 1.8 metres in height.

### 7. Water Pollution

No mineral working or associated storm or sanitary drainage shall unacceptably reduce the quality of water in any body of water or watercourse. Any access road to a pit or quarry working which crosses a brook or stream shall be bridged or culverted at the crossing in accordance with the Regulations of the Department of Environment and Conservation.

# 8. Water Ponding

No mineral working shall result in the excavation of areas below the level of the water table, nor in any way cause the accumulation or ponding of water in any part of the site. Settling ponds may be permitted with the approval of the Department of Environment and Conservation.

### 9. Erosion Control

No mineral working shall be carried out in a manner so as to cause erosion of adjacent land.

### 10. Site Maintenance

The mineral working shall be kept clean of refuse, abandoned vehicles, and abandoned equipment and any derelict buildings.

### 11. Access Roads

During extended periods of shutdown, access roads to a mineral working shall be ditched or barred to the satisfaction of the Town.

### 12. Stockpiling Cover Material

All stumps, organic material and topsoil shall be stripped and stockpiled at least 5 metres from active quarry or stockpile areas. The owner or operator shall ensure that the quality of the topsoil is not affected by dilution with other materials.

# 13. Operating Plant and Associated Processing and Manufacturing

The Town may permit processing and manufacturing use associated with mineral workings provided that, in the opinion of the Town, the use does not create a nuisance nor is liable to become a nuisance or offensive by the creation of noise or vibration, or by reason of the emission of fumes, dust, dirt, objectionable odour, or by reason of unsightly storage of materials.

- **14.** (A) All permanent or temporary buildings, plants and structures associated with processing and manufacturing shall be located so as not to interfere with the present or future extraction of aggregate resources.
  - (B) No non-mineral working activity shall be permitted until its impact on the mineral resources of the area has been determined.
- 15. The Town may specify a minimum separation distance between operating plant or associated processing and manufacturing structure or equipment and adjacent developed areas likely to be developed during the life of the mineral working.

### 16. Termination and Site Rehabilitation

Upon completion of the mineral working, the following work shall be carried out by the operation:

- (a) All buildings, machinery and equipment shall be removed.
- (b) All pit and quarry slopes shall be graded to slopes less than 20° or to the slope conforming to that existing prior to the mineral working.
- (c) Topsoil and any organic materials shall be re-spread over the entire quarried area.
- (d) The access road to the working shall be ditched or barred to the satisfaction of the Town.

17. If the mineral working contains reserves of material sufficient to support further extraction operations, the Town may require the work described above to be carried out only in areas of the site where extraction has depleted aggregate reserves.

# **RURAL (RU) ZONE**

**ZONE TITLE** 

RURAL (RU)

PERMITTED USE CLASSES - (see Regulation 87)

Agriculture, Conservation, Forestry, Mineral Exploration, Recreational Open Space

DISCRETIONARY USE CLASSES - (see Regulations 24 and 88)

Animal, Antenna, Cemetery, fisheries related Light Industry, Mineral Working, Mining, Outdoor Assembly, Outdoor Market, Seasonal Residential, Utilities, Veterinary

### **CONDITIONS**

#### 1. General

All development in this zone is subject to the approval of the Town along with the Department of Natural Resources, and where applicable, the Department of Environment and Conservation and other relevant authorities. In addition, Mineral Workings are subject to Conditions 4 to 17 of the Mining Zone.

Development on unserviced and semi-serviced lots is subject to the requirements set out in "Private Sewage Disposal and Water Supply Standards", and/or other applicable requirements of Service NL and the Department of Environment and Conservation.

### 2. Discretionary Use Classes

The discretionary use classes listed in this table may be permitted at the discretion of the Town provided that they are complementary to uses within the permitted use classes or that their development will not inhibit or prejudice the existence or the development of such uses, and in the case of general industry that they are restricted to the maintenance and repair of equipment, processing and storage related to agriculture or forestry uses.

# 3. Seasonal Residential

Seasonal residences and/or hunting cabins may be permitted where they are located well away from the built-up or serviced urban area of the Town and have no publicly maintained road access.

# **SEASONAL RESIDENCES (SR) ZONE**

ZONE TITLE

SEASONAL RESIDENCES (SR)

PERMITTED USE CLASSES - (see Regulation 87)

Antenna, Conservation, Recreational Open Space, Seasonal Residential

### **CONDITIONS**

All development in this zone is subject to the approval of the Town along with Service NL and where applicable, the Department of Environment and Conservation and other relevant authorities.

Development on unserviced and semi-serviced lots is subject to the requirements set out in "Private Sewage Disposal and Water Supply Standards", and/or other applicable requirements of Service NL and the Department of Environment and Conservation.

# SOLID WASTE DISPOSAL (SWD) ZONE

ZONE TITLE	SOLID WASTE DISPOSAL	(SWD)
------------	----------------------	-------

PERMITTED USE CLASSES - (see Regulation 87)

Antenna, Conservation, Light Industry, General Industry, Scrap Yard, Solid Waste

### CONDITIONS

### 1. General

All development in this zone is subject to the approval of the Town along with the Department of Natural Resources, and where applicable, the Department of Environment and Conservation and other relevant authorities.

Development on unserviced and semi-serviced lots is subject to the requirements set out in "Private Sewage Disposal and Water Supply Standards", and/or other applicable requirements of Service NL and the Department of Environment and Conservation.

# 2. General Industry and Light Industry

General industry and light industry are limited to uses related to the recycling, storage and processing of solid waste

# 3. Scrap Yard and Solid Waste Disposal

Unless the Town is satisfied that the use will not create a nuisance and will not adversely affect the amenity of the specified development or natural feature, no scrap yard or solid waste storage or disposal site shall be located closer than the minimum distances set out below to the specified development or natural feature:

Type of Development	Minimum Distance from Solid Waste Site or Scrap Yard
Existing or proposed residential development	300 metres
Any other developable area or area likely to be developed during the life of the scrapyard or solid waste use	

Public highway or street	50 metres
Protected Road	90 metres
Waterbody or watercourse	50 metres

# WATERSHED CONSERVATION (WC) ZONE

ZONE TITLE

WATERSHED CONSERVATION (WC)

PERMITTED USE CLASSES - (see Regulation 87)

Conservation

DISCRETIONARY USE CLASSES – (see Regulations 24 and 88)

Agriculture, Antenna, Forestry, Recreational Open Space

### CONDITIONS

All development in this zone is subject to the approval of the Town along with the Department of Environment and Conservation and other relevant authorities.

The discretionary use classes listed in this table may be permitted at the discretion of the Town provided that the development will not diminish the quality or quantity of public water supply available from the watershed.

# PROTECTED PUBLIC WATER SUPPLY (PPWS) ZONE

ZONE TITLE PROTECTED PUBLIC WATER SUPPLY (PPWS) ZONE

PERMITTED USE CLASSES - (see Regulation 87)

Conservation

DISCRETIONARY USE CLASSES - (see Regulations 24 and 88)

Forestry, Recreational Open Space

### **CONDITIONS**

#### 1. General Conditions and Referrals

In addition to any other approvals or requirements by the Town, all development in this zone shall be subject to the approval of the Minister of Environment and Conservation.

Conditions 1, 2, 3, 4, and 5 are based upon Department of Environment and Conservation Policy Directive W.R. 95-01 - Water Resources Division as modified.

### 2. Activities Not Permitted

The following activities shall not be permitted in this zone:

- placing, depositing or discharging or permitting the placing, depositing or discharging into a body of water any sewage, refuse, chemicals, municipal and industrial wastes or any other material which impairs or has potential to impair water quality;
- b) using a waterway or wetland or specified buffer zones for any activity detrimental to water quality, and not permitted in the Environment Act;
- using ice covered water body for transporting logs or wood, riding skidoos/motor vehicles/all terrain vehicles, leading of animals, or any other activity, including littering, which impairs or has potential to impair water quality;

- d) using or operating existing facilities in such a manner that impairs or has potential to impair water quality;
- e) storage and disposal of pesticides and manure, application of manure and chemicals in specified buffer zones, extensive land clearing, and peat land drainage without adequate treatment.
- f) application of herbicides in the right-of-way, and use of chemically treated utility poles and other related structures; and,
- g) any other storage or disposal facilities that the Minister of Environment and Conservation considers environmentally unacceptable.

# 3. Activities Regulated

Subject to the other provisions of these Regulations, in this zone no person shall undertake any of the following activities without obtaining prior written approval from the Minister of Environment and Conservation and a permit from the Town:

- a) expansion and upgrading of the existing activities, operations or facilities;
- land clearing or drainage, construction of access roads, servicing of lands for subsequent use, or extension and upgrading of existing buildings or facilities;
- installation of storm or sanitary sewer pipelines, pipelines for transmission of water for hydroelectric generation, agriculture uses, or any other purposes;
- d) construction of roads, bridges, culverts, and other stream crossings, and installation of power and telecommunication transmission lines;
- e) modification to intake structures, pump house, reservoir; and
- f) any other development or activity which, in the opinion of the Minister of Environment and Conservation, has caused impairment or has potential to impair water quality.

### 4. Approval Process

(1) The proponent shall submit a detailed development plan along with maps, drawings and specifications and other information as required by the Town

and the Minister of Environment and Conservation for approval.

- (2) The Minister of Environment and Conservation may, on the recommendation of his/her officials, issue a certificate of approval for the proposed development on such terms and conditions as the Minister considers necessary to protect water quality.
- (3) The proponent shall obtain separate approvals from the Minister of Environment and Conservation for all permanent or temporary stream crossings or for alteration to bodies of water that may be necessary to carry out the approved development.
- (4) The proponent shall also obtain licences, permits or approvals under other Acts and Regulations, including the Development Regulations as required prior to commencing the approved work.
- (5) The proponent of the approved development shall notify the Town by providing a copy of the approval issued under this policy before commencing the work.
- (6) The proponent shall maintain adequate liaison and consultation with the person or Town responsible for the operation and maintenance of the waterworks during the implementation and operation of the approved work.
- (7) The Minister of Environment and Conservation may require the inspection of the approved development from time to time by his/her officials to ensure that the development is carried out in an environmentally acceptable manner and the proponent is complying with the terms and conditions of the approval.
- (8) The Minister of Environment and Conservation may require a proponent to monitor water quality according to a monitoring program approved by the Minister in order to evaluate the impact of the approved development on public water supply.

### 5. Buffer Zones

The proponents shall provide the following widths of buffer zones along and around water bodies from the high water mark in a designated area:

Water Body Width of Buffer Zones	
----------------------------------	--

Intake pond or lake	a minimum of 150 metres
River intake	a minimum of 150 metres for a distance of one kilometre upstream and 100 metres downstream
Main river channel	a minimum of 75 metres
Major tributaries, lakes or ponds	a minimum of 50 metres
Other water bodies	a minimum of 30 metres

No development activity shall be permitted in buffer zones except those that are intended to promote vegetation.

# 6. Discretionary Use Classes

The discretionary use classes may be permitted at the discretion of the Town provided that they are compatible or complementary to uses within the permitted use classes, or that their development will not inhibit or prejudice the quality of water for domestic purposes which in future would flow or which flows into the Town water pipes from sources within the Protected Public Water Supply Zone.

# **ENVIRONMENTAL PROTECTION (EP) ZONE**

ZONE TITLE ENVIRONMENTAL PROTECTION (EP)

PERMITTED USE CLASSES (see Regulation 87)

Conservation

DISCRETIONARY USE CLASSES (see Regulations 24 and 88)

Light Industry, Mineral Exploration, Recreational Open Space, Transportation

### **CONDITIONS**

All development in this zone is subject to the approval of the Department of Environment and Conservation and other relevant agencies along with the Town.

Light industry and Transportation use classes are limited to fisheries related uses and wharves associated with residential uses.

# **ENVIRONMENTAL PROTECTION – MANAGEMENT UNIT (EP-MU) ZONE**

**ZONE TITLE** 

ENVIRONMENTAL PROTECTION – MANAGEMENT UNIT (EP-MU)

PERMITTED USE CLASSES (see Regulation 87)

Conservation

DISCRETIONARY USE CLASSES (see Regulations 24 and 88)

Recreational Open Space

### **CONDITIONS**

All development in this zone is subject to the approval of the Department of Environment and Conservation, Wildlife Division and other relevant agencies along with the Town.

### **SCHEDULE D**

### **OFF-STREET PARKING REQUIREMENTS**

The off-street parking requirements for uses in the various use classes set out in Schedule B shall be as set out in the following table.

In the case of developments including uses in more than one use class, these standards shall be regarded as cumulative.

Adequate off-street provision for drop-off and pick-up of persons shall be provided in developments where required, such uses within the educational, passenger assembly, child care, medical treatment and special care, commercial residential and take-out food service use classes.

CLASS	MINIMUM OFF-STREET PARKING REQUIREMENT
Theatre	One space for every 5 seats.
Cultural and Civic	One space for every 50 square metres of gross floor
	areas.
General Assembly	One space for every 10 square metres of gross floor area.
Educational	Schools - 2 spaces for every classroom.
	Further education - 1 space for every 5 persons using the
	facilities (students, faculty and staff).
Place of Worship	One space for every 5 seats.
Passenger Assembly	As specified by the Town.
Club and Lodge	One space for every 3 persons that may be
	accommodated at one time.
Catering	One space for every 3 customers that may be
	accommodated at one time.
Funeral Home	One space for every 10 square metres of gross floor area.
Child Care	One space for every 20 square metres of gross floor area
Amusement	One space for every 10 square metres of gross floor area.
Outdoor Assembly	As specified by the Town.
CLASS	MINIMUM OFF-STREET PARKING REQUIREMENT
Penal and Correctional Detention	As specified by the Town.

Medical Treatment and	Once space per 20 square metres of suite or ward area
Special Care	
Single Dwelling	Two spaces for every dwelling unit.
Double Dwelling	Two spaces for every dwelling unit.
Row Dwelling	Two spaces for every dwelling unit.
Apartment Building	Three spaces for every two dwelling units.
Collective Residential	As specified by the Town.
Boarding Houses, Lodging Houses	As specified by the Town.
Commercial Residential	One space for every guest room.
Seasonal Residential	One space per dwelling unit.
Mobile Homes	Two spaces for every dwelling unit.
Office	One space for every 20 m <sup>2</sup> of gross floor area.
Medical and Professional	One space for every 20 m <sup>2</sup> of gross floor area.
Personal Service	One space for every 20 m <sup>2</sup> of gross floor area.
General Service	One space for every 20 m <sup>2</sup> of gross floor area.
Communications	As specified by the Town.
Police Station	As specified by the Town.
Taxi Stand	As specified by the Town.
Take-out Food Service	One space for every 20 m <sup>2</sup> of gross floor area.
Veterinary	One space for every 20 m <sup>2</sup> of gross floor area.
Shopping Centre	One space for every 15 m <sup>2</sup> of gross floor area.
Shop	One space for every 20 m <sup>2</sup> of gross floor area.
Indoor Market	As specified by the Town.
Outdoor Market	As specified by the Town.
Convenience Store	One space for every 20 m <sup>2</sup> of gross floor area.
Hazardous Industry	As specified by the Town, but not less than one space per
	100 m <sup>2</sup> of gross floor area or 10 parking spaces,
	whichever is greater.
General Industry	As specified by the Town, but not less than one space per
	100 m <sup>2</sup> of gross floor area or 10 parking spaces,
	whichever is greater.
Service Station	One space for every 20 m <sup>2</sup> of gross floor area.

CLASS	MINIMUM OFF-STREET PARKING REQUIREMENT
Light Industry	As specified by the Town, but not less than one space per 50 m <sup>2</sup> of gross floor area or 5 parking spaces, whichever
Agriculture	is greater. Not specified.
Forestry	Not specified.
Mineral Working	Not specified.
Mining	Not specified.
Recreational Open Space	Not specified.
Conservation	Not specified.
Cemetery	Not specified.
Scrap Yard	Not specified.
Solid Waste	Not specified.
Animal	Not specified.
Antenna	Not specified.
Transportation	As determined by the Town, taking into consideration
	associated uses, such as boat repairs, and other facilities and services.

### SCHEDULE E - WATERWAYS AND WETLANDS - W.R. 97-1 AND W.R. 97-2

NOTE: Schedule E sets out the applicable policy directives under the Water Resources Act concerning development in and near bodies of water – waterways and wetlands – as described in Part II of the Development Regulations. These directives were obtained from the Government of Newfoundland and Labrador Department of Environment and Conservation Website and may be amended or changed without notice.

#### WATERWAYS

Development in Shore Water Zones - Policy Directive W.R. 97-1

#### 1.0 INTRODUCTION

The shore water zone is the interface between land and water, and includes the land along the edge of an ocean, or a fresh water body. The shore water zone owes its unique ecological attributes to the area encompassing both the land draining into the water body and the water body itself. Unplanned and imprudent development on shore water zones, including infilling and waste disposal, may have detrimental effects on water quality, water quantity, and on terrestrial and aquatic life and habitat. Human impacts on salt water shore zones, caused by, for example, untreated sewage disposal, surface runoff from urban and industrial sites, etc., has led to closures of bays to aquaculture and shellfish harvesting. The economic impacts of environmental damage of fresh water shore zones include loss of recreational opportunities, depreciation of land values, etc. Shore water zones are also areas that are subject to flooding, with possible adverse impacts on life and property along the zones.

# 2.0 OBJECTIVES

This policy will establish the criteria for issuing a permit under Section 48 of the *Water Resources Act*, SNL 2002 cW-4.01, for all development activities in and affecting shore water zones. The objective of the policy is to permit developments of shore water zones such that potential economic losses and impacts on water quantity, water quality, and terrestrial and aquatic habitats and life are minimized.

### 3.0 LEGISLATION

Water Resources Act, SNL 2002 cW-4.01, ("the Act") sections 30, 48 and 64

### 4.0 **DEFINITIONS**

**Body of Water** - (Statutory definition from the *Act*) "body of water" means

a surface or subterranean source of fresh or salt water within the jurisdiction of the province, whether that source usually contains liquid or frozen water or not, and includes water above the bed of the sea that is within the jurisdiction of the province, a river, stream, brook, creek, watercourse, lake, pond, spring, lagoon, ravine, gully, canal, wetland and other flowing or standing water and the land occupied by that body of water

### Shore Water Zone -

"Shore Water Zone" means the land that is intermittently occupied by water as a result of the naturally fluctuating surface water level in a body of water which can be either a fresh or salt water body and, in either case, the low water mark and high water mark of the water body defining the edges of the shore water zone.

### **Development -**

"Development" means the carrying out of an activity or operation which includes construction of wharves, moorings, jetties, other docking facilities, marinas, boathouses, etc., mechanical disturbance of the land, infilling, drainage, dredging, channelization, erosion control works, and removal of vegetation on shore water zones for social or economic benefits, or any change in the use or the intensity of use of any shore water zone.

### 5.0 POLICIES

# 5.1 High Water Level of a Water Body

The high water level of a water body is taken to be the 1:100 year return period water level. For a fresh water body, this level includes water levels caused strictly by storm runoff or hydraulic effects of ice or both. In marine situations, the level must include maximum waves, wind setup, storm surge, and ultimate mean sea levels under current global climatic forecasts for a 1:100 year design.

### 5.2 Developments Not Permitted

**5.2.1** Infilling, drainage, dredging, channelization, or removal of surface or underwater vegetation on or along shore water zones, which could aggravate flooding problems, will not be permitted.

- 5.2.2 Infilling, drainage, dredging, channelization, or removal of surface or underwater vegetation on or along shore water zones, which have unmitigable adverse water quality impacts on the shore water zones, will not be permitted.
- 5.2.3 Infilling, drainage, dredging, channelization, or removal of surface or underwater vegetation on or along shore water zones which have significant impacts on water circulation patterns within the shore water zones or on sediment deposition or accretion or removal rates along the shore water zones will not be permitted.
- 5.2.4 Placing, depositing or discharging into shore water zones of any raw sewage, refuse, municipal and industrial wastes, fuel or fuel containers, pesticides, herbicides or other chemicals or their containers, or any other material, which impairs or has the potential to impair the water quality of the shore water zones will not be permitted.
- 5.2.5 Construction of extensive paved surfaces along a shore water zone, which changes the intrinsic character of the shore water zone, will not be permitted.

# 5.3 Developments Requiring Written Permission

The following developments on or along shore water zones will be permitted subject to the prior written permission of the Minister of Environment and Conservation (the "Minister") in accordance with the *Act*:

- **5.3.1** Limited removal of surface vegetation cover for the construction of marinas, boathouses, jetties, wharves, moorings, and other docking facilities.
- 5.3.2 Construction of marinas, boathouses, jetties, wharves, moorings and other docking facilities which would require only minor disturbances to water circulation patterns within the shore water zone and which have limited impacts on sediment deposition or accretion rates along the shore water zone.
- **5.3.3** Extension and upgrading of existing buildings, structures and facilities within shore water zone areas.
- **5.3.4** Development related to recreational activities including the setting up of campgrounds, permanent and semi-permanent facilities, etc., along shore water zones.

# 5.4 Implementation of Mitigative Measures

All developments which are permitted within shore water zones and which could result in potentially adverse changes to water quantity or water quality of the shore water zone will require the implementation of mitigative measures to be specified in the terms and conditions for the environmental approval.

# 5.5 Restoration Measures

The terms and conditions of the environmental approval will specify the restoration measures to be implemented upon cessation of activities or abandonment of facilities on shore water zones.

#### WETLANDS

### Subject:

Development in Wetlands

### 1.0 INTRODUCTION

Wetlands, which include bogs, fens, marsh, swamps, and shallow water, collect and store runoff, moderate and attenuate downstream flood flows, reduce downstream flooding and erosion, clean and purify water, recharge groundwater zones, and provide unique habitat for plants and animals. The wetlands of Newfoundland and Labrador are increasingly being altered from their natural state to support alternative land uses such as agriculture, urbanization, industrial development, and recreation. Unplanned and imprudent development of wetlands, including drainage, infilling, and channelization, have detrimental effects on the wetlands' and downstream water quality and water quantity, and on terrestrial and aquatic habitat, life, flora and fauna. The potential consequences of impacts on water resources include structural damage to bridges and culverts from increased flood flows; river bed erosion causing siltation; and detrimental impacts on fish resources, drinking water quality and recreational uses of water bodies.

The problem facing wetland management is that the ecological and socioeconomic benefits of these ecosystems are usually not directly measurable and in many instances are not recognized until it is too late. The extensive nature of wetlands, peatlands in particular, in this province means that there is room for more developments to occur to meet social and economic needs, as long as hydrologic and environmental impacts are minimized.

### 2.0 OBJECTIVES

This policy will establish the criteria for issuing a permit under Section 48 of the *Water Resources Act*, SNL 2002 cW-4.011, for all development activities in and affecting wetlands. The objective of the policy is to permit developments in wetlands, which do not adversely affect the water quantity, water quality, hydrologic characteristics or functions, and terrestrial and aquatic habitats of the wetlands.

# 3.0 LEGISLATION

Water Resources Act, SNL 2002 cW-4.01, ("the Act") sections 30, 48 and 64

#### 4.0 DEFINITIONS

**Body of Water -**

(Statutory definition from the *Act*) "body of water" means a surface or subterranean source of fresh or salt water within the jurisdiction of the province, whether that source usually contains liquid or frozen water or not, and includes water above the bed of the sea that is within the jurisdiction of the province, a river, stream, brook, creek, watercourse, lake, pond, spring, lagoon, ravine, gully, canal, wetland and other flowing or standing water and the land occupied by that body of water.

Wetland -

(Statutory definition from the *Act*) "wetland" means land that has the water table at, near or above the land surface and includes bogs, fens, marshes, swamps and other shallow open water areas

Wetland development -

"Wetland development" means the carrying out of an activity or operation which includes the construction of ditches, mechanical disturbance of the ground, alteration of normal water level fluctuations, infilling, drainage, dredging, channelization, and removal of vegetation cover and/or organic matter on a wetland for social or economic benefits, or the making of any change in the use or the intensity of use of any wetland which affects its hydrologic characteristics or functions

### 5.0 POLICIES

# 5.1 Developments Not Permitted

- **5.1.1** Infilling, drainage, dredging, channelization, removal of vegetation cover or removal of soil or organic cover of wetlands which could aggravate flooding problems or have unmitigable adverse water quality or water quantity or hydrologic impacts will not be permitted.
- **5.1.2** Developments of wetlands which are located within the recharge zones of domestic, municipal or private groundwater wells will not be permitted.
- **5.1.3** Placing, depositing or discharging any raw sewage, refuse, municipal and industrial wastes, fuel or fuel containers, pesticides, herbicides or other chemicals or their containers, or any other material which impairs or has the potential to impair the water quality of wetlands will not be permitted.

# 5.2 Developments Requiring Written Permission

The following developments affecting wetlands will be permitted subject to the prior written permission of the Minister of Environment and Conservation (the

"Minister") in accordance with the Act.

- **5.2.1** Removal of the surface vegetation cover of wetlands for extraction of peat, or for preparing the area for agricultural or forestry activities.
- **5.2.2** Construction of ditches, tile fields and other types of flow conveyances to drain wetlands for extraction of peat, or for preparing the area for agricultural or forestry operations.
- **5.2.3** Removal of the topsoil or organic cover of wetlands for use as horticultural or fuel peat, or for preparing the area for agricultural or forestry activities.
- 5.2.4 Infilling, dredging, or any other disturbance of wetlands for the construction of permanent or temporary roads, bridges, culverts, trails, power and telecommunication transmission lines, pipelines, etc., through wetlands which would necessitate only minor disturbances to the vegetation and organic cover, the flow drainage pattern of the area and ground slope.
- **5.2.5** Infilling, dredging or other disturbance of wetlands for the construction of residential, commercial, industrial and institutional facilities or extension and upgrading of existing buildings and facilities within wetland areas.
- **5.2.6** Development related to recreational activities including the setting up of campgrounds, permanent and semi-permanent facilities, etc., on wetland areas.
- **5.2.7** Construction of flow control structures to alter the normal water level fluctuations of wetlands for the purposes of enhancing the quality or quantity of fish and other wildlife habitat.

# 5.3 Implementation of Mitigative Measures

All uses and developments of wetlands resulting in potentially adverse changes to water quantity or water quality or hydrologic characteristics or functions of the wetlands will require the implementation of mitigative measures to be specified in the terms and conditions for the environmental approval.

# 5.4 Restoration Measures

The terms and conditions of the environmental approval will specify the restoration measures to be implemented upon cessation of activities or abandonment of facilities on wetland areas.