

A previous version of this map was originally published uncoloured (Gower et al., 1983) and a brief description of rock types in the area was given by Gower et al. (1981). Most of the map is based on investigations carried out in 1979 and 1980, but additional field data were collected in subsequent visits. The present map also incorporates field data recorded by Eade (1962), Emslie (1976; unpublished 1995 field notes) and Erdmer (1983, 1984), making use of original field notes recorded by them or

The map is augmented by follow-up examination of stained slabs, petrographic thin sections, and whole-rock geochemical analyses. U-Pb geochronological results (Schärer et al., 1986; Emslie and Hunt, 1990; Corrigan et al., 2000), Nd-Sm isotopic data (Ashwal et al., 1986; Schärer, 1991; R.A. Creaser, unpublished - see digital database), Rb-Sr isotopic data (Brooks, 1984; Emslie et al., 1984; Schärer, 1991), K-Ar isotopic data (Emslie et al., 1984), Ar-Ar isotopic data (Reynolds, 1989; R.D. Dallmeyer - unpublished, see digital database), and paleomagnetic sites (Park and Emslie, 1983) are shown. Localities designated as mineral occurrences are based mostly on observations made during the 1980 field season, but include earlier and later reported discoveries (see Mineral Occurrence Table; current to 2009).

Since the preliminary map was published, interpretation for the region has evolved, so there are significant differences between the current and preliminary versions of this map, particularly regarding the depiction of thrusts in the northeast part of the map, most of which are yet to be confirmed. Unit modification is partly related to a compilation approach applied to the whole of eastern Labrador, but border regions of the map have been revised as a result of data integration with adjacent map areas. Geological boundaries are poorly controlled, especially away from shorelines, and have been extrapolated inland using structural observations, regional aeromagnetic data and topographic trends. Pre-1994 data station sites have been digitized from where originally located on aerial photographs or (rarely) on topographic maps, so reliability of location is likely mostly dependent on initial plotting accuracy. Subsequent locations are based on GPS-supported readings.

As is characteristic of metamorphic and plutonic terranes, individual outcrops are typically very complex, and commonly embody several different rock types. Generally, the unit polygon depicted is based on what was judged to be the dominant rock type present, but this approach was not universally followed, due to the exigencies of specific situations, such as the need to emphasize minor rock types deemed to have high significance. All rock types recorded from any individual outcrop may be determined by consulting the 'Unit designator' string for that locality given in the digital database. The user is alerted to the fact that, in the digital database, no attempt has been made to reconcile rock names applied to field outcrops, versus those applied to stained slabs, or petrographic thin sections. Differences may be due to subsequent, more refined identifications, but other reasons may apply, such the sample (or thin section) not being representative of its source material. Unit designator and polygon labels applied are based on an awareness of such factors.

Gower, C.F., 2010: Geology of the English River area (NTS sheets 13G/09, 10, 15 and 16), southeastern Labrador. Geological Survey, Mines Branch, Department of Natural Resources, Government of Newfoundland and Labrador, Map 2010-10, Open File

Geological cartography by T. Paltanavage, Cartographic Unit, Geological Survey, Department of Natural Resources. Digital NTS base maps (NTS 13G/09, 10, 15 and 16) used for this map are available from Surveys and Mapping Branch, Natural Resources Canada. Magnetic declination at the centre of the map at the start of 2010 was 23° 00' W. Elevations are in metres above sea level for NTS sheets 13G/09 and 10, and feet for NTS sheets 13G/15 and 16. Contour interval 20 metres or 50 feet. UTM (Universal Transverse Mercator) Grid Zone 21, NAD (North American Datum) 27.

Dr. C.F. Gower, Geological Survey, Mines Branch, Department of Natural Resources, Government of Newfoundland and Labrador, P.O. Box 8700, St. John's, NL, A1B 4J6, Canada. Email: cgower@gov.nl.ca. Copies of this map may be obtained from the Geoscience Publications and Information Section, Geological Survey, Mines Branch, Department of Natural Resources, Government of Newfoundland and Labrador, P.O. Box 8700, St. John's, NL, A1B 4J6, Canada. Email: pub@gov.nl.ca.

NOTE: Map 2010-10 is one of twenty-five maps on the geology of the Grenville Province in eastern Labrador and adjacent eastern Makkovik Province produced by the Geological Survey, Mines Branch, Department of Natural Resources, Government of Newfoundland and Labrador. Mines Branch website: http://www.nr.gov.nl.ca/nr/mines/index.html.

NOTE: The purchaser agrees not to provide a digital reproduction or copy of this product to a third party. Derivative products should acknowledge the source of the data.

DISCLAIMER: The Geological Survey, a division of the Department of Natural Resources (the "authors and publishers"), retain the sole right to the original data and information found in any product produced. The authors and publishers assume no legal liability or responsibility for any alterations, changes or misrepresentations made by third parties with respect to these products or the original data. Furthermore, the Geological Survey assumes no liability with respect to digital reproductions or copies of original products or for derivative products made by third parties. Please consult with the Geological Survey in order to ensure originality and correctness of data and/or products.

Ashwal, L.D., Wooden, J.L. and Emslie, R.F. 1986: Sr, Nd, and Pb isotopes in Proterozoic intrusives astride the Grenville Front in Labrador: implications for crustal contamination and basement mapping. Geochimica et Cosmochimica Acta, Volume 50, pages 2571-2585.

1984: The Sm-Nd age of Labrador rock samples. A report to Energy Mines and Resources concerning contract serial no. OS83-00200. Unpublished Report to the Newfoundland Department of Mines and Energy, 15 pages. 2000: U-Pb constraints for the plutonic and tectonometamorphic evolution of Lake Melville terrane, Labrador and implications for basement reworking in the northeastern Grenville Province. Precambrian Research, Volume 99, pages 65-90.

1962: Geology, Battle Harbour - Cartwright, coast of Labrador, Newfoundland. Geological Survey of Canada, Map 22-1962.

Emslie, R.F. and Hunt, P.A.

1976: Mealy Mountains Complex, Grenville Province, southern Labrador. In Report of Activities, Part A. Geological Survey of Canada, Paper 76-1A, pages 165-170.

1990: Ages and petrogenetic significance of igneous mangerite-charnockite suites associated with massif anorthosites, Grenville Province. Journal of Geology, Volume 98, pages 213-231. Emslie, R.F., Loveridge, W.D. and Stevens, R.D.

1984: The Mealy dykes, Labrador: petrology, age, and tectonic significance. Canadian Journal of Earth Sciences, Volume 21,

1983: Preliminary report on the geology north of upper Lake Melville, Labrador. In Current Research, Part A. Geological Survey of Canada, Paper 83-1A, pages 291-296.

1984: Precambrian geology of the Double Mer - Lake Melville region, Labrador. Geological Survey of Canada, Paper 84-18, 37

Gower, C.F., Kamo, S. and Krogh, T.E. 2008: Indentor tectonism in the eastern Grenville Province. Precambrian Research, Volume 167, pages 201-212.

1981: The geology of the Rigolet region. In Current Research. Newfoundland Department of Mines and Energy, Mineral Development Division, Report 81-1, pages 121-129. Gower, C.F., Noel, N., Gillespie, R.T., Finn, G. and Emslie, R.

1983: English River map region. Newfoundland Department of Mines and Energy, Mineral Development Division, Map 83-44. Park, J.K. and Emslie, R.F. 1983: Paleomagnetic history of the Mealy dykes of Labrador, Canada. Canadian Journal of Earth Sciences, Volume 20, pages

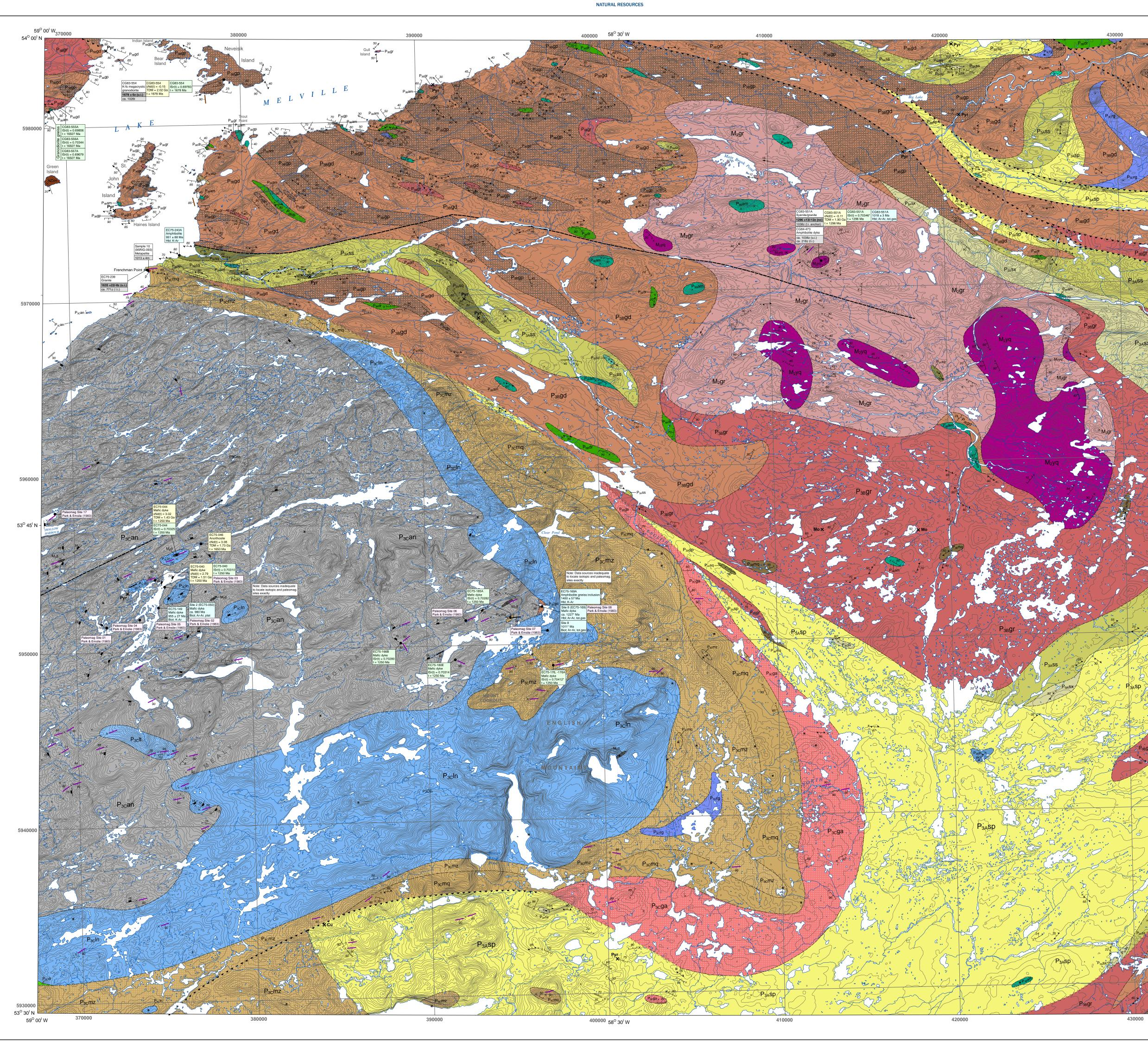
1989: 40Ar/39Ar dating of the Mealy dykes of Labrador: paleomagnetic implications. Canadian Journal of Earth Sciences,

1991: Rapid continental crust formation at 1.7 Ga from a reservoir with chondritic isotope signatures, eastern Labrador. Earth and

Planetary Science Letters, Volume 102, pages 110-133. Schärer, U., Krogh, T.E. and Gower, C.F.

1986: Age and evolution of the Grenville Province in eastern Labrador from U-Pb systematics in accessory minerals. Contributions to Mineralogy and Petrology, Volume 94, pages 438-451.

Wares, R. and Leriche, P.D. 1996: Geological and geochemical report on the Etagaulet River property, central Labrador, Newfoundland. Labrador International Mining Company and The Labrador Nickel Syndicate. Newfoundland and Labrador Geological Survey, Assessment File 013G/10/0052, 17 pages plus appendices.





Mealy Mountains & other visits Emslie (1976); additional data
Rigolet region Gower et al. (1981, 1983)
Rigolet region Gower et al. (1981, 1983)

Mooly Mountains Emslie (1976)

Battle Harbour - Cartwright Eade (1962)

Battle Harbour - Cartwright Eade (1962)

Battle Harbour - Cartwright Eade (1962)

Lake Melville Erdmer (1983, 1984)

Gower et al. (1981, 1983)

Gower et al. (1981, 1983); additional data

K/Ar Geochronology

Sample number

Mineral; Method

(* average of two

or more analyses)

Biot - biotite

Hbl - hornblende

GEOLOGICAL DATA SOURCES

Rigolet region
English River & other visits

MINERAL OCCURRENCE DATA SOURCES Indication 418178 5956062 GSNL (field notes; CG81-547) Indication 384611 5933918 Wares and Leriche (1996); GSNL (field notes CG09-022) Indication 400501 5931945 GSNL (field notes; GF81-154) Indication 372980 5953340 Emslie (1976), and pers. comm Indication 372677 5975238 GSNL (field notes; NN80-215) Indication 383751 5971220 GSNL (field notes; NN80-442 Indication 372386 5984337 GSNL (field notes; NN80-289) Indication 391004 5982035 GSNL (field notes; NN80-246) Indication 392533 5969788 GSNL (field notes; NN80-473) Indication 393337 5968680 GSNL (field notes; NN80-613) Indication 420633 5983741 GSNL (field notes; RG80-379) | Indication | 420980 | 5979705 GSNL (field notes; RG80-518) | Indication | 417739 | 5977635 GSNL (field notes; RG80-519)

3G/15/Pyr001

3G/15/Pyr002

3G/15/Pyr004

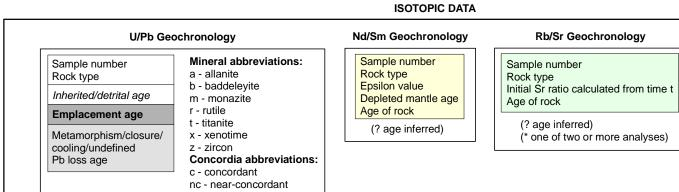
3G/15/Pyr005

3G/15/Pyr006 P

GSNL (Geological Survey of Newfoundland and Labrador)

3G/16/Pyr001

3G/16/Pvr002



. Noel (assistant geologist)

. Gower (project geologist)

Emslie (project geologist)

T. Gillespie (assistant geologist)

Finn (assistant geologist)

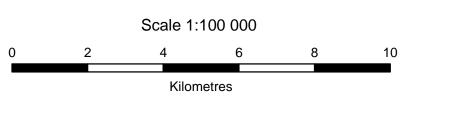
Reynolds (assistant geologist)

E. Eade (project geologist)

Mahaffy (assistant geologist)

unning (assistant geologist)

ISOTOPIC	c - concord: nc - near-cc l.i lower ir u.i upper	oncordant Musc - muscovite WR - whole rock
	Reference(s)	Samples
U-Pb	Corrigan et al. (2000)	Sample 10 (95RIG 093)
U-Pb	Emslie and Hunt (1990)	EC75-239
U-Pb	Schärer et al. (1986)	CG83-551A; CG83-554; CG84-473
Nd-Sm	Ashwal et al. (1986)	EC75-040; EC75-044; EC75-046
Nd-Sm	Creaser (unpublished)	CG83-551A
Nd-Sm	Schärer (1991)	CG83-554
Rb-Sr	Brooks (1984)	CG83-551A; CG83-551B; CG83-551C; CG83-551D; CG83-551E; CG83-551F; CG83-555A; CG83-555B; CG83-555C; CG83-556A; CG83-556B; CG83-557A; CG83-557B; CG83-557C
Rb-Sr	Emslie et al. (1984)	EC75-040; EC75-044; EC75-166B; EC75-176; EC75-176A; EC75-180E; EC75-185A
Rb-Sr	Schärer (1991)	CG83-554
K-Ar	Emslie et al. (1984)	EC75-149; EC75-169A; EC75-243A
Ar-Ar	Dallmeyer (unpublished)	CG83-551A
Ar-Ar	Reynolds (1989)	Site 2 (EC75-050); Site 8 (EC75-169)



MINERAL OCCURRENCE

ABBREVIATIONS

Amazonite

Au	Gold	ř	
Bt	Biotite	Normal fault	
Cly	Clay		
Cr	Chromium	Strike-slip fault	0.0.0.0.0.0.
Cu	Copper		
Fe	Iron	Thrust fault	
Fel	Feldspar		
FI.	Fluorite	Normal fault reactivating thrust	
Gnt	Garnet	Normal laak roadavaang anadt	
Ilm	Ilmenite	Fold axial plane (1st, 2nd, 3rd generation)*	
Lst	Limestone	Told axial plane (15t, 21td, 5td generation)	L+ L++ L+++
Mgt	Magnetite	S fold axis (1st gangration)	
Mo		S-fold axis (1st generation)	₹+->
	Molybdenite	7 feld avia (dat managetian)	
Ms	Muscovite	Z-fold axis (1st generation)	Z+→
Neph	Nepheline	D 1 (m):	
Ni	Nickel	Dyke (affinity unspecified)	_
Pb	Lead		
Pd	Paladium	Fault (sense of movement unknown, dextral, sinistral, normal)	H
Po	Pyrrhotite		
Pt	Platinum	Joint	
Pyr	Pyrite		
Saph	Sapphire	Linear fabric (1st, 2nd, 3rd generation)*	→ → → →
Si	Silica		
Stn	Dimension stone	Fold axis (1st, 2nd, 3rd generation)*	
Th	Thorium		
Tourm	Tourmaline	Slickenside	
Tpz	Topaz		
บ่	Uranium	Geological data station	×
V	Vanadium		^
Żn	Zinc	Geological data station (no fabric measured)	*
Zr	Zirconium	Goological data station (no labile modellou)	本
(?)	Occurrence reported	Bedding (tops known, unknown)	
(:)	but validity suspect	Bodding (tops known, driknown)	
	but validity suspect	Enclave	
		L110lave	- Ŷ-
DTE:		Foliation (1st 2nd 3rd generation)*	
Il mineral occurrence and structural		Foliation (1st, 2nd, 3rd generation)*	
mbols do not appear on each map.		Chairmanity (1st 2nd consention)*	
		Gneissosity (1st, 2nd generation)*	▼
rtical struc	ctures use 90° dip value.	Language de contra a de contra de co	
riioai oti ac	orange and to alp value.	Igneous layering (tops known, unknown)	
Seneration	of structure only applicable	16%	
observation site.		Vein	
Cool valle	one.		
		Shear zone (sense of movement unknown, dextral,	
PALEOMAGNETIC DATA		sinistral, reverse)	
Paleon	nagnetic site number	Mineral occurrence	×
Reference source			
IXCICICI		Geochronology location	

Geological contact

MAP 2010-10 OPEN FILE 013G/0055 GEOLOGY OF THE ENGLISH RIVER AREA (NTS SHEETS 13G/09, 10, 15 & 16) SOUTHEASTERN LABRADOR

LEGEND

LATE PALEOPROTEROZOIC (P₃ 1800 – 1600 Ma) LATE LABRADORIAN GRANITOID INTRUSIONS (P_{3C} 1660 – 1600 Ma) e.g., Paradise Arm intrusion and Hawke Bay intrusive suite P_{3C}dr P_{3C}ga P_{3C}gd P_{3C}gD P_{3C}gr P_{3C}mn P_{3C}mq P_{3C}mz P_{3C}y

> P_{3C}dr Diorite, quartz diorite and tonalite; locally grading into leucogabbronorite P_{3C}ga Alkali-feldspar granite, granite and quartz syenite forming discrete plutons

P_{3C}gp Megacrystic/porphyritic granite to granodiorite

P_{3C}mq Quartz monzonite, including rare quartz syenite

P_{3C}mz Monzonite, including minor syenite

P_{3C}d Unnamed mafic dykes

LATE LABRADORIAN ANORTHOSITIC AND MAFIC INTRUSIONS (P_{3C} 1660 – 1600 Ma) e.g., White Bear Arm complex and Sand Hill Big Pond intrusion

P_{3C}rg Massive to strongly foliated gabbro and norite, commonly layered; subophitic and locally

M_{3D}gp Massive to weakly foliated megacrystic/porphyritic granite to quartz monzonite M_{3D}gr Massive to weakly foliated granite to alkali-feldspar granite

M_{3D}In Massive to weakly foliated leucogabbro to leuconorite M_{3D}mn Massive to weakly foliated monzogabbro and monzonorite

M_{3D}mq Massive to weakly foliated quartz monzonite; mantled feldspar textures M_{3D}mz Massive to weakly foliated monzonite to monzodiorite

M_{3D}yq Massive to weakly foliated syenite, quartz syenite and alkali-feldspar quartz syenite

M_{3D}d Unnamed mafic dykes

LATE MESOPROTEROZOIC (M₃ 1200 – 900 Ma)

LATE POST-GRENVILLIAN INTRUSIONS (M_{3D} ca. 975 – 955 Ma)

M_{3D}gp M_{3D}gr M_{3D}ln M_{3D}mn M_{3D}mq M_{3D}mz M_{3D}yq M_{3D}d /

Dd Sandwich Bay and Battle Harbour dykes

NEOPROTEROZOIC - EARLY CAMBRIAN

NCLc Lighthouse Cove Formation

Bradore Formation (subdivided into L'Anse-au-Clair, Crow Head and Blanc-Sablon members)

EARLY CAMBRIAN

CFo Forteau Formation

NCBa Bateau Formation

NEOPROTEROZOIC

NGi Gilbert arkose

Nc Clastic dykes

Nq Quartz veins

Nd Long Range dykes

e.g., Chateau Pond granite

NDm NGi NSb

NDm Double Mer Formation

NSb Sandwich Bay conglomerate

EARLY POST-GRENVILLIAN INTRUSIONS (M_{3C} ca. 985 – 975 Ma) e.g., Beaver Brook and Picton Pond plutons M_{3C}gr M_{3C}ln M_{3C}mn M_{3C}mq M_{3C}rg M_{3C}yq M_{3C}d ≥

58⁰ 00¹ W

M_{3C}gr Weakly to moderately foliated granite to alkali-feldspar granite

M_{3C}In Weakly to moderately foliated leucogabbro to leuconorite

M_{3C}mn Weakly to moderately foliated monzogabbro to monzonorite

M_{3C}mq Weakly to moderately foliated monzonite to quartz monzonite M_{3C}rg Weakly to moderately foliated gabbro, norite and troctolite

M_{3C}yq Weakly to moderately foliated syenite, quartz syenite and alkali-feldspar syenite

M_{3C}d L'Anse-au-Diable, York Point, Gilbert Bay mafic dykes SYN-GRENVILLIAN INTRUSIONS (M_{3B} ca. 1085 – 985 Ma)

M_{3B}gd M_{3B}gp M_{3B}gr M_{3B}yn M_{3B}d ✓ M_{3B}gd Moderately to strongly foliated granodiorite to quartz diorite

M_{3B}gp Moderately to strongly foliated megacrystic/porphyritic granodiorite to quartz diorite

M_{3B}gr Moderately to strongly foliated granite to alkali-feldspar granite M_{3B}yn Moderately to strongly foliated aegerine- or nepheline-bearing syenite

M_{3B}d Unnamed mafic dykes (Makkovik Province and adjacent Grenville Province)

PRE-GRENVILLIAN INTRUSIONS (M_{3A} ca. 1200 – 1085 Ma)

e.g., Gilbert Bay pluton M_{3A}gr M_{3A}mn

M_{3A}gr Weakly to strongly foliated granite

M_{3A}mn Weakly to strongly foliated monzonite to monzonorite MIDDLE MESOPROTEROZOIC (M₂ 1350 – 1200 Ma) e.g., Upper North River intrusion

M₂gr M₂rg M₂yq M₂d

M₂gr Weakly to strongly foliated granite and alkali-feldspar granite

M₂rg Weakly to strongly foliated gabbronorite (in database only - Lourdes-de-Blanc-Sablon intrusion,

M₂yq Weakly to strongly foliated syenite, quartz syenite and alkali-feldspar syenite

M₂d Mealy dykes

EARLY MESOPROTEROZOIC (M₁ 1600 – 1350 Ma) e.g., Upper Paradise River, Kyfanan Lake and 13B/12 intrusions, and Michael Gabbro

M₁an Massive or weakly foliated anorthosite to leucogabbronorite, indistinctly layered in places

M₁am Weakly to markedly foliated amphibolite, plus leucocratic and melanocratic variants; granulite facies equivalents

M₁dr Massive, weakly or strongly foliated diorite to amphibolite, may be metamorphic derivative of monzodiorite or leucogabbronorite

M₁gp Moderately to strongly foliated megacrystic/porphyritic granitoid rocks

M₁gr Massive, weakly or strongly foliated granite to quartz monzonite

M₁In Massive, weakly or strongly foliated leucogabbronorite and anorthositic gabbro, locally grading into gabbronorite, locally coronitic

M₁mn Moderately to strongly foliated monzonorite

M₁mq Moderately to strongly foliated monzonite to quartz monzonite

M₁mz Moderately to strongly foliated monzonite to monzodiorite M₁rg Massive to strongly foliated gabbro, norite and troctolite, commonly layered; subophitic

and locally coronitic; includes recrystallized derivatives retaining igneous textures M₁um Massive, weakly or strongly foliated ultramafic rocks, commonly layered and locally showing

cumulate textures M₁yq Moderately to strongly foliated syenite and quartz syenite

M₁d Mafic dykes; includes Michael Gabbro

LATE PALEOPROTEROZOIC AND EARLY MESOPROTEROZOIC (PM 1800 – 1350 Ma) (Ages generally unknown, but ca. 1650 Ma and 1500 – 1470 Ma rocks identified) RECRYSTALLIZED IGNEOUS ROCKS

PMdr Medium-grained, equigranular, recrystallized weakly to strongly foliated diorite, quartz diorite

and to leucoamphibolite PMgd Weakly to strongly foliated granite to granodiorite

PMgp Megacrystic/porphyritic recrystallized granite to quartz monzonite PMgr Medium- to coarse-grained, recrystallized weakly to strongly foliated granite and alkali-feldspar

PMIn Medium- to coarse-grained, recrystallized leuconorite, leucogabbro

PMmd Medium- to coarse-grained, recrystallized, weakly to strongly foliated, monzodiorite to monzonite

PMmq Medium- to coarse-grained, recrystallized, weakly to strongly foliated quartz monzonite

PMrg Medium- to coarse-grained, gabbro, norite and troctolite

PMtn Medium- to coarse-grained, recrystallized, weakly to strongly foliated tonalite to granodiorite

PMyq Medium- to coarse-grained, recrystallized, weakly to strongly foliated syenite, alkali-feldspar syenite and quartz syenite

PMam Amphibolite; generally thought to be derived from mafic dykes

SUPRACRUSTAL ROCKS PROVISIONALLY ASSIGNED AS PITTS HARBOUR GROUP PMsc PMsp PMsq PMss PMsx PMvf PMvn

Sedimentary protolith

PMsc Calc-silicate rocks, compositionally layered, medium grained

PMsp Pelitic schist and gneiss

PMsq Quartzite, meta-arkose, thin to thick bedded

PMss Quartz-feldspar psammitic schist and gneiss; medium grained

PMsx Coarse-grained to pegmatitic-granitic material (diatexite), characteristically associated with psammitic gneiss and quartzite

PMvf Fine- to medium-grained, banded quartzofeldspathic rocks; locally having lensoid shapes, possibly indicating felsic volcaniclastic protolith

PMvm Fine- to medium-grained, banded amphibolite containing quartz-feldspar layers and calc-silicate pods; interpreted as mafic volcanic rocks

AGE GENERALLY POORLY CONSTRAINED β δ

β Brittle deformation; cataclastic rocks, pseudotacholite δ Ductile deformation; mylonite, straight gneiss

AGE GENERALLY POORLY CONSTRAINED

f Aplite, microgranite (felsite) k Carbonate vein

p Pegmatite q Quartz vein

P_{3C}gd Granite to granodiorite forming discrete unmigmatized plutons P_{3C}gr Granite and minor alkali-feldspar granite

P_{3C}mn Monzonorite and monzogabbro

P_{3C}yq Syenite to quartz syenite forming discrete plutons

3cag P_{3c}am P_{3c}an P_{3c}rg P_{3c}ln P_{3c}lt P_{3c}um P_{3C}ag Weakly to markedly foliated mafic granulite, plus leucocratic and melanocratic variants

P_{3C}am Weakly to markedly foliated amphibolite, plus leucocratic and melanocratic variants P_{3C}an Massive to strongly foliated anorthosite and leucogabbronorite

P_{3C}In Primary textured to recrystallized leucogabbronorite and leucogabbro; coronitic locally P_{3C}lt Primary textured to recrystallized leucotroctolite

P_{3C}um Massive, weakly or strongly foliated ultramafic rocks, commonly layered and locally showing cumulate textures EARLY LABRADORIAN MAFIC AND ASSOCIATED ROCKS (P3B 1710 – 1660 Ma)

e.g., Alexis River anorthosite (assigned here although age is uncertain) P_{3B}ag Weakly foliated to gneissic amphibolite and mafic granulite, plus leucocratic and

melanocratic variants P_{3B}an Weakly foliated to gneissic anorthosite and leucogabbronorite

P_{3B}In Weakly foliated to gneissic leucogabbronorite and leucogabbro; coronitic locally

P_{3B}mn Weakly foliated to gneissic monzonorite and monzogabbro P_{3B}rg Weakly foliated to gneissic gabbro and norite

P_{3B}um Massive, weakly or strongly foliated ultramafic rocks, commonly layered and locally EARLY LABRADORIAN GRANITOID AND ASSOCIATED ROCKS (ca. 1678 and 1671 Ma)

e.g., Neveisik Island and Red Island events

P_{3B}dr P_{3B}gd P_{3B}gp P_{3B}gr P_{3B}mq P_{3B}mz P_{3B}ya P_{3B}am P_{3B}dr Foliated to gneissic diorite to quartz diorite, and compositionally equivalent well-banded gneiss; in part derived from leucogabbronorite

P_{3B}gd Foliated to gneissic granodiorite and compositionally equivalent well-banded gneiss P_{3B}gp Foliated to gneissic megacrystic/porphyritic granitoid rocks, augen gneiss

P_{3B}gr Foliated to gneissic granite and alkali-feldspar granite, and compositionally equivalent well-P_{3B}mq Foliated to gneissic quartz monzonite, grading into diorite or syenite, and compositionally equivalent well-banded gneiss

P_{3B}mz Foliated to gneissic monzonite and monzodiorite, and compositionally equivalent well-banded

P_{3B}ya Foliated to gneissic syenite, alkali-feldspar syenite and alkali-feldspar granite, and compositionally equivalent well-banded gneiss

P_{3B}am Amphibolite skialiths, lenses and layers (mainly remnants of former dykes) PRE-LABRADORIAN GRANITOID ROCKS (P_{3A} 1800 – 1710 Ma)

P_{3A}ag P_{3A}dr P_{3A}gd P_{3A}gp P_{3A}gr P_{3A}ln P_{3A}am P_{3A}ag Mafic granulite skialiths, lenses and layers

P_{3A}dr Foliated to gneissic diorite to quartz diorite, and compositionally equivalent well-banded gneiss

P_{3A}gd Foliated to gneissic granodiorite and compositionally equivalent well-banded gneiss P_{3A}gp Foliated to gneissic megacrystic/porphyritic granitoid rocks, augen gneiss

P_{3A}gr Foliated to gneissic granite and alkali-feldspar granite, and compositionally equivalent well-

P_{3A}In Foliated to gneissic leucogabbronorite, and compositionally equivalent well-banded gneiss

P_{3A}am Amphibolite skialiths, lenses and layers (mainly remnants of former dykes) PRE-LABRADORIAN SUPRACRUSTAL ROCKS (P_{3A} 1800 – 1710 Ma)

(Age uncertain; certainly pre-1670 Ma, probably 1800 – 1770 Ma)

P_{3A}SC P_{3A}SP P_{3A}SQ P_{3A}SS P_{3A}SX P_{3A}Vf P_{3A}Vm

Sedimentary protolith

P_{3A}sc Calc-silicate rocks, compositionally layered, medium grained P_{3A}sp Fine- to medium-grained pelitic schist and gneiss

P_{3A}sq Quartzite, meta-arkose, thin to thick bedded

P_{3A}ss Quartz-feldspar psammitic schist and gneiss; medium grained and commonly rusty-weathering P_{3A}sx Metasedimentary diatexite; coarse grained to pegmatitic and characteristically white-weathering

Volcanic protolith

P_{3A}vf Fine- to medium-grained, banded quartzofeldspathic rocks; locally have lensoid shapes, possibly indicating felsic volcanoclastic protolith

P_{3A}vm Fine- to medium-grained, banded amphibolite containing quartz-feldspar layers and calc-silicate pods; interpreted as mafic volcanic rocks MID PALEOPROTEROZOIC (P₂ 2100 – 1800 Ma)

LATE MID PALEOPROTEROZOIC (P_{2C} 1900 – 1800 Ma) Granitoid and related intrusive rocks

P_{2C}ga Alkali-feldspar granite, granite and quartz syenite

P_{2C}dr P_{2C}ga: P_{2C}gd P_{2C}gp P_{2C}gr P_{2C}mq P_{2C}mz P_{2C}ya P_{2C}yq P_{2C}dr Foliated to gneissic diorite to quartz diorite, and compositionally equivalent well-banded gneiss

P_{2C}gd Foliated to gneissic granodiorite and compositionally equivalent well-banded gneiss P_{2C}gp Foliated to gneissic megacrystic/porphyritic granitoid rocks, augen gneiss

P₂Cgr Foliated to gneissic granite and alkali-feldspar granite, and compositionally equivalent well-banded

P_{2C}mq Foliated to gneissic quartz monzonite, grading into diorite or syenite, and compositionally equivalent well-banded gneiss

P_{2C}mz Foliated to gneissic monzonite to monzodiorite, and compositionally equivalent well-banded gneiss P_{2C}ya Foliated to gneissic syenite to alkali-feldspar syenite, and compositionally equivalent well-banded

P_{2C}yq Syenite to quartz syenite Mafic and associated intrusive rocks

cam P_{2C}rg P_{2C}d P_{2C}am Amphibolite skialiths, lenses and layers (mainly remnants of former dykes)

P_{2C}rg Massive to strongly foliated gabbro and norite, commonly layered; subophitic and locally

P_{2C}d Unnamed mafic dykes

Sedimentary protolith

P_{2C}sc P_{2C}so P_{2C}sp P_{2C}sq P_{2C}ss

P_{2C}sc Calc-silicate rocks, compositionally layered, medium grained P_{2C}so Conglomerate and agglomerate, partially of volcanic origin

P_{2C}sp Fine- to medium-grained pelitic schist and gneiss P_{2C}sq Quartzite, meta-arkose, thin to thick bedded

P_{2C}vp Felsic volcanic porphyry interpreted to be hypabyssal

P_{2C}vi Intermediate volcanic rocks

Volcanic protolith

P_{2C}vb P_{2C}vf P_{2C}vi P_{2C}vm P_{2C}vp P_{2C}vb Volcanic breccia, angular clasts, grading into agglomerate

P_{2C}ss Quartz-feldspar psammitic schist and gneiss; medium grained and commonly rusty-weathering

P_{2C}vf Fine- to medium-grained, banded quartzofeldspathic rocks; locally have lensoid shapes, possibly indicating felsic volcanoclastic protolith

P_{2C}vm Fine- to medium-grained, banded amphibolite containing quartz-feldspar layers and calc-silicate pods; interpreted as mafic volcanic rocks

1. Legend is common to all maps (Map 2010-01 to Map 2010-25), but all units do not appear on every map. 2. Uncoloured units do not appear as polygons on maps, but are in unit-designator strings in database. 3. Some mafic dykes also shown as polygons (especially where orientation is unknown).