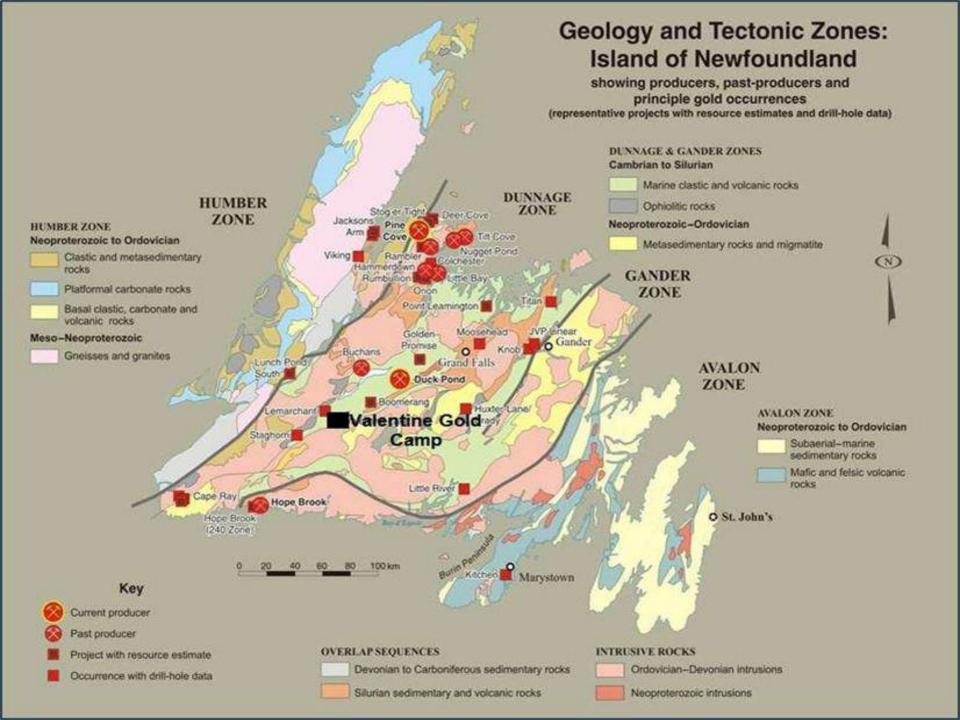
2015 Mineral Resources Review Productive Prospecting: Property Selection, Exploration and Marketing November 4, 2015

Valentine Lake Prospect

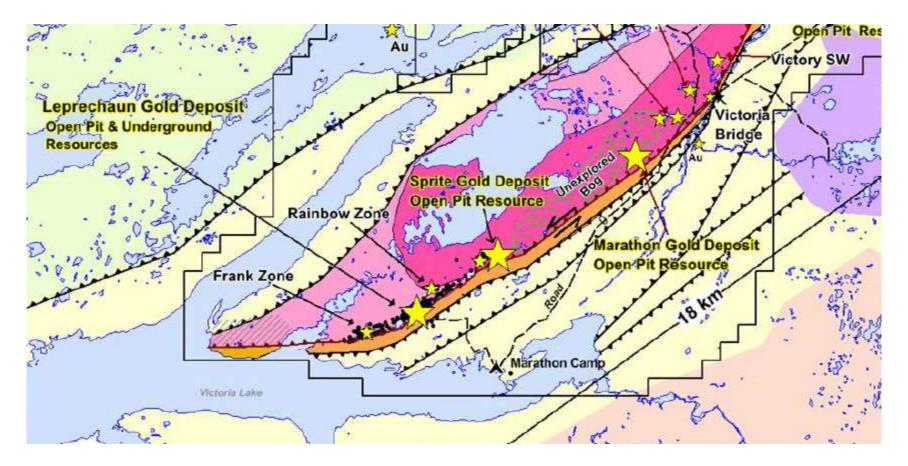
Valentine Lake Camp

- Victoria Lake Area southwest of Buchans
- Structurally controlled intrusion hosted mineralization
- 1983 Reconnaissance soil survey (400m X 25m)
- Gold discovered in 1986 while investigating soil anomalies
- Multiple Deposits with > 1 million oz Au combined (Marathon Gold)



Valentine Lake – Geology and Mineral Deposits

Regional Structure and Plumbing System Important



Marathon Gold Corp.

Valentine Lake Gold Leprechaun Pond Zone

2006

Discovery Outcrop

© SPOT IMAGE © 2015 Google

400m

© 2015 Cnes/Spot Image

Google earth

0

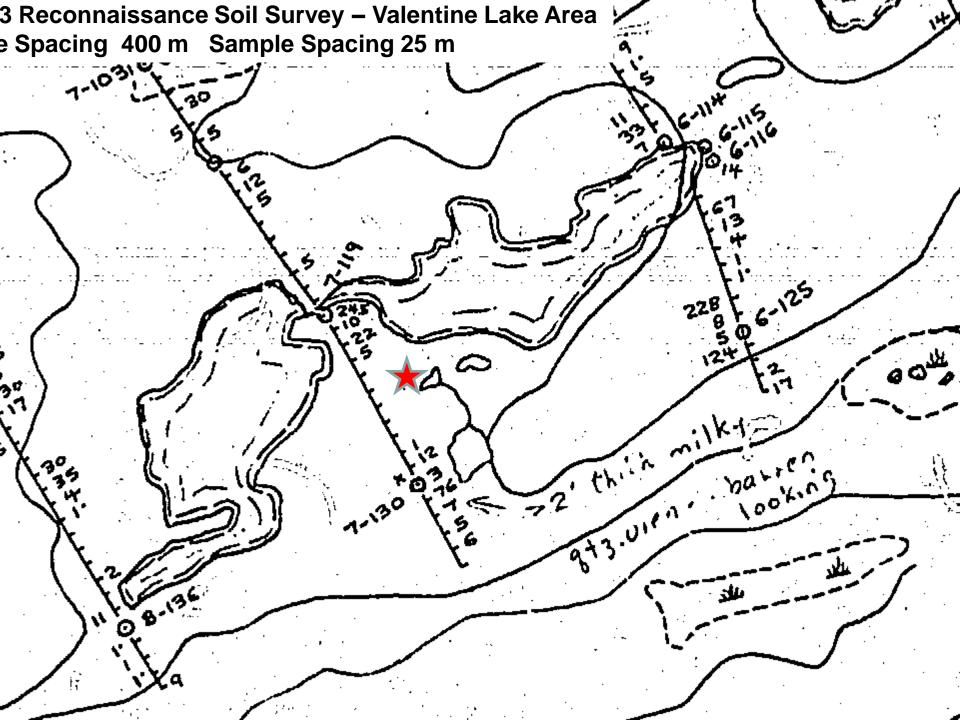
48°21'22.95" N 57°10'54.47" W elev 1258 ft eye alt 9511 ft 🔘

di finita

AL.

Soil Sampling Works!!

- Most mineral properties covered >90% with overburden
- Prospecting alone not good enough to evaluate a property
- Compromise on line spacing but not sample spacing
- Focus your sampling.....history, air photo lineaments, etc.
- Investigate your anomalies ALL OF THEM!



Discovery Outcrop Leprechaun Pond Zone

1986 – Tim Froude and Gerald Harris at Discovery Site



Other Soil Sampling Successes

- South Golden Promise Central Newfoundland
- Reconnaissance soil survey (250 m X 25 m)
- Single station anomaly of 120 ppb Au
- (DDH 19.5 g/t Au/1.15 meters)
- Additional work including follow up soils resulted in the "8 gram trench" which contained as yet unsourced coarse visible gold

South Golden Promise

Charles Line

Visible Gold from "8 Gram Trench" - South Golden Promise

Source.....Unknown!




Most Discoveries are a Team Effort



Acknowledgements

- David Barbour
- Geoff Thurlow
- Gerald Harris
- Calvin Keats
- Phil Walford
- Sherry Dunsworth
- William Kennedy
- Mineral Resources Review 2015 Committee

Honey.....I'm Home!!!!



Wishing you all the very best of Luck!

Thank You!

tfroude@sokomaniron.com